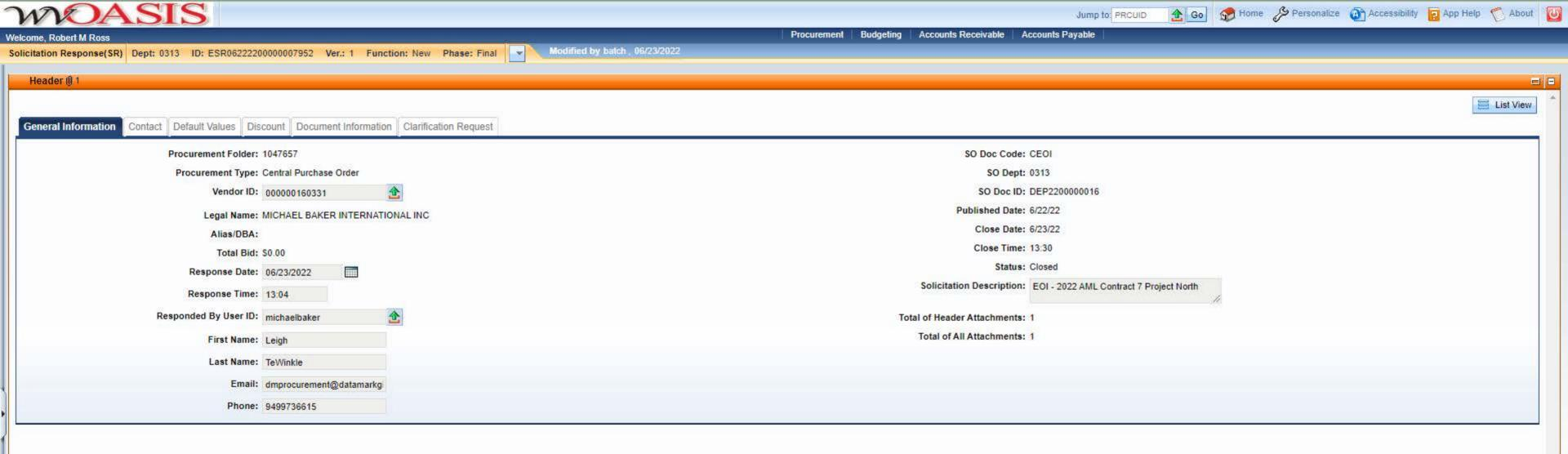



2019 Washington Street, East Charleston, WV 25305 Telephone: 304-558-2306 General Fax: 304-558-6026

Bid Fax: 304-558-3970

The following documentation is an electronically-submitted vendor response to an advertised solicitation from the *West Virginia Purchasing Bulletin* within the Vendor Self-Service portal at *wvOASIS.gov*. As part of the State of West Virginia's procurement process, and to maintain the transparency of the bid-opening process, this documentation submitted online is publicly posted by the West Virginia Purchasing Division at *WVPurchasing.gov* with any other vendor responses to this solicitation submitted to the Purchasing Division in hard copy format.





State of West Virginia **Solicitation Response**

Proc Folder: 1047657

Solicitation Description: EOI - 2022 AML Contract 7 Project North

Proc Type: Central Purchase Order

Solicitation Closes Solicitation Response Version 2022-06-23 13:30 SR 0313 ESR06222200000007952 1

VENDOR

000000160331

MICHAEL BAKER INTERNATIONAL INC

Solicitation Number: CEOI 0313 DEP2200000016

Total Bid: 0 **Response Date:** Response Time: 2022-06-23 13:04:56

Comments:

FOR INFORMATION CONTACT THE BUYER

Joseph E Hager III (304) 558-2306 joseph.e.hageriii@wv.gov

Vendor

FEIN# DATE Signature X

All offers subject to all terms and conditions contained in this solicitation

FORM ID: WV-PRC-SR-001 2020/05 Date Printed: Jun 23, 2022 Page: 1

| Line | Comm Ln Desc | Qty | Unit Issue | Unit Price | Ln Total Or Contract Amount |
|------|---|-----|------------|------------|-----------------------------|
| 1 | Professional Svcs - Weston (Curtis) Landslide | е | | | 0.00 |
| | | | | | |

| Comm Code | Manufacturer | Specification | Model # | |
|-----------|--------------|---------------|---------|--|
| 81100000 | | | | |

Commodity Line Comments: Michael Baker EOI Response

Extended Description:

Professional Svcs - Weston (Curtis) Landslide

| Line | Comm Ln Desc | Qty | Unit Issue | Unit Price | Ln Total Or Contract Amount |
|------|---|-----|------------|------------|-----------------------------|
| 2 | Professional Svcs - Upland Run (Harrison) | | | | 0.00 |
| | AMD and Drainage | | | | |

| Comm Code | Manufacturer | Specification | Model # | |
|-----------|--------------|---------------|---------|--|
| 81100000 | | | | |
| | | | | |

Commodity Line Comments: Michael Baker EOI Response

Extended Description:

Professional Svcs - Upland Run (Harrison) AMD and Drainage

Date Printed: Jun 23, 2022 Page: 2 FORM ID: WV-PRC-SR-001 2020/05



EXPRESSION OF INTEREST (EOI)
FOR PROFESSIONAL ENGINEERING DESIGN SERVICES

EOI – 2022 AML CONTRACT 7 PROJECT NORTH CEOI 0313 DEP2200000016

STATE OF WEST VIRGINIA
DEPARTMENT OF ENVIRONMENTAL PROTECTION
ABANDONED MINE LANDS AND RECLAMATION



JUNE 23, 2022



June 23, 2022

Department of Administration
Purchasing Division
State of West Virginia Department of Administration
2019 Washington Street, East
Charleston, West Virginia 25305-0103

Re: Expression of Interest (EOI)

Professional Engineering Design Services and Construction Monitoring Services EOI – 2022 AML Contract 7 Project North (CEOI 0313 DEP2200000016)

Dear Mr. Josh Hager:

Michael Baker International (Michael Baker) is pleased to present our response to your EOI related to the professional engineering design services for the above referenced project. Michael Baker is honored to have built a 30-year relationship with the West Virginia Department of Environmental Protection (WVDEP), helping to solve complex mining and environmental challenges. Since 1983, we have worked together on more than 40 projects, and *have successfully received local and national recognition for our efforts.* At Michael Baker, we do not take the past for granted, but rather look forward to opportunities to enhance the services we offer to the WVDEP. To meet your design requirements and respond to the EOI, Michael Baker has assembled a team of experienced personnel who have performed on previous similar assignments for WVDEP. Our proposed team members have also provided similar services for numerous mine reclamation and related projects over the years for a variety of clients as reflected in the enclosed documentation.

Michael Baker's staff is experienced with all aspects of mine reclamation projects. We have provided similar services to the WVDEP, as well as the Pennsylvania DEP, the Ohio DNR, the U.S. Office of Surface Mining, and other local, state, and federal agencies. We feel that our combination of regional experience, familiarity with the site, proximity, and reclamation specific knowledge and expertise is unique to Michael Baker, and we are confident we can provide efficient, timely, personal, cost effective, and quality solutions for the WVDEP on this assignment.

We look forward to a favorable review of our qualifications and the opportunity to personally present our proposed project approach. Should you have any questions or require additional information, please feel free to contact me at (724) 495-4225 or wneider@mbakerintl.com.

Very respectfully,

Michael Baker International

William D. Neider, P.E. AML Program Manager

Will D. Wil



Department of Administration Purchasing Division 2019 Washington Street East Post Office Box 50130 Charleston, WV 25305-0130

State of West Virginia **Centralized Expression of Interest** Architect/Engr

Proc Folder: 1047657 **Reason for Modification:**

Doc Description: EOI - 2022 AML Contract 7 Project North

Proc Type: Central Purchase Order

Solicitation Closes Version Date Issued Solicitation No 2022-06-23 13:30 CEOI 0313 DEP2200000016 2022-06-01

BID RECEIVING LOCATION

BID CLERK

DEPARTMENT OF ADMINISTRATION

PURCHASING DIVISION 2019 WASHINGTON ST E

CHARLESTON WV 25305

US

VENDOR

Vendor Customer Code: 000000160331

Vendor Name: Michael Baker International, Inc.

Address: 100

Street: Airside Drive

City: Moon Township

Country: United States State: Pennsylvania Zip: 15108

Principal Contact: William D. Neider, P.E.

Vendor Contact Phone: (724) 495-4225 **Extension:**

FOR INFORMATION CONTACT THE BUYER

Joseph E Hager III (304) 558-2306

joseph.e.hageriii@wv.gov

Vendor Signature X

Will D. Mil FEIN# 25-1228638 **DATE 6/23/2022**

All offers subject to all terms and conditions contained in this solicitation

Date Printed: Jun 1, 2022 FORM ID: WV-PRC-CEOI-002 2020/05 Page: 1

ADDITIONAL INFORMATION

The Acquisitions and Contract Administration Section of the Purchasing Division is soliciting an Expression of Interest ("EOI" or "Bids") for the West Virginia Department of Environmental Protection, Division of Land Restoration, Office of Abandoned Mine Lands and Reclamation (WVDEP-DLR-AML), from qualified firms to provide architectural/engineering services per the attached specifications and terms and conditions.

| INVOICE TO | SHIP TO |
|--------------------------|--------------------------|
| ENVIRONMENTAL PROTECTION | ENVIRONMENTAL PROTECTION |
| OFFICE OF AML&R | OFFICE OF AML&R |
| 601 57TH ST SE | 601 57TH ST SE |
| CHARLESTON WV 25304 | CHARLESTON WV 25304 |
| US | US |
| | |

| Line | Comm Ln Desc | Qty | Unit Issue |
|------|---|-----|------------|
| 1 | Professional Svcs - Weston (Curtis) Landslide | | |

| Comm Code | Manufacturer | Specification | Model # | |
|-----------|--------------|---------------|---------|--|
| 81100000 | | | | |

Extended Description:

Professional Svcs - Weston (Curtis) Landslide

| INVOICE TO | SHIP TO |
|--------------------------|--------------------------|
| ENVIRONMENTAL PROTECTION | ENVIRONMENTAL PROTECTION |
| OFFICE OF AML&R | OFFICE OF AML&R |
| 601 57TH ST SE | 601 57TH ST SE |
| CHARLESTON WV 25304 | CHARLESTON WV 25304 |
| US | US |
| | |

| Line | Comm Ln Desc | Qty | Unit Issue |
|------|--|-----|------------|
| 2 | Professional Svcs - Upland Run (Harrison) AMD and Drainage | | |

| Comm Code | Manufacturer | Specification | Model # | |
|-----------|--------------|---------------|---------|--|
| 81100000 | | | | |

Extended Description:

Professional Svcs - Upland Run (Harrison) AMD and Drainage

SCHEDULE OF EVENTS

<u>Line</u> <u>Event</u> <u>Event Date</u>

| | Document Phase | Document Description | Page 3 |
|---------------|----------------|--|-----------|
| DEP2200000016 | Final | EOI - 2022 AML Contract 7 Project North | |

ADDITIONAL TERMS AND CONDITIONS

See attached document(s) for additional Terms and Conditions



Department of Administration Purchasing Division 2019 Washington Street East Post Office Box 50130 Charleston, WV 25305-0130

State of West Virginia **Centralized Expression of Interest** Architect/Engr

Proc Folder: 1047657

Doc Description: EOI - 2022 AML Contract 7 Project North

Reason for Modification:

Addendum #1 issued to publish agency responses to vendor

questions.

Proc Type: Central Purchase Order

Solicitation Closes Version Date Issued Solicitation No 2022-06-23 13:30 CEOI 0313 DEP2200000016 2 2022-06-22

BID RECEIVING LOCATION

BID CLERK

DEPARTMENT OF ADMINISTRATION

PURCHASING DIVISION 2019 WASHINGTON ST E

CHARLESTON WV 25305

US

VENDOR

Vendor Customer Code: 000000160331

Vendor Name: Michael Baker International, Inc.

Address: 100

Street: Airside Drive

City: Moon Township

Country: United States Zip: 15108 State: Pennsylvania

Principal Contact: William D. Neider, P.E.

Vendor Contact Phone: (724) 495-4225 Extension:

FOR INFORMATION CONTACT THE BUYER

Joseph E Hager III (304) 558-2306

joseph.e.hageriii@wv.gov

Vendor Signature X

will D. Mil FEIN# 25-1228638 **DATE 6/23/2022**

All offers subject to all terms and conditions contained in this solicitation

Date Printed: Jun 22, 2022 FORM ID: WV-PRC-CEOI-002 2020/05 Page: 1

ADDITIONAL INFORMATION

The Acquisitions and Contract Administration Section of the Purchasing Division is soliciting an Expression of Interest ("EOI" or "Bids") for the West Virginia Department of Environmental Protection, Division of Land Restoration, Office of Abandoned Mine Lands and Reclamation (WVDEP-DLR-AML), from qualified firms to provide architectural/engineering services per the attached specifications and terms and conditions.

| INVOICE TO | SHIP TO |
|--------------------------|--------------------------|
| ENVIRONMENTAL PROTECTION | ENVIRONMENTAL PROTECTION |
| OFFICE OF AML&R | OFFICE OF AML&R |
| 601 57TH ST SE | 601 57TH ST SE |
| CHARLESTON WV 25304 | CHARLESTON WV 25304 |
| US | US |
| | |

| Line | Comm Ln Desc | Qty | Unit Issue |
|------|---|-----|------------|
| 1 | Professional Svcs - Weston (Curtis) Landslide | | |

| Comm Code | Manufacturer | Specification | Model # | |
|-----------|--------------|---------------|---------|--|
| 81100000 | | | | |

Extended Description:

Professional Svcs - Weston (Curtis) Landslide

| INVOICE TO SHIP TO | |
|---|-------|
| ENVIRONMENTAL PROTECTION OFFICE OF AML&R 601 57TH ST SE CHARLESTON US CHARLES US ENVIRONM OFFICE OF 601 57TH ST CHARLES US | ST SE |

| Line | Comm Ln Desc | Qty | Unit Issue |
|------|--|-----|------------|
| 2 | Professional Svcs - Upland Run (Harrison) AMD and Drainage | | |

| Comm Code | Manufacturer | Specification | Model # | |
|-----------|--------------|---------------|---------|--|
| 81100000 | | | | |

Extended Description:

Professional Svcs - Upland Run (Harrison) AMD and Drainage

SCHEDULE OF EVENTS

<u>Line</u> <u>Event</u> <u>Event Date</u>

| | Document Phase | Document Description | Page 3 |
|---------------|----------------|--|-----------|
| DEP2200000016 | Final | EOI - 2022 AML Contract 7 Project North | |

ADDITIONAL TERMS AND CONDITIONS

See attached document(s) for additional Terms and Conditions

DESIGNATED CONTACT: Vendor appoints the individual identified in this Section as the Contract Administrator and the initial point of contact for matters relating to this Contract.

| (Name, Title) Will D. All Program Manager |
|---|
| (Printed Name and Title) William D. Neider, PE, Program Manager |
| (Address) 100 Airside Drive, Moon Township, PA 15108 |
| (Phone Number) / (Fax Number) <u>724-495-4225 / 412-375-3980</u> |
| (email address)wneider@mbakerintl.com |
| CERTIFICATION AND SIGNATURE: By signing below, or submitting documentation through wvOASIS, I certify that: I have reviewed this Solicitation/Contract in its entirety; that I understand the requirements, terms and conditions, and other information contained herein; that this bid, offer or proposal constitutes an offer to the State that cannot be unilaterally withdrawn; that the product or service proposed meets the mandatory requirements contained in the Solicitation/Contract for that product or service, unless otherwise stated herein; that I am submitting this bid, offer or proposal for review and consideration; that I am authorized by the vendor to execute and submit this bid, offer, or proposal, or any documents related thereto on vendor's behalf; that I am authorized to bind the vendor in a contractual relationship; and that to the best of my knowledge, the vendor has properly registered with any State agency that may require registration. By signing below, I further certify that I understand this Contract is subject to the provisions of West Virginia Code § 5A-3-62, which automatically voids certain contract |
| clauses that violate State law; and that pursuant to W. Va. Code 5A-3-63, the entity entering into this contract is prohibited from engaging in a boycott against Israel. |
| Michael Baker International, Inc. |
| (Company) will D. Will Program Manager |
| (Authorized Signature) (Representative Name, Title) William D. Neider, PE, Program Manager, 6/23/2022 |
| (Printed Name and Title of Authorized Representative) (Date) 724-495-4225 / 412-375-3980 |
| (Phone Number) (Fax Number) wneider@mbakerintl.com |

(Email Address)

ADDENDUM ACKNOWLEDGEMENT FORM SOLICITATION NO.: CEOI DEP22*16

Instructions: Please acknowledge receipt of all addenda issued with this solicitation by completing this addendum acknowledgment form. Check the box next to each addendum received and sign below. Failure to acknowledge addenda may result in bid disqualification.

Acknowledgment: I hereby acknowledge receipt of the following addenda and have made the necessary revisions to my proposal, plans and/or specification, etc.

| Addendum Numbers Received: (Check the box next to each addendum received) | ved) |
|--|--|
| Addendum No. 1 [] Addendum No. 2 [] Addendum No. 3 [] Addendum No. 4 [] Addendum No. 5 | [] Addendum No. 6 [] Addendum No. 7 [] Addendum No. 8 [] Addendum No. 9 [] Addendum No. 10 |
| I further understand that any verbal represent discussion held between Vendor's representa | at of addenda may be cause for rejection of this bid. ation made or assumed to be made during any oral tives and any state personnel is not binding. Only to the specifications by an official addendum is |
| Michael Baker International, Inc. | |
| Company Will D. Mil | |
| Authorized Signature | |
| 6/23/2022 | |
| Date | |

NOTE: This addendum acknowledgement should be submitted with the bid to expedite document processing.

| | | | OF ENVIRONMENTAL PROT LIFICATION QUESTIONNAIR | | Attachment "A" |
|--|------------------|--|--|----------------------------|--|
| PROJECT NAME D | | DATE (DAY, MONTH, YEA | R) | FEIN | |
| EOI – 2022 AML Contract 7 Project North CEOI 0313 DEP220000016 | | | June 23, 2022 | | 25-1228638 |
| 1. FIRM NAME Michael Baker International, Inc. | | 2. HOME OFFICE BUSINE 100 Airside Drive Moon Township, Per | | 3. FORMER FIR Michael E | RM NAME Baker Jr., Inc. |
| 4. HOME OFFICE TELEPHONE 412.269.6300 | 5. ESTABLISHE | 1940 6. TYPE OWNERSHIP Individual Corporation Partnership Joint-Venture | | | 6a. WV REGISTERED DBE (Disadvantaged Business Enterprise) YES NO |
| 7. PRIMARY AML DESIGN OFFICE: ADDRESS / | TELEPHONE / PE | ERSON IN CHARGE / NO. A | ML DESIGN PERSONNEL EACH OFFIC | E | |
| Michael Baker International / 100 A Michael Baker International / 400 V | Vashington S | | Charleston, WV 25301 / Russell | E. (Rusty) Ha | II, PE, PS / 12 |
| 8. NAMES OF PRINCIPAL OFFICERS OR MEMB | ERS OF FIRM | | 8a. NAME, TITLE, & TELEPHONE | NUMBER - OTH | ER PRINCIPALS |
| William D. Neider, PE, AML Progra | m Manager · | - 724.495.4225 | Russell E. (Rusty) Hall, | PE, PS, Vice | President – 304.769.0821 |
| 9. PERSONNEL BY DISCIPLINE (Bold Lettering | Indicates Minimu | ım Design Team Members) | | | |
| 195 ADMINISTRATIVE 13 ARCHITECTS 2 BIOLOGISTS 21 CADD OPERATORS/DESIGNERS 5 CHEMICAL ENGINEERS 507 CIVIL ENGINEERS 61 CONSTRUCTION INSPECTORS / Mgrs. 71 DESIGNERS 3 DRAFTSMEN | | MISTS ICAL ENGINEERS NMENTALISTS FORS GISTS ANS | 16 LANDSCAPE ARCHITECTS 79 MECHANICAL ENGINEERS 4 MINING ENGINEERS 1 PHOTOGRAMMETRISTS 25 PLANNERS: URBAN/REGIO 2 SANITARY ENGINEERS 2 SOILS ENGINEERS 7 SPECIFICATION WRITERS |) | 193 STRUCTURAL ENGINEERS 60 SURVEYORS 16 TRAFFIC ENGINEERS 77 ENGINEERING TECHNICIANS 126 PROJECT MANAGERS 37 GIS SPECIALISTS 35 OTHER 1.913 TOTAL PERSONNEL (Moon Township, PA and Charleston, WV Offices) |
| | | | EERS IN PRIMARY OFFICE: 22 cumentation that qualifies them to | | perform this type of work. |
| | | | | | |
| | | | | | |
| | | | | | |
| 10. HAS THIS JOINT-VENTURE WORKED | OGETHER BE | FORE? | _YES _NO N/A | | |

| A 44 | | | 4 | 11 A 11 |
|------|-----|-----|---|---------|
| Atta | chi | mar | 1 | |
| | 1.5 | | | |

| 11. OUTSIDE KEY CONSULTANTS / SUB-CONSULTANTS ANTICIPATED TO BE USED. Attach "AML Consultant Confidential Qualification | | | | |
|---|---|---------------------------|--|--|
| NAME AND ADDRESS: NGE Consulting 650 MacCorkle Avenue West St. Albans, WV 25177 | SPECIALTY: Drilling, Geotechnical Exploration, and Monitoring | WORKED WITH BEFOREXYesNo | | |
| NAME AND ADDRESS: Bio-Chem Testing, Inc. 5 Weatherridge Drive Hurricane, WV 25526 | SPECIALTY: Water Testing | WORKED WITH BEFORE Yes No | | |
| NAME AND ADDRESS: Sturm Environmental Services Brushy Fork Road Bridgeport, WV 26330 | SPECIALTY: Soil Testing | WORKED WITH BEFOREYesNo | | |
| NAME AND ADDRESS: | SPECIALTY: | WORKED WITH BEFOREYesNo | | |
| NAME AND ADDRESS: | SPECIALTY: | WORKED WITH BEFOREYesNo | | |
| NAME AND ADDRESS: | SPECIALTY: | WORKED WITH BEFORE Yes No | | |
| NAME AND ADDRESS: | SPECIALTY: | WORKED WITH BEFOREYesNo | | |
| NAME AND ADDRESS: | SPECIALTY: | WORKED WITH BEFOREYesNo | | |
| NAME AND ADDRESS: | SPECIALTY: | WORKED WITH BEFOREYesNo | | |

12. RELEVANT EXPERIENCE.

A. Is your firm's personnel experienced in Abandoned Mine Lands Remediation / Mine Reclamation Engineering?

YES Description and Number of Projects:

Michael Baker has been assisting state and federal agencies with abandoned mine land (AML) restoration and acid mine drainage (AMD) remediation since 1977. Michael Baker's experience began with Operation Scarlift and now includes well over 200 AML/AMD remediation projects ranging from strip pit and highwall regrading subsidence control, mine sealing, reclamation of mine refuse piles, drainage improvements, revegetation, stream relocation, restoration of streams and wetlands, natural streambed design, landslide correction, and replacement of water supplies affected by abandoned mine lands to abatement of AMD problems. These services are accomplished by providing a "one-stop-shop" of professionals including engineers, geologists, surveyors, and environmental scientists to address essentially any issue that may be encountered on an AML/AMD project. These professionals combine diverse experience in:

- Mining
- Geotechnical
- Geology
- Hydraulics & Hydrology
- Groundwater

- Water Treatment
- Water Line Design & Supply
- Grading
- Earthwork Balance
- Highwall Elimination
- Stormwater Management
- E&S Control
- Sustainable Design
- Hazardous Waste Remediation
- Material Handling Plans

- Surveying
- Mapping
- Field Reconnaissance
- Project Management
- Quality Control

Michael Baker has been assisting West Virginia Department of Environmental Protection with Abandoned Mine Lands Remediation/Mine Reclamation Engineering Design services ever since WVDEP initiated its AML Reclamation Program in 1983. In addition to WVDEP, we have also assisted PADEP with AML reclamation and AMD remediation designs. The "AML and related Project Experience Matrix" table provided at the end of this Consultant Qualification Questionnaire (CQQ) shows our experience on AML related projects for different state agencies, and for private clients.

NO

B. Is your firm experienced in soil analysis?

YES Description and Number of Projects:

Michael Baker has conducted in-house soil analysis for over 60 years. We take pride in our work that starts with a geologic literature review to identify and review available references that characterize the site soils and other factors influencing the development and condition of the soils. The task is followed by a geotechnical reconnaissance that includes a site view by a Michael Baker geologist or geotechnical engineer to characterize the site soil conditions. Lastly and as appropriate, a subsurface investigation is conducted to collect and identify site soils and assign appropriate engineering descriptions that, in turn, are utilized for soil analysis.

In designing AML reclamation projects, generally three types of soil analysis are needed. These analyses may include: a) geotechnical analysis/soil classification, b) soil analysis for revegetation potential (pH, Acid Base Accounting, Nutrients) and c) soil analysis for hazardous materials. Michael Baker is involved in selecting and collecting the soil samples and analyzing the results of laboratory testing as required for design. Laboratory testing is performed by a subcontractor. Of the 30 most recent AML projects, Michael Baker was involved in soil analysis for 23 projects. Michael Baker has also prepared reprocessing potential evaluations of coal refuse sites (10 projects), which required evaluation of mine refuse based on laboratory test results. Refuse testing for these projects included refuse float/sink and proximate analysis, with results evaluated by Michael Baker to determine BTU content and reprocessing potential.

12. RELEVANT EXPERIENCE.

In addition to evaluating coal refuse for reprocessing, Michael Baker has experience in the design of coal refuse facilities through our work in supporting active mining. Michael Baker has conducted the geotechnical analysis related to slope stability and liner/cover soils permeability, as well as the analysis to support the staging required to construct the refuse area. Our experience includes coarse refuse piles, fine refuse (slurry) impoundments, and combined refuse areas. Michael Baker currently is involved with the final permitting of a refuse facility for which we have conducted all the geotechnical, civil, and hydraulic analysis for an approximate 300-acre refuse facility.

NO

C. Is your firm experienced in hydrology and hydraulics?

YES Description and Number of Projects:

Michael Baker's hydrology and hydraulic staff for AML remediation design are experts in the application of hydraulic models that include HEC-1, HEC-2, HEC-RAS, HY8, TR20, TR55, HAESTADS PONDS 2, FLOWMASTER, HYDRAFLOW, KYPIPE 2, CYBERNET, SEDCAD 4, UNET, and DAMBRK. Michael Baker applies this experience to services such as stormwater management; culvert analysis; hydrologic and hydraulic studies; storm sewer design; floodplain modeling; channel design; watershed planning; energy dissipation; and waterline extension and distribution.

Expertise in hydrology and hydraulics is essential in any AML reclamation/remediation design. Of the 30 most recent AML projects, 28 projects needed hydrology/hydraulics expertise of the AML/AMD design group, and 100% of this work was conducted in-house.

12. RELEVANT EXPERIENCE.

D. Does your firm produce its own aerial photography and Develop Contour Mapping?

YES Description and Number of Projects:

Since 1983, Michael Baker has been designing AML/AMD remediation projects for WVDEP. For all the AML projects to date, WVDEP provided Michael Baker with contour maps developed from aerial photography of the project site. Michael Baker's responsibility was to verify the topographic map by check field surveying.

Michael Baker has a survey and photogrammetric department with a staff of 96. Michael Baker routinely performs aerial photography and contour mapping for federal and several state agencies, as well as for private clients. This includes mapping for special reclamation projects for WVDEP. Michael Baker's Survey and Photogrammetric Department has been a part of the core business since the company was founded in 1940 and uses the latest technology and software for all projects.. Fixed, mobile, and aerial LiDAR equipment are "state-of-the-art" tools that Michael Baker can offer to add efficiencies to the field mapping process and enhance quality of the deliverables.

Michael Baker is a national leader in the development and application of aerial LiDAR.

During the last five years, Michael Baker has completed more than 50 mapping projects. Some examples are listed as follows:

Professional Mapping and Design Services at the Bond Forfeited Permits of the Maurice Jennings Coal Company S-61-83 and S-53-78, WVDEP (Photogrammetric Mapping, Surveying Services, Bathymetric Surveying, and 4 Band Imagery).

Professional Mapping and Design Services at the Bond Forfeited Permits of the Masteller Coal Company S-125-82 and S-10-85-78, WVDEP (Photogrammetric Mapping, Surveying Services, Bathymetric Surveying, and 4 Band Imagery).

Professional Mapping and Design Services at the Bond Forfeited Permits of the F&M Coal Company S-1044-87 and S-57-84, WVDEP (Photogrammetric Mapping, Surveying Services, Bathymetric Surveying, and 4 Band Imagery).

Updating Boundary/Site Improvements and Utility Survey – 23 LPOEs, North and South U.S. Borders, US-VISIT (Photogrammetric Mapping and Surveying Services)

Rio Grande Valley Border Fence Boundary Surveys, Cameron and Hidalgo Counties, TX. U.S. Army Corps of Engineers, Fort Worth District (Metes and Bounds Surveys and Legal Deed Descriptions)

Land Ports of Entry (LPOEs) Aerial Mapping Refresh, North and South U.S. Borders. Department of Homeland Security, US-VISIT (Mapping)

Sewer Infrastructure Location/Verification, Allegheny County, PA. 3 Rivers Wet Weather, Inc. (GPS or Conventional Survey Data by Others)

Open-End Contract for Surveying and Photogrammetric Mapping Services, Statewide, Pennsylvania. Pennsylvania Department of Transportation (Through a series of nine open-end contracts, Michael Baker has been providing surveying and mapping services to PennDOT continuously since 1986)

Indefinite Delivery Contract A/E for Multidiscipline & Related Services for the Department of Homeland Security and Other Civil/Military Projects. U.S. Army Corps of Engineers, Fort Worth District (Surveying and Mapping)

Border Fence Project – PF225, Various Locations in TX, AZ, NM, CA. U.S. Army Corps of Engineers, Fort Worth District. (Aerial Photography, Analytical Aerotriangulation, Stereo Mapping Compilation, Digital Orthophotography, Horizontal and Vertical Control Surveys, Geodetic Surveys)

Land Ports of Entry (LPOEs) Aerial Mapping Refresh, North and South U.S. Borders. Department of Homeland Security, US-VISIT (Aerial Photography Stereo Mapping Compilation/Topographic Mapping, Horizontal and Vertical Control Surveys, Geodetic Surveys)

Aerial Photography, Contour Mapping, and Field Surveys are at the core of Michael Baker's business and expertise.

Attachment "A"

12. RELEVANT EXPERIENCE.

E. Is your firm experienced in domestic waterline design? (Include any experience your firm has in evaluation of aquifer degradation as a result of mining.)

YES Description and Number of Projects:

Michael Baker, to date, has designed eight (8) domestic waterlines for WVDEP and countless others for clients in West Virginia, Pennsylvania, Ohio, and elsewhere. In general, for each of these projects, Michael Baker performed field surveying of proposed routes, subsurface investigation for storage tank site foundations, water distribution system hydraulic modeling and analyses, pipeline design, storage tank sizing, sizing and designing booster pumping station, and electric and telemetric system. For the McDowell County Public Water Supply System, Michael Baker also designed a water treatment and filtration plant. Construction plans, specifications, cost estimate and bid schedules were prepared for each project.

Michael Baker has performed numerous waterline extension feasibility studies to determine if the pre-law mining had impacted area aquifers from which local residents obtained drinking water. The studies also involved evaluation of mining activities in the project area with regard to date and time of mining, and the effect of mining on the local aquifers and groundwater quality based on hydrogeological data, resident interview, water sampling and testing, and historic background water quality information. To date, Michael Baker has performed more than 16 water line feasibility studies.

12. RELEVANT EXPERIENCE.

F. Is your firm experienced in Acid Mine Drainage Evaluation and Abatement Design?

YES <u>Description and Number of Projects:</u>

Michael Baker's design experience includes both active and passive treatment systems, which is based on the characterization of the AMD site as well as the flows and chemistry of the AMD. Michael Baker provides AMD sampling to determine chemical parameters as well as the flow measurements covering high- and low-flow periods that are most important in developing AMD abatement systems. To date, Michael Baker has evaluated and designed 17 AMD abatement systems, four of which are passive treatment systems while the remaining 13 are active treatment facilities that have been constructed and are currently in service. A few examples are listed as follows:

Professional Mapping and Design Services at the Bond Forfeited Permits of the Maurice Jennings Coal Company S-61-83 and S-53-78, West Virginia Department of Environmental Protection, Office of Special Reclamation, Michael Baker designed seep collectors, conveyance pipes, pump stations, force mains, and limestone lined conveyance channels to transfer AMD to a high density lime slurry treatment system consisting of a surge pond, equalization pond, clarification ponds and a terminal aerobic wetland.

Professional Mapping and Design Services at the Bond Forfeited Permits of the Masteller Coal Company S-125-82 and S-10-85-78, West Virginia Department of Environmental Protection, Office of Special Reclamation, Michael Baker designed seep collectors, conveyance pipes, and limestone lined conveyance channels to transfer AMD to a treatment system consisting of ponds for aeration, clarification, and sludge retention, a solar powered caustic soda feed pumps, and wholly passive treatment systems that do not include and water wheel lime feeders.

Professional Mapping and Design Services at the Bond Forfeited Permits of the F&M Coal Company S-1044-87 and S-57-84, West Virginia Department of Environmental Protection, Office of Special Reclamation, Michael Baker designed seep collectors, conveyance pipes, pump stations, force mains, and limestone lined conveyance channels to transfer AMD to a high density lime slurry treatment system consisting of solar powered caustic soda feed pumps, surge ponds, equalization ponds, clarification ponds, and a terminal aerobic wetland.

Kempton Refuse and Acid Mine Drainage/Abandoned Mine Lands, Tucker County, West Virginia, West Virginia Department of Environmental Protection, Office of Abandoned Mine Lands, Michael Baker designed conveyance pipes and limestone lined conveyance channels to transfer AMD to a treatment system consisting of an equalization pond, successive alkalinity producing system (SAPS pond), and aerobic wetland. The project was constructed in 2009.

Lancashire Acid Mine Drainage Treatment Plant Design, Permitting, and Construction Phase Services, Ebensburg, PA, Pennsylvania Department of Environmental Protection, Michael Baker directed a multi-disciplinary team of engineers in the design and permitting of an 11 MGD acid mine drainage treatment plant; and subsequently provided construction phase services through commissioning. The treatment plant was successfully commissioned in 2011.

Condition Assessment and Operational Audit – Dumans Mine Water Treatment Plant, Barr Township, PA, Pennsylvania Department of Environmental Protection, Michael Baker directed activities of a multi-disciplinary engineering team investigating avenues to reduce acid mine water treatment costs and improve operations at the pumping station, treatment plant, and sludge lagoons (9.4 MGD). Work involved review of records; numerous field measurements, bench-scale treatability studies; consultation with the electric company, cost estimating; and preparation of a report summarizing findings and recommendations. The team was charged with finding avenues to reduce the annual operation and maintenance cost of this facility materially while maintaining compliance with applicable effluent limitations.

Additionally, Michael Baker has designed ten AMD remediation projects for the WVDEP alone that included open limestone channel (OLC), anaerobic and aerobic wetlands and settling ponds, limestone sand dumping in the stream, and alkaline leach bed/anoxic limestone drains. Other Michael Baker AMD abatement designs have been designed for USACE's Baltimore and Nashville Districts, as well as the Pennsylvania Department of Environmental Protection.

Attachment "A"

13. PERSONAL HISTORY STATEMENT OF PRINCIPALS AND ASSOCIATES RESPONSIBLE FOR AML PROJECT DESIGN. (Furnish complete data but keep to essentials)

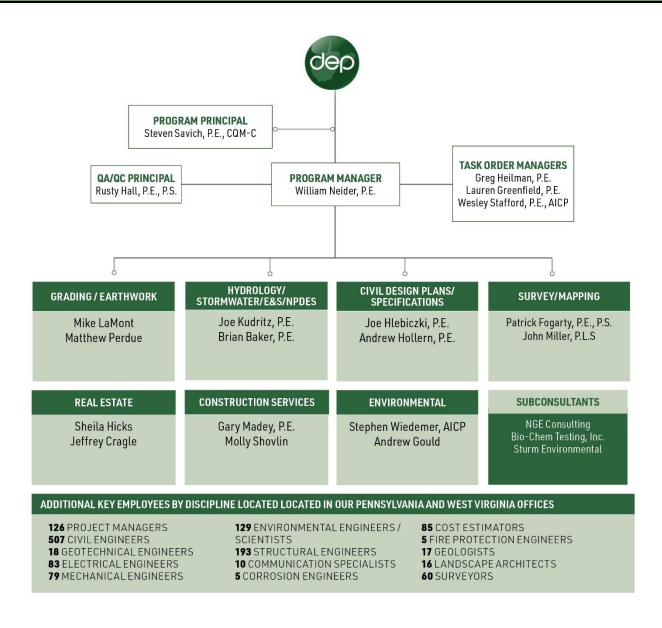
As depicted in Attachments B and C of this AML Consultant Questionnaire Form, Michael Baker can support this project with a variety and depth of technical resources as needed to deliver this project successfully. The organizational chart depicted on the following page identifies our core team that Michael Baker will dedicate to our WVDEP AML work. This team will be led by Mr. William Neider, serving as Michael Baker's AML Program Manager. Mr. Neider is a registered West Virginia Professional Engineer, is the current Department Manager for the Land Development and Infrastructure practice in the Moon Township, PA office and has over 23 years of AML management, design, and construction oversight experience throughout his career.

The balance of our committed team includes personnel with the type of capabilities required for a typical AML project, including a senior field investigator to help assess the site and understand the mining conditions, a geologist or civil associate to conduct subsurface investigations, a designer for grading and earthwork balance, a civil associate for stormwater/erosion & sedimentation control, and an engineer to assist with the design, plans and specifications.

Other technical disciplines are available to assess items like surface water quality, hazardous materials (past AMD treatment chemicals), cover soils, refuse stability, site access, bridges, etc.

This team will work together closely for design efficiency and can handle multiple concurrent projects, tapping other Michael Baker technical resources, as needed, to ensure project success.

13. PERSONAL HISTORY STATEMENT OF PRINCIPALS AND ASSOCIATES RESPONSIBLE FOR AML PROJECT DESIGN. (Furnish complete data but keep to essentials)



Attachment "A"

13. PERSONAL HISTORY STATEMENT OF PRINCIPALS AND ASSOCIATES RESPONSIBLE FOR AML PROJECT DESIGN. (Furnish complete data but keep to essentials)

NAME & TITLE (Last, First, Middle Int.)

Savich, Steven M., P.E., CQM-C
Program Principal

YEARS OF AML DESIGN EXPERIENCE:
Program Principal

YEARS OF EXPERIENCE:
YEARS OF AML RELATED DESIGN
EXPERIENCE:
EXPERIENCE:
26

YEARS OF DOMESTIC WATERLINE
DESIGN EXPERIENCE:
24

Brief Explanation of Responsibilities

As the AML Program Principal and Practice Executive of the Land Development & Infrastructure practice, Mr. Savich is committed to client satisfaction, proactive coordination, and communication with WVDEP. Based on the long running relationship between WVDEP and Michael Baker, Mr. Savich conveys this approach through Michael Baker's AML Team to ensure all project needs and requirements are met for WVDEP.

Crabtree Creek AMD Restoration Project, Westmoreland County, Pennsylvania. PA Department of Environmental Protection. QA/QC. Responsible for QA/QC of the project. Michael Baker is providing permitting, survey, geotechnical, and design services for the Crabtree Creek AMD Restoration Project in Westmoreland County, Pennsylvania. Work includes the design of the collection system of the mine pool AMD discharge and the design of approximately 18,300 feet of pipeline for gravity conveyance of the AMD discharge from the collection point to the passive treatment system site.

Mountain View Portals Mine Reclamation, Preston County, West Virginia. West Virginia Department of Environmental Protection. QA/QC. Responsible for QA/QC of the project. Michael Baker provided engineering services for the reclamation of the Mountain View Portals abandoned coal mine site. Michael Baker's services included site investigation; field survey; subsurface investigation; water quality and soil sampling and analysis; conceptual, preliminary, and final design; stream restoration; permitting; environmental investigations; bidding-phase support; and construction monitoring.

Service Center Replacement Design and Construction Management, McKeesport, Pennsylvania. Duquesne Light Company. Technical Manager. Served as the civil engineering lead for the project. Coordinated all civil engineering efforts on the project, provided technical oversight of staff, and provided quality control and project compliance reviews. Michael Baker served as architect/engineer of record and owner's representative for all phases of work in connection with design and construction management for a 27,000-square-foot service center to be used for equipment servicing, truck servicing and repairs, and other vehicle deployment needs. The site is an "improved brownfield site, ready for development." Michael Baker prepared complete and comprehensive design documents and supported all site requirements, including agency permitting, due diligence, and other administrative services, to secure the site location. Michael Baker also provided procurement services, negotiation support, and construction management and inspection.

Addison Terrace Redevelopment Master Planning and Engineering Services, Pittsburgh, Pennsylvania. Housing Authority of the City of Pittsburgh. Project Manager. Participated in the Master Planning process with third party Architecture and Landscape design teams. Responsible for all design and permitting documentation as well as coordination with all relevant agencies. The resulting plan and cost estimate will be used as the guidance for final design of the resulting development. As part of a multidisciplinary consulting team, Baker provided planning, civil engineering, and construction phase services for the Addison Terrace housing complex into a new, mixed-income, mixed-use community. Michael Baker's services included master planning, civil engineering for site design and utilities, construction-phase services, community outreach, and stakeholder coordination.

Garfield Commons Redevelopment, Pittsburgh, Pennsylvania. Urban Redevelopment Authority of Pittsburgh. Project Manager. Provided technical oversight of the design team preparing the plan and specification documents. He was responsible for all design and permitting documentation as well as coordination with all relevant agencies. Michael Baker provided engineering services for the redevelopment of the Garfield Heights public housing development to Garfield Commons, a mixed-income residential neighborhood. Michael Baker's services included planning, site design, utility coordination and design, grading and drainage design, the preparation of erosion and sediment control plans, the design of sidewalks and parking facilities, landscape architecture, and construction management and construction inspection. Public Improvements for Public Housing in the City of Pittsburgh. LaQuatra Bonci Associates. Project Manager. Managed the design of public infrastructure for the redevelopment of portions of the Larimer neighborhood. The work included new sewers, waterlines and public streets and sidewalks. Freeport Mine - PH I - Preparation of 6 Design Build RFP Packages and 1 Site Design -Bid Build Bid Package. Freeport Mining. Technical Lead. Provided technical oversight of the design team preparing the surface facilities plan and specification documents. He was responsible for design and permitting documentation as well as coordination with all relevant agencies.

EDUCATION (Degree, Year, Specialization)

Masters Certificate, 2003, Civil Engineering | B.S., 1995, Civil Engineering

MEMBERSHIP IN PROFESSIONAL ORGANIZATIONS

Society of American Military Engineers (SAME) | Urban Land Institute (ULI)

REGISTRATION (Type, Year, State)

Professional Engineer, 2005, PA | Professional Engineer, 2000, OH | Professional Engineer, 2006, VA | Professional Engineer, New Jersey, 2017

Attachment "A"

13. PERSONAL HISTORY STATEMENT OF PRINCIPALS AND ASSOCIATES RESPONSIBLE FOR AML PROJECT DESIGN. (Furnish complete data but keep to essentials)

NAME & TITLE (Last, First, Middle Int.)

Hall, Russell E., P.E., P.S.
Principal, Charleston, WV

Principal Charleston, WV

Brief Explanation of Responsibilities

With over 36 years of professional experience throughout his entire career all within West Virginia, Mr. Hall is an experienced project and office executive, providing financial oversight and accountability for a staff of over 45 engineers, scientists, and administrative personnel for Michael Baker's Charleston office. His major strengths include organizing and managing a project team, quality control and quality assurance, and problem resolution. He provides overall direction and maintains direct communications with all clients.

Spruce Mine No. 1 Mountaintop Mining EIS, Logan County, West Virginia. Arch Coal, Inc. Principal-In-Charge, QA/QC Manager. Responsible for oversight of project finances, resource allocation, schedules, and quality control. Spruce Mine No. 1 is the first mountaintop-mining project requiring an Environmental Impact Statement (EIS) by the U.S. Army Corps of Engineers (USACE). Michael Baker was responsible for all aspects of the project, including agency and public scoping, and the production of the Draft EIS. Michael Baker analyzed and assessed data and studies that were completed for and included in the SMCRA mine permit application.

Fourth Street Bridge National Environmental Policy Act and Section 4(f) Documentation, Fairmont, West Virginia Department of Transportation, Division of Highways. Principal-In-Charge, QA/QC Manager. Responsible for oversight of project management. Michael Baker provided environmental services for the replacement of the historic Fourth Street Bridge. Michael Baker's services included a Section 4(f) evaluation and the preparation of National Environmental Policy Act documentation, alternatives analysis, and noise analysis.

Appalachian Corridor H Environmental Impact Statement, Appalachian Highlands Region, Elkins, West Virginia. West Virginia Department of Transportation, Division of Highways. Principal-In-Charge. Responsible for oversight of project finances, resource allocation, schedules, and quality control. Michael Baker is preparing the tiered Corridor H Supplemental EIS study for the Appalachian Corridor H, a 100-mile proposed four-lane highway intended to provide access from Interstate 81 in Northwestern Virginia through the rugged, mountainous terrain of West Virginia's Appalachian Highlands Region. This consisted of a corridor-level study evaluation to determine the environmental and engineering constraints existing along 24 potential alternative corridors (Tier 1) and a follow-on Alignment Selection FEIS (Tier 2). Michael Baker is also providing advanced preliminary engineering on the preferred alignment. Following the 1996 Record of Decision, the WVDOT and FHWA were sued in Federal District and Appeals Courts by a coalition of 13 environmental groups. Michael Baker provided lawsuit support for legal counsel during that period. Now that the project is under construction, Michael Baker is providing environmental monitoring and engineering services.

West Virginia Riverine Flood Analysis, Statewide, West Virginia. West Virginia Division of Homeland Security and Emergency Management. Principal-In-Charge. Responsible for oversight of Project Management. Michael Baker is providing an analysis of potential riverine flood hazards throughout the state, using Hazards U.S. Multi Hazard (HAZUS-MH) MR3 to map and display hazard data and the results of damage and economic loss estimates for buildings and infrastructure. Michael Baker is providing hydrologic and hydraulic analyses, using 10-year, 25-year, 50-year, and 100-year flow events to delineate floodplains.

PFC Abraham G. Sams Memorial Bridge Replacement, Clay County, West Virginia. West Virginia Department of Transportation, Division of Highways. Project Manager. Responsible for oversight of project finances, resource allocation, schedules, and quality control. Michael Baker provided environmental and engineering services for the replacement of the three-span, 306-foot-long PFC Abraham G. Sams Memorial Bridge (formerly known as the Camp Creek Truss Bridge) that carries C.R. 4/5 over the Elk River. Michael Baker's services included project management, preparation of an environmental assessment and finding of no significant impact; mussel surveys and biological assessment; Section 7 formal consultation for unionidae, or bivalve mussels; surveying; preparation of roadway and structure plans; hydraulic and hydrologic investigation, right-of-way plans, permitting; and public and stakeholder involvement.

EDUCATION (Degree, Year, Specialization) B.S., 1985, Civil Engineering

MEMBERSHIP IN PROFESSIONAL ORGANIZATIONS

REGISTRATION (Type, Year, State)

Professional Engineer, 1990, WV | Professional Surveyor, 1996, WV

Attachment "A"

13. PERSONAL HISTORY STATEMENT OF PRINCIPALS AND ASSOCIATES RESPONSIBLE FOR AML PROJECT DESIGN. (Furnish complete data but keep to essentials)

| NAME & TITLE (Last, First, Middle Int.) | YEARS OF EXPERIENCE | | | |
|---|---------------------------------|---|--|--|
| Neider, William, D., P.E. | YEARS OF AML DESIGN EXPERIENCE: | YEARS OF AML RELATED DESIGN EXPERIENCE: | YEARS OF DOMESTIC WATERLINE DESIGN EXPERIENCE: | |
| Program Manager | 10 | 23 | 15 | |

Brief Explanation of Responsibilities

As the AML Program Manager, Mr. Neider will oversee all aspects of the design, construction document preparation, and permitting for the AML program. He has worked in various areas of the civil engineering practice with his primary area of expertise being in mining permitting and reclamation projects, oil and gas permitting, land development, local transportation projects, and municipal services. He has managed, lead, and designed projects for commercial development, military/federal, residential subdivisions, industrial, and educational facilities. In addition to land development experience, he has designed and directed several mining facilities infrastructure permitting and reclamation projects including refuse impoundments, coarse refuse piles, erosion and sedimentation control plans, and site reclamation. He also performed municipal engineering designs that included water distribution extensions, sewer modeling/design, drainage studies, and flood abatement designs. In all areas of his experience, he has been involved in every aspect of the design and construction document preparation, as well as management of design teams and project management. Mr. Neider has also been involved in construction oversight, including coordinating the review of project submittals, answering requests for information, and resolving construction related issues to ensure proper conformance to the design intent.

Mountain View Portals Mine Reclamation, Preston County, West Virginia. West Virginia Division of Environmental Protection. Project Manager. Responsibilities include project manager duties, quality control/quality assurance reviews of the project, and project design. Also responsible for construction cost estimate, stormwater pollution prevention plan, technical specifications, and NPDES permitting. The purpose of the project was to remediate subsidence areas, reestablish mine captured stream, provide drainage conveyances, install mine seals and bat gate mine seals, and perform refuse reclamation and revegetation of disturbed areas. Michael Baker prepared construction plans, specifications, stormwater pollution prevention plan services, and check survey.

Ebenezer Run Highwall #9, Brooke County, West Virginia. West Virginia Division of Environmental Protection. Project Manager. Responsibilities include project manager duties, quality control/quality assurance reviews of the project, and project design. Also responsible for construction cost estimate, stormwater pollution prevention plan, technical specifications, and NPDES permitting. The project consists of reclamation of two sites with approximately 3,660 linear feet of an abandoned strip mine highwall ranging in height from 30 to 40 feet and areas of mine spoil. Michael Baker prepared construction plans, specifications, stormwater pollution prevention plan services, and check survey.

Waitman Barbe Highwall #1, Monongalia County, West Virginia. West Virginia Division of Environmental Protection. Project Manager. Responsibilities include project manager duties, quality control/quality assurance reviews of the project, and design of channels and channel linings at the toe of the backfilled highwall. Also responsible for construction cost estimate, stormwater pollution prevention plan, and technical specifications. The project consists of reclamation of approximately 4,600 linear feet of an abandoned strip mine highwall ranging in height from 30 to 45 feet. This includes areas of mine spoil, three areas of exposed coal refuse, an illegal dumpsite containing non-hazardous construction debris and a suspected 11 mine openings. Michael Baker prepared construction plans, specifications, and a stormwater pollution prevention plan service.

Collier Sportsman's Club Highwalls, Brooke County, West Virginia. West Virginia Division of Environmental Protection. Project Manager. Responsibilities include project manager duties, quality control/quality assurance reviews, and design of channels and channel linings at the toe of the backfilled highwall. Also responsible for construction cost estimate, stormwater pollution prevention plan, and technical specifications. Involved with proposed gas line crossing with resolution and coordination between the gas line company and the WVDEP. The project consists of reclamation of an abandoned strip mine highwall and incudes mine spoil, review of water quality data, design of wet and buried mine seals with bat gates at suspected mine entries, removal of non-hazardous trash and waste from the site, and revegetation of all disturbed areas

Professional Mapping and Design Services at the Bond Forfeited Permits of the Masteller Coal Company S-10-85 & S-125-82, Mineral County, West Virginia. West Virginia Division of Environmental Protection. Project Manager. Responsibilities include project manager duties, quality control/quality assurance reviews of the project, and project design. Also responsible for construction cost estimate, stormwater pollution prevention plan, and technical specifications. The project consisted of mapping, reclamation, and treatment for previously reclaimed highwalls, treatment ponds, and several acid mine drainage (AMD) seeps at the site of an abandoned strip mine.

EDUCATION (Degree, Year, Specialization)
B.S.A.S., 2001, Civil Engineering Technology
MEMBERSHIP IN PROFESSIONAL ORGANIZATIONS
N/A

REGISTRATION (Type, Year, State)

Professional Engineer, 2013, WV | Professional Engineer, 2007, PA | Plus Multiple Other States

Attachment "A"

13. PERSONAL HISTORY STATEMENT OF PRINCIPALS AND ASSOCIATES RESPONSIBLE FOR AML PROJECT DESIGN. (Furnish complete data but keep to essentials)

NAME & TITLE (Last, First, Middle Int.)

Heilman, Gregory A., P.E.
Task Order Manager

YEARS OF AML DESIGN EXPERIENCE:

YEARS OF AML RELATED DESIGN
EXPERIENCE:

10

YEARS OF EXPERIENCE

YEARS OF AML RELATED DESIGN
EXPERIENCE:

4

Brief Explanation of Responsibilities

Mr. Heilman is a project manager with 35 years of experience in a wide range of civil and environmental projects. His background includes site design, federal, state, and local permitting, and construction oversight. He has expertise in the preparation of grading plans, erosion and sedimentation control plans, stormwater management plans, construction packages, and hydrologic an

Itmann Mine and Preparation Plant, Wyoming County, WV. Consol Mining Company. Project Manager. As project manager, Greg was responsible for all aspects of site design of both sites. He oversaw all aspects of site development, grading, stormwater management, and erosion and sedimentation control, which included a total of nine sediment ponds. The project entailed the development of a new metallurgical coal mine with an anticipated production rate of one million tons of coal per year. It included two separate sites. The first was a new mine entry, operations area, haul roads, and waste stockpiles on a 35 acre site. A second preparation plant and coal loadout facility were located two miles away from the mine entry and encompassed 65 acres. Michael Baker's services also included subsurface investigations and geotechnical design/analysis at both sites. Michael Baker provided bid documents and full-time construction oversight of the Preparation Plant earthwork to resolve issues that aroseand to ensure the project was constructed as designed. The project also included the relocation of 3,500 feet of existing Norfolk Southern railroad track and the addition of 10,500 feet of new siding track necessary for transporting the coal. Michael Baker, under the direction of Greg, prepared the track design plans and obtained the NDPES stormwater permit for construction activities from WVDEP.

Enlow Fork Mine – 4 North 1 To 8 North 1 Waterline Extension, Washington County, PA. Consol Pennsylvania Coal Company. Project Manager. As Project Manager, Greg was responsible for project manager duties, a quality control review of the project, design of a force main and permitting. Michael Baker provided design, engineering, and permitting services for the force main at the Consol Pennsylvania Coal Company's (CPCC) new Enlow Fork Mine 8 North 1 Portal Facility. Michael Baker was responsible for the design of all project components, including the 4.2-mile force main pipeline made up of sixinch diameter HDPE pipe, the booster pump, air-release manhole details, and boring details. Michael Baker also provided permitting services to obtain the Coal Mining Activity Permit through the Pennsylvania Department of Environmental Protection, California District Mining Office.

Nineveh Sewage Treatment Plant And Sanitary Sewer, Greene County, PA. Consol Pennsylvania Coal Company. Project Manager. Greg was responsible for project manager duties, a quality control review of the project, design of a sewage treatment plant, and permitting. Also responsible for construction cost estimate, bid documents, and construction management services and monitoring. Michael Baker provided design, engineering, permitting, and construction-phase services for a new sewage treatment plant (STP) in the village of Ninevah, a part of Morris Township. Michael Baker was responsible for designing all components, including the new STP, a lift station, and a gravity sewer line. Michael Baker obtained all required stormwater and National Pollutant Discharge Elimination System (NPDES) permits for the STP project, including the NPDES permit for the STP discharge, the NPDES permit for stormwater discharges associated with construction activities, and the water quality management (WQM) permit for the STP. During construction, Michael Baker's services entailed preparing bid documents and construction cost estimates, performing construction management services and construction monitoring, providing shop drawing reviews, responding to contractor requests for information, and performing E&S Control Inspections.

EDUCATION (Degree, Year, Specialization) B.S., 1988, Civil Engineering

MEMBERSHIP IN PROFESSIONAL ORGANIZATIONS

WEWDERSHIP IN PROFESSIONAL ORGANIZATIONS

REGISTRATION (Type, Year, State)

Professional Engineering, 2005, WV | Professional Engineer, 1993, PA | Professional Engineer,

Attachment "A"

NAME & TITLE (Last, First, Middle Int.) YEARS OF EXPERIENCE YEARS OF AML DESIGN EXPERIENCE: YEARS OF AML RELATED DESIGN YEARS OF DOMESTIC WATERLINE DESIGN Greenfield, Lauren E., P.E. **EXPERIENCE: EXPERIENCE:** Task Order Manager 11 1 1

Brief Explanation of Responsibilities

Ms. Greenfield is a Project Manager with Michael Baker International, in the Moon Township, Pennsylvania office. She provides 12 years of geotechnical, water resources, civil, and environmental design, engineering, permitting, project management, and construction oversight for projects throughout Western Pennsylvania and the Mid-Atlantic region. Ms. Greenfield specializes in water resources design and environmental remediation for detention/retention ponds, bioretention facilities, culverts, hydrologic and hydraulic modeling, water and wastewater treatment, acid mine drainage, and underground storage tank projects. She also has civil-site experience with land development projects, municipal plan reviews, and public outreach. Lauren has extensive experience in preparation, design, and submission of NPDES, HOP, USACE Joint, WQM Part II, and GP permit applications and has prepared more than 100 full permitting packages for projects ranging in cost from \$5K to \$5M. She is currently pursuing her Board-Certified Environmental Engineer accreditation.

Morgantown Airport Runway Extension Project, City of Morgantown, West Virginia, City of Morgantown, WV, Project Manager, Ms. Greenfield served as the Project Manager for the 1,000LF runway extension at the Morgantown Municipal Airport, located in the City of Morgantown, West Virginia. Her role for this project includes full design and permitting for the stormwater, erosion/sediment, coal seam removal, and acid mine drainage remediation for both the runway and borrow sites for the project. Her stormwater design includes three linked detention ponds, phased implementation of the erosion/sediment controls, and remediation of the coal seam acid mine drainage with staged limestone treatment wetlands. She also has completed hydrologic and hydraulic analyses for the two, 500LF embedded culverts within the runway embankment and drainage around the runway and taxiway. Also completed the full NPDES permit package for the project with WVDEP and coordinated with the USACE for the Chapter 401/404 Joint Permit, providing technical assistance with the Environmental Assessment documents. She also participated in public meetings, prepared engineering cost estimates and quantities, and coordinated with multiple state/federal agencies for this project.

Hurricane Florence Recovery MILCON Package 7, Marine Corps Air Station New River, Jacksonville, North Carolina. NAVFAC Mid-Atlantic. Project Engineer. Lauren's responsibilities included technical design, report/permit preparation, and management of the P378 Infiltration Basin basis of design package and NCDEQ E&S and SWM permitting packages. Michael Baker is leading the multi-discipline architectural and engineering team for design-build delivery of the C-12W hangar and associated site development. Michael Baker is serving as the primary liaison between design, design-build, and NAVFAC project management teams. The design was delivered in two packages, including a fast-track site and structural package.

McCandless Acid Mine Drainage Remediation and Reclamation Project, Madison Township, Pennsylvania. Armstrong and Clarion County Conservation Districts. Technical Manager. As Technical Manager, Lauren's responsibilities included planning, design, agency coordination, bid item preparation, specification preparation, and site inspection. Lauren was responsible for the remediation design of a five-stage wetland treatment system and two neutralizing ponds to capture leachate of heavy metals in the AMD waters before discharging into the Allegheny River. Additionally, she completed slope stabilization design of the coal waste, landslide, and subsidence areas through means of re-grading, incorporating SoilTac mixtures into the existing soils, and using native seedlings and plant mixes to stabilize the slope areas prone to subsidence. Lauren prepared the NPDES permit package for submission to the Clarion Conservation District (CCD), which included erosion and sedimentation control design and stormwater management design. Once the NPDES permit was approved, she prepared all construction drawings, specifications, and bid items and oversaw the bid opening and notice-to-proceed issuance to two contractors. She also conducted on-site pre- application, pre-bid, and progress meetings with the ACD, CCD, contractors, and Madison Township officials as well as periodic inspection of the site. The McCandless property was previously a large strip and subsurface coal mine that had significant AMD contaminating two existing ponds and three streams. Coal waste, landslides, and subsidence were also a continuing issue throughout the site as well. The site is currently used as an educational facility for AMD remediation.

EDUCATION (Degree, Year, Specialization)

M.B.A., 2013, Business Administration | B.S., 2010, Civil Engineering | B.S., 2010, Environmental Engineering

MEMBERSHIP IN PROFESSIONAL ORGANIZATIONS

American Society of Civil Engineers (ASCE) | National Honorary Civil Engineering Fraternity of Chi Epsilon | Women in Transportation Society (WTS)

REGISTRATION (Type, Year, State)

Professional Engineer, 2018, West Virginia | Professional Engineer, 2017, PA | Professional Engineer, 2017, VA | Professional Engineer, 2017, NC | Professional Engineer, 2018, MD | Professional Engineer, Washington DC

Attachment "A"

13. PERSONAL HISTORY STATEMENT OF PRINCIPALS AND ASSOCIATES RESPONSIBLE FOR AML PROJECT DESIGN. (Furnish complete data but keep to essentials)

NAME & TITLE (Last, First, Middle Int.)

Stafford, Wesley O., P.E., AICP
Task Order Manager

YEARS OF EXPERIENCE

YEARS OF AML DESIGN EXPERIENCE:

YEARS OF AML RELATED DESIGN
EXPERIENCE:

1

34

0

Brief Explanation of Responsibilities

Mr. Stafford has over 34 years of experience in highway planning and design. As a consultant, he has been the project manager for numerous traffic engineering and environmental projects, including developing NEPA environmental documents from CEs to an EIS. His previous experience includes working as both a consultant and with the State of West Virginia and North Carolina. He is a registered Professional Engineer in West Virginia and is also a Certified Planner (AICP).

West Virginia Statewide Pavement Data Collection, Statewide, West Virginia. West Virginia Department of Transportation, Division of Highways. Project Manager. Responsible for Michael Baker's statewide pavement condition data collection in a five-year contract. This inventory includes a varied amount of mileage each year, with the most being 13,500 miles in 2019. This inventory includes the capture of right-of-way imagery, 3D downward facing imagery, ride quality (IRI) data, and pavement distresses. Pavement distresses included transverse, longitudinal, and alligator cracking, as well as rutting and patching. Collected data is being delivered to WVDOH as a unified single delivery type that incorporated into their PMS and used to support the federal HPMS requirements. Michael Baker is performing statewide pavement data collection, including laser crack measurement system (LCMS) inventory and panoramic image collection on 28,000 miles of state roadway, extending across 10 districts and 55 counties in West Virginia. The inventory is being performed using Michael Baker's mobile data collection vehicle, which is equipped with a sensor-based LCMS. All pavement data collected is being spatially referenced and aligned with the 360-degree spherical imagery and downward facing pavement imagery from the LCMS and provided to the client via a web-based pavement data viewer application.

West Virginia Multimodal Statewide Transportation Plan, West Virginia. West Virginia Department of Transportation. Project Manager. Responsible for the preparation of an integrated, fiscally-constrained, multimodal statewide transportation plan for the state. The work consisted of preparation of a transportation plan that identifies and recommends policies, strategies and projects to address multimodal transportation needs in West Virginia through a 25-year planning horizon. The plan was developed in coordination with each of the modal agencies within WVDOT. The plan identifies and analyzes opportunities for intermodal connections among the various modes and prioritizes and recommends those which were determined to be feasible. A financial plan was also prepared, as well as recommendations for monitoring, updating, and revising the plan on a continuing basis.

West Virginia's Governor's Blue-Ribbon Commission on Transportation, West Virginia. Technical Lead. Technical advisor to Governor Tomblin's Blue-Ribbon Commission on Highways. Governor Tomblin tasked the Commission with studying the condition and needs of the State's surface transportation system and developing a long-term strategic plan of action. The plan includes funding options for the maintenance, construction and expansion of the state's highway system. The Commission divided the substantial research and discussion into three committees, Infrastructure, Revenue, and Legislative & Public Outreach, that ultimately made final recommendations to the full commission for consideration.

District 2 Bridge Replacements Design-Build, Logan, Mingo, and Wayne Counties, West Virginia. West Virginia Department of Transportation. Project Director. Responsible for a design-build project to replace six bridges in southern West Virginia. The bridge replacements varied in length from 34 to 186 feet. WSA provided comprehensive engineering services to address the bridge and associated roadway design. These design services also included drainage, bridge hydraulics and scour analysis, and environmental planning.

U.S. 17 Environmental Impact Statement, North Carolina. North Carolina Department of Transportation. Project Manager/Document Writer/Team Manager/Public Involvement. Prepared the document and coordinated with internal staff and subconsultants to complete an EIS and preliminary designs for the widening of U.S. 17 (R-2514) in NC. This facility was planned as a 4-lane divided roadway which was designed to expressway standards with partial control of access along the bypasses. Wes played an integral role with traffic analysis, noise analysis, development of a Community Impact Assessment, and an Indirect and Cumulative Effects Report. There was extensive coordination with historic sites and mitigation developed in relation to sites such as the Joseph Nathan Foscue Plantation that Wes coordinated and brought to resolution. Extensive Public Involvement and Extensive Environmental Justice Issues and wetland mitigation. Wes was integral in the development of the design public hearing mapping as well as the informational packet and participation in the meeting answering technical questions for the public. Wes develop both the draft EIS as well as the final EIS. The draft had 23 alternatives that we eventually narrowed down to the LEDPA through the merger process and described in the final EIS. Wes all completed the development of ROD.

EDUCATION (Degree, Year, Specialization)
B.S. 1988. Civil Engineering

MEMBERSHIP IN PROFESSIONAL ORGANIZATIONS

REGISTRATION (Type, Year, State)

Professional Engineer, 2004, West Virginia | AICP, 2003, National Certification

AICP, ACEC, APA, ASCE

Attachment "A"

13. PERSONAL HISTORY STATEMENT OF PRINCIPALS AND ASSOCIATES RESPONSIBLE FOR AML PROJECT DESIGN. (Furnish complete data but keep to essentials)

NAME & TITLE (Last, First, Middle Int.)

Fogarty, Patrick W., P.E., P.S.
Survey Engineer

YEARS OF AML DESIGN EXPERIENCE:

YEARS OF AML RELATED DESIGN
EXPERIENCE:

155

156

YEARS OF DOMESTIC WATERLINE DESIGN
EXPERIENCE:
25

26

Brief Explanation of Responsibilities

Mr. Fogarty is responsible for technical and management aspects of civil design and surveying projects within the Charleston, WV, office. Mr. Fogarty has designed and managed projects in numerous disciplines including civil, structural and transportation engineering, site development, ecosystem restoration, planning and surveying. These projects have included stream restoration as well as boundary and topographic and photogrammetric surveys. Duties include field surveying, drawings and specification preparation, design, design drafting, construction inspection, quality control testing, shop drawing review, project management, contract administration, and report preparation. Management duties include financial planning, management and staff utilization, human resource planning, marketing, and strategic planning.

Engineering Design for Remediation of Crooked Run #5, Harrison County, West Virginia. WVDEP - Office of AML&R. Project Manager. Responsible for the management and coordination of all activities. Michael Baker provided engineering services to remediate seven abandoned mine sites along Crooked Run Stream near Clarksburg, West Virginia. Services included field investigation and surveys; core boring and water sampling; conceptual, preliminary, and final design of remediation measures; and bid phase and construction phase support.

Mine Subsidence Remediation Design, Marion County, West Virginia. WVDEP - Office of AML&R. Project Manager. Engineer-of-Record responsible for the coordination of all activities. Michael Baker provided engineering services to mitigate the effects of mine subsidence at four residential sites. Michael Baker's services included surveying and mapping; field investigation; conceptual, preliminary, and final design of subsidence remediation measures; and bid-phase and construction-phase support.

Engineering Services to Remediate Landslide Caused by Abandoned Mine Activity, McDowell County, West Virginia. WVDEP - Office of AML&R. Project Manager. Responsible for the management and coordination of all activities. Michael Baker provided field investigation, engineering services, and construction support to remediate a landslide on private property caused by drainage from abandoned mine portals. Michael Baker provided conceptual, preliminary, and final design documents for remedial drainage measures and provided support during construction.

Engineering Design for Remediation of Crooked Run #5, Harrison County, West Virginia. WVDEP - Office of AML&R. Project Manager. Responsible for the management and coordination of all activities. Michael Baker provided engineering services to remediate seven abandoned mine sites along Crooked Run Stream near Clarksburg, West Virginia. Services included field investigation and surveys; core boring and water sampling; conceptual, preliminary, and final design of remediation measures; and bid phase and construction phase support.

Drainage Improvements and Reclamation Measure Design for Four Abandoned Mine Sites, Kanawha County, West Virginia. WVDEP - Office of AML&R. Project Manager. Responsible for the management and coordination of all activities. Michael Baker is providing surveying and mapping, field investigation, subsurface investigation, water testing and sampling, and conceptual, preliminary and final design for the reclamation of four abandoned mine sites that are affected by uncontrolled drainage, debris, and hazards from open portals. Michael Baker is also providing bid phase and construction phase support for the remedial measures.

Engineering MSA (West Virginia, Kentucky, Pennsylvania). *NiSource Corporation.* Surveyor of Record. Responsible for quality assurance of field and office activities. Michael Baker has provided NiSource with surveying services for many years. Under our existing MSA, surveying services have been provided for various locations throughout West Virginia, Kentucky, and Pennsylvania.

EDUCATION (Degree, Year, Specialization)

B.S., 1985, Civil Engineering | Diploma, 1993, Surveying and Mapping | Coursework, Business Administration

MEMBERSHIP IN PROFESSIONAL ORGANIZATIONS

Association of State Floodplain Managers (ASFPM)

REGISTRATION (Type, Year, State)

Professional Engineer: 1990, West Virginia | Professional Surveyor: 1993, West Virginia LEED Green Associate: 2012, West Virginia

Professional Engineer, 2000, Kentucky | Professional Engineer, 2002. Virginia | Professional Engineer, 2003, Pennsylvania | Professional Engineer, 1996, Ohio | Professional Surveyor, 2001, Kentucky | Professional Surveyor, Ohio, 1996

West Virginia Department of Environmental Protection AML Consultant Qualification Questionnaire

Attachment "A"

13. PERSONAL HISTORY STATEMENT OF PRINCIPALS AND ASSOCIATES RESPONSIBLE FOR AML PROJECT DESIGN. (Furnish complete data but keep to essentials)

| NAME & TITLE (Last, First, Middle Int.) | YEARS OF EXPERIENCE | | |
|---|---------------------------------|-----------------------------|------------------------------------|
| | YEARS OF AML DESIGN EXPERIENCE: | YEARS OF AML RELATED DESIGN | YEARS OF DOMESTIC WATERLINE DESIGN |
| Miller, John A., P.L.S. | | EXPERIENCE: | EXPERIENCE: |
| Senior Surveyor | 7 | 49 | 0 |
| | | | |

Brief Explanation of Responsibilities

Mr. Miller is a seasoned Licensed Surveyor with over 45 years of experience. He has managed and directed crews for various survey projects including control surveys for aerial mapping, as-built surveys, property surveys, subdivision and land development surveys, topographic surveys for sewer and water projects, and construction stakeouts. Mr. Miller has managed projects from initial client contact to completion, prepared cost estimates for projects, performed court house research, deed plotting, boundary line resolution, plotted and reduced field data, managed subdivision layout and erosion sedimentation plans, prepared Highway Occupancy Permits and DEP planning modules, prepared agency applications and obtained approvals, attended municipal meetings, prepared legal descriptions, created plans using computer aided drafting, and volume calculations for landfill air space.

Mapping and Design Services for Special Mine Reclamation Permits, Preston County, West Virginia. West Virginia Department of Environmental Protection. Surveyor. Directed survey crew in the location of mine openings, seeps, monitoring wells and test borings. Verified mapping contours by surveying cross-sections. This survey will be used for engineering design to treat the water from mine drainage. Michael Baker is providing engineering and mapping services to meet the requirements of special mine reclamation permits. Michael Baker's services include data collection and analysis, aerial mapping verification, supplemental field and bathymetric pond surveying, bench-scale treatability testing, acid-base accounting testing, engineering design and analysis, preparation of construction plans and specifications and stormwater pollution prevention plans; cost estimates, bidding-phase support; and construction eservices.

Maurice Jennings Coal Company Site, Preston, West Virginia. West Virginia Department of Environmental Protection. Surveyor. Directed survey crew in the location of mine openings, seeps, monitoring wells, treatment facilities and treatment ponds. Verified mapping contours by surveying cross-sections. This survey will be used for engineering design to treat the water from mine drainage. Michael Baker is providing engineering services for the special reclamation of Maurice Jennings Coal Company mining permits; S-61-83 and S-53-78. The project area consists of previously reclaimed highwalls, treatment ponds, and several acid mine drainage (AMD) seeps at the site of an abandoned strip mine. Michael Baker's services include aerial mapping, site reconnaissance, permit research and review, surveying, bench-scale treatability studies, AMD conveyance, AMD treatment, preparation of reclamation and treatment plans, stormwater pollution prevention plans, field water quality sampling, technical specifications, bidding-phase support, construction services, and right-of-way support.

Masteller Coal Company Site, Mineral, West Virginia. West Virginia Department of Environmental Protection. Surveyor. Directed survey crew in the location of mine openings, seeps, monitoring wells, treatment facilities and treatment ponds. Verified mapping contours by surveying cross-sections. This survey will be used for engineering design to treat the water from mine drainage. Michael Baker is providing engineering services for special reclamation of Masteller Coal Company mining permits; S-10-85 and S-125-82. The project area consists of previously reclaimed highwalls, treatment ponds, and several acid mine drainage (AMD) seeps. Michael Baker's services include site reconnaissance, permit research and review, aerial mapping, surveying, bench-scale treatability studies, AMD conveyance, AMD treatment, preparation of reclamation and treatment plans, stormwater pollution prevention plans, field water quality sampling, technical specifications, bidding-phase support, and construction services.

Surveying Services for Natural Gas Lines, Washington County and Green County, Pennsylvania. Vista Gathering, LLC. Surveyor. Directed survey crew, stakeout pipeline centerline, stakeout limit of disturbance, survey road crossings, stream crossings and utility locations for permitting and construction. Michael Baker provided surveying services for new natural gas pipelines ranging in length from one mile to nine miles throughout Southwestern Pennsylvania. Services included routing; re-routing; preliminary topographic surveys locating obstructions, property evidence, proposed route as indicated by land agents, woodland, utility, road, stream, and railroad crossings; and tying of the resultant mapping into the state plane coordinate system and vertical datum by the use of OPUS to generate the alignment sheets. Michael Baker also provided construction stake-out surveys, including preliminary centerline for property owner review and constructability walk; final stakeout for construction, including right-of-way and LOD; development of as-builts; and downloading and processing of data for submittal to and upload to client-specific geo-referenced GIS software.

EDUCATION (Degree, Year, Specialization)A.S., 1972, Civil Engineering Technology

MEMBERSHIP IN PROFESSIONAL ORGANIZATIONS

Pennsylvania Society of Land Surveyors (PSLS), Allegheny Chapter

REGISTRATION (Type, Year, State)
Professional Land Surveyor, 1984, PA

Attachment "A"

13. PERSONAL HISTORY STATEMENT OF PRINCIPALS AND ASSOCIATES RESPONSIBLE FOR AML PROJECT DESIGN. (Furnish complete data but keep to essentials)

| NAME & TITLE (Last, First, Middle Int.) | YEARS OF EXPERIENCE | | |
|---|---------------------------------|---|--|
| Wiedemer, Stephen J., AICP | YEARS OF AML DESIGN EXPERIENCE: | YEARS OF AML RELATED DESIGN EXPERIENCE: | YEARS OF DOMESTIC WATERLINE DESIGN EXPERIENCE: |
| Environmental Planning Manager | 0 | 35 | 0 |

Brief Explanation of Responsibilities

Mr. Wiedemer specializes in environmental and transportation planning studies. He has been a leader through his coordination efforts with various levels of government, including federal, state, and local officials. He has prepared each class of National Environmental Policy Act (NEPA-1969) documentation (Class I—EIS; Class II—CE; and Class III-EA) for transportation planning projects in Pennsylvania and West Virginia. His NEPA experience includes Purpose and Needs Analyses, Alternative(s) Analyses, Re-evaluation of approved NEPA documents, down-scoping of NEPA documents, secondary and cumulative impact studies, land use/planning and Section 4(f)/6(f) Evaluations.

Public Private Partnership (P3)| Pennsylvania. Commonwealth of Pennsylvania. Environmental Compliance Manager. Pennsylvania Rapid Bridge Replacement Project. Responsible for entire program of 558 bridges throughout the Commonwealth of Pennsylvania. Mr. Wiedemer's duties for P3 RBRP environmental compliance for construction-related environmental issues/problems related to:

- NEPA Compliance.
- Section 106/Section 4(f) Resources.
- Chapter 105/Section 404 waterway permits.
- Waste management issues.
- Endangered species.
- Environmental Commitments and Mitigation Tracking Systems (ECMTS).
- Environmental Compliance Issues Overall project compliance with the Comprehensive Environmental Protection Plan; Cultural Resources Plan; and the Waste Management Plan.

Authority of Allegheny County, Maglev Project. Allegheny and Westmoreland Counties, PA. Project Manager. Environmental Group Leader for Environmental Impact Statement. Pennsylvania High-speed Maglev Project, Allegheny and Westmoreland Counties, PA. Responsible for Environmental services include leading the design consultant studies associated with natural, cultural, and socioeconomic resources, as well as the preparation of the NEPA environmental clearance document for this high-profile project.

S.R. 356, Section J10 Freeport Truck Climbing. PennDOT District 12-0. Environmental Project Manager. This project involved the upgrade/reconstruction of ~1 mile of S.R. 356 in Allegheny Township, Westmoreland County. In addition, an off-site wetland and stream mitigation site was designed in Ligonier Township, Westmoreland County. Tasks associated with the projects included preparation of Categorical Exclusion Evaluations, assistance with preparation of a PADEP Chapter 105 Waterway Encroachment permit application, and public meeting and agency coordination.

PA 980/ PA 0050, Intersection Improvement Project. Pennsylvania Department of Transportation (PennDOT), District 12-0. Environmental Project Manager. Managed this project which involved hazardous waste issues, natural resources, and a Categorical Exclusion Evaluation/Programmatic Section 4(f) Evaluation.

Multiple Projects, Agency and Public Coordination. Multiple Clients throughout PA: Mr. Wiedemer has conducted presentations at both Special Agency Coordination Meetings (SACM) and monthly Agency Coordination Meetings (ACM). Mr. Wiedemer has also participated in special workshops, agency field views (pre- permit application meetings), and one-on-one meetings with the agencies, including the U.S. Army Corps of Engineers (ACOE), Environmental Protection Agency (EPA), U.S. Fish and Wildlife Service (FWS), Pennsylvania Department of Environmental Resources (PADEP), Pennsylvania Game Commission (PGC), Pennsylvania Fish and Boat Commission (PFBC), and the Pennsylvania Historical and Museum Commission (PHMC-SHPO). He has also developed comprehensive public involvement programs including the preparation of project websites, newsletters, brochures, and public meeting materials and displays. He has been the lead presenter at public meetings and has conducted public officials' meetings prior to the public meetings.

EDUCATION (Degree, Year, Specialization)

B.S., 1986. Environmental Resource Management

MEMBERSHIP IN PROFESSIONAL ORGANIZATIONS

ASHE, Southwest PA Chapter Board of Directors | PA Planning Association Board of Directors | Adjunct Professor, Indiana University of Pennsylvania | PA Association of Environmental Professionals

REGISTRATION (Type, Year, State)

AICP, 2020, National | NHI NEPA and Transportation Decision Making, 2006, PA | VDOT NEPA Certification, 2021, VA

Attachment "A"

13. PERSONAL HISTORY STATEMENT OF PRINCIPALS AND ASSOCIATES RESPONSIBLE FOR AML PROJECT DESIGN. (Furnish complete data but keep to essentials)

| NAME & TITLE (Last, First, Middle Int.) | YEARS OF EXPERIENCE | | |
|---|---------------------------------|---|--|
| Gould, Andrew L. | YEARS OF AML DESIGN EXPERIENCE: | YEARS OF AML RELATED DESIGN EXPERIENCE: | YEARS OF DOMESTIC WATERLINE DESIGN EXPERIENCE: |
| NEPA Specialist | 0 | 24 | 0 |

Brief Explanation of Responsibilities

Mr. Gould serves as a NEPA Specialist in the Charleston, West Virginia office of Michael Baker. He offers experience in GPS and other remote sensing techniques as well as experience in environmental and NEPA processes. Mr. Gould's expertise also includes performing environmental and biological surveys including wetland delineation, stream determination, sediment studies, habitat assessments, cultural resource investigations, endangered species surveys, and GIS analyses. He is also experienced in the NEPA processes, including Section 404 of the Clean Water Act, Section 7 of the Endangered Species Act and Section 106 of the National Historic Preservation Act.

Appalachian Corridor H Environmental Impact Statement, Appalachian Highlands Region, Elkins, West Virginia. West Virginia Department of Transportation, Division of Highways. Environmental Associate. Responsible for the maintenance of ongoing environmental contracts with West Virginia Department of Transportation including endangered species surveys (including mist net surveying for Indiana Bat), stream and wetland survey and mitigation and document production of such projects. Field work included evaluation of Potential Roost (PRT) habitat and summer foraging habitat for the Indiana bat (Myotis sodalis) through field-based surveys on Corridor H Forman to Moorefield section, as well as the Bismarck to Forman Section. Participated in mist net live capture to assess regional bat populations in a 2-county region. Performed survey of vegetation type and ground coverage on reclamation areas along the Elkins to Kerens section, as well as the Moorefield to Michael Baker section of Corridor H. Also provided data analysis and summary report. Performed survey of stream sampling, sediment studies and biological barrier determinations. GPS surveying of tributary streams to Slip Hill Mill Run, near Parsons, WV. Michael Baker is preparing the tiered Corridor H Supplemental ElS study for the Appalachian Corridor H, a 100-mile proposed four-lane highway intended to provide access from Interstate 81 in Northwestern Virginia through the rugged, mountainous terrain of West Virginia's Appalachian Highlands Region. This consisted of a corridor-level study evaluation to determine the environmental and engineering constraints existing along 24 potential alternative corridors (Tier 1) and a follow-on Alignment Selection FEIS (Tier 2). Michael Baker is also providing advanced preliminary engineering on the preferred alignment. Following the 1996 Record of Decision, the WVDOT and FHWA were sued in Federal District and Appeals Courts by a coalition of 13 environmental groups. Michael Baker provided lawsuit support for legal counsel during

Apogee Coal Company - Guyan Surface Mine - Mining and Reclamation Plan Revision, Logan County, West Virginia. Arch of West Virginia, Inc. GIT Associate. Responsible for map production and technical assistance. Michael Baker reviewed the client's existing budgeted mine plan and submitted a revision to the permit for Apogee Coal Company's Guyan Surface Mine (WVDEP Permit No. S-5007-01) to develop a revised mining and reclamation plan designed to extend the disturbance limits and match the current budgeted mining sequence.

Catenary Coal Company - Samples Mine Extension - Valley Fill No. 5 Reauthorization, Boone County, West Virginia. Catenary Coal Company. Environmental Associate. Provided field based technical work for stream delineation and jurisdictional determination. Michael Baker utilized data from the existing SMCRA permit and previously completed studies provided by the client and conducted additional field studies to complete an IBR, AOC calculations, an Individual 404 Permit application, and an Environmental Information Document for the Catenary Coal Company's Samples Mine Extension.

West Virginia Mining Services Environmental Information Documents, Various Counties, West Virginia. Catenary Coal Company. Environmental Associate. Clerical duties focusing on production of EIS. Michael Baker analyzed and assessed data and studies that were completed for and included in SMCRA mine and individual water quality state 401 certification permit applications for numerous mining projects. From this information, a region-wide impact analysis was prepared to evaluate potential direct, secondary, and cumulative impacts as a result of the Proposed Action and the alternatives under consideration. Following completion of the analyses, publication of the Environmental Information Document, and Public Hearings (when required), the lead agency (U.S. Army Corps of Engineers, Huntington District) determined that the projects, with appropriate mitigation, would have no significant impact on the environment. Michael Baker then assisted the USACE in preparing the Finding of No Significant Impact (FONSI).

EDUCATION (Degree, Year, Specialization)B.A., 1996, Biology and Geography

MEMBERSHIP IN PROFESSIONAL ORGANIZATIONS

MEMBERSHIP IN PROFESSIONAL ORGANIZATIONS

REGISTRATION (Type, Year, State)

Wetland Delineator Certificate Program, 2004, WV

Attachment "A"

13. PERSONAL HISTORY STATEMENT OF PRINCIPALS AND ASSOCIATES RESPONSIBLE FOR AML PROJECT DESIGN. (Furnish complete data but keep to essentials)

| NAME & TITLE (Last, First, Middle Int.) | YEARS OF EXPERIENCE | | |
|---|---------------------------------|---|--|
| LaMont, Michael, J. | YEARS OF AML DESIGN EXPERIENCE: | YEARS OF AML RELATED DESIGN EXPERIENCE: | YEARS OF DOMESTIC WATERLINE DESIGN EXPERIENCE: |
| CADD Technical Specialist | 24 | 36 | 26 |

Brief Explanation of Responsibilities

Mr. LaMont is a designer with a background in pipelines, telecommunications, reclamation of abandoned mine lands including acid mine drainage abatement, earthwork, grading plans, stream channel restoration, sealing of mine portals and reclamation of coal refuse piles. While at Michael Baker, he has worked on many abandoned mine land reclamation and mine shaft site design and permitting projects. His site / civil qualifications also consist of parking lot layout and design, roadway geometry, right-of-way acquisition, drainage, storm sewer and sanitary sewer design.

Waitman Barbe Highwall #1, Monongalia County, West Virginia. West Virginia Division of Environmental Protection. Technical Specialist. Prepared construction plans, details, and cross-section sheets and earthwork balancing for the project, and highwall backfilling grading. Provided erosion and sedimentation control measures, site regrading, mine seals, and collection and diversion ditch alignments and profiles. Michael Baker's responsibilities included research of existing geological data and mining maps, review of water quality data, erosion and sedimentation controls, design of wet and buried mine seals with bat gates at suspected mine entries, backfilling of existing highwalls to stable configurations, site grading, upgrade of existing access roads, reclamation of onsite spoil and coal, culverts and channel, removal of non-hazardous trash and waste from the site, and revegetation of all disturbed areas. Additional responsibilities were for coordination of the check survey and drilling by sub-consultants and the preparation of the WV NPDES Stormwater Permit.

Collier Sportsman's Club Highwalls, Brooke County, West Virginia. West Virginia Division of Environmental Protection. Technical Specialist. Prepared construction plans, details, and cross-section sheets and earthwork balancing for the project, and highwall backfilling grading. Provided erosion and sedimentation control measures, site regrading, mine seals, and collection and diversion ditch alignments and profiles. Michael Baker's responsibilities included research of existing geological data and mining maps, review of water quality data, erosion and sedimentation controls, design of wet and buried mine seals with bat gates at suspected mine entries, backfilling of existing highwalls to stable configurations, site grading, upgrade of existing access roads, reclamation of onsite spoil and coal refuse, culverts and channel design, removal of non-hazardous trash and waste from the site, and revegetation of all disturbed areas. Additional responsibilities were for coordination of the Check survey and drilling by subconsultants and the preparation of the WV NPDES Stormwater Permit.

Professional Mapping and Design Services at the Bond Forfeited Permits of the Maurice Jennings Coal Company S-61-83 & S-53-78, Preston County, West Virginia. West Virginia Division of Environmental Protection. Technical Specialist. Responsibilities include Prepared construction plans and profiles, details, erosion and sediment control measures, collection and diversion channels, and revegetation.

Professional Mapping and Design Services at the Bond Forfeited Permits of the F&M Coal Company S-1044-87 & S-57-84, Preston County, West Virginia. West Virginia Division of Environmental Protection. Technical Specialist. Responsibilities include Prepared construction plans and profiles, details, erosion and sediment control measures, collection and diversion channels, mine seals and revegetation.

Maple Run Portals and Tipple, West Virginia. West Virginia Division of Environmental Protection. Technical Specialist. Prepared construction plan, profile, detail, and cross section sheets and earthwork balancing for the project, which included, site grading, mine seals, collection and diversion ditches, placement of soil cover, and revegetation.

Emoryville Mine Complex, West Virginia. West Virginia Division of Environmental Protection. Technical Specialist. Prepared construction plan, profile, detail, and cross section sheets and earthwork balancing for the project which included erosion and sedimentation control measures, site regrading, mine seals, collection and diversion ditches, removal of abandoned barges and coal refuse from the North Branch of the Monongahela River, placement of soil cover, and revegetation.

Watson Portal and Refuse Reclamation, West Virginia. West Virginia Division of Environmental Protection. Technical Specialist. Prepared construction plan, profile, detail, and cross section sheets and earthwork balancing for the project which included erosion and sedimentation control measures, site regrading, mine seals, collection and diversion ditches, removal of abandoned barges and coal refuse from the North Branch of the Monongahela River, placement of soil cover, and revegetation.

Mountain View Portals Mine Reclamation, Preston County, West Virginia. West Virginia Division of Environmental Protection. Technical Specialist. Prepared construction plan, profile, detail, and cross section sheets and earthwork balancing for the project which included erosion and sedimentation control measures, site regrading, mine seals, collection and diversion ditches, stream re-channelization, placement of soil cover on exposed refuse, and revegetation.

EDUCATION (Degree, Year, Specialization)

Certificate, 1986, Computer Aided Drafting and Design

MEMBERSHIP IN PROFESSIONAL ORGANIZATIONS - N/A

REGISTRATION (Type, Year, State) - N/A

Attachment "A"

13. PERSONAL HISTORY STATEMENT OF PRINCIPALS AND ASSOCIATES RESPONSIBLE FOR AML PROJECT DESIGN. (Furnish complete data but keep to essentials)

| NAME & TITLE (Last, First, Middle Int.) | YEARS OF EXPERIENCE | | |
|---|---------------------------------|---|--|
| Perdue, Matthew J. | YEARS OF AML DESIGN EXPERIENCE: | YEARS OF AML RELATED DESIGN EXPERIENCE: | YEARS OF DOMESTIC WATERLINE DESIGN EXPERIENCE: |
| CADD Technical Specialist | 26 | 26 | 11 |

Brief Explanation of Responsibilities

Mr. Perdue is a CAD Technician/Surveyor at Michael Baker and has worked in the WVDEP AML program for many years with Michael Baker and other consulting firms. Some of the specific projects for which he provided site design, surveying, plan and detail preparation include:

Elk Creek Portals, Logan County. Technical Specialist. This project included wet mine seals, dry mine seals, open channel design, site regrade and revegetation.

Delbarton (Curry) Landslide, Mingo County. Technical Specialist. This project included extensive site grading and drainage design, and a drilled pile retaining wall with concrete lagging.

Coal Hollow Refuse "A," Putnam County. Technical Specialist. Wet mine seals, dry mine seals, modified bat gates, open channel design, structure removal, site regrade and revegetation.

WVU Tech Drainage, Fayette County. Technical Specialist. Deep mine dewatering program, wet mine seals, bat gates, open channel design, site grading and revegetation.

Norton-Harding-Jimtown PSD Waterline Extensions, Randolph County. West Virginia Department of Environmental Protection. Technical Specialist. The assignment included the coordination of aerial photogrammetric mapping, geotechnical investigation, and the preparation of plans and specifications for planned extensions to three communities (Pumkintown, Mabie, and Green). The project consisted of approximately 30,000 feet of 6-inch and 8-inch PVC SDR 21 water pipe, one new 50 gpm booster pump station, one 100,000-gallon water storage tank, fire protection and other appurtenances.

Chief Logan State Park AMD, Logan County. Technical Specialist. Wet mine seals and open limestone channel design for the treatment acid mine drainage at numerous locations within the State Park.

WVDEP14176, Kanawha County. West Virginia Department of Environmental Protection. Technical Specialist. Wet mine seals, the installation of bat gates, open limestone channel design, culvert and structure design, structure removal and reclamation grading at four sites Marmet (Wells Drive), Cabin Creek (Stapler), East Bank (Garten), and the Mill Hollow Complex) in eastern Kanawha County.

WVDEP 14387, Harrison County. West Virginia Department of Environmental Protection. Technical Specialist. Wet mine seals, Dry mine seals, the installation of bat gates, open channel design, culvert design, sediment control design, structure removal and reclamation, grading and revegetation.

WVDEP 14439, McDowell County. West Virginia Department of Environmental Protection. Technical Specialist. Wet mine seals, open channel design, culvert design, underdrains, sediment control design, reclamation grading and revegetation.

WVDEP14800, Marion County. West Virginia Department of Environmental Protection. Technical Specialist. Drilling program development and the preparation of construction plans and specifications for the abatement of mine subsidence at four (4) sites in or near the City of Fairmont. The project "Fairmont Five Subsidence," included grout injection as well as surface depression regarding and minor drainage improvements.

EDUCATION (Degree, Year, Specialization)Certificate, 1996, CADD/Survey/Drafting

MEMBERSHIP IN PROFESSIONAL ORGANIZATIONS - N/A

REGISTRATION (Type, Year, State) - N/A

Attachment "A"

13. PERSONAL HISTORY STATEMENT OF PRINCIPALS AND ASSOCIATES RESPONSIBLE FOR AML PROJECT DESIGN. (Furnish complete data but keep to essentials)

NAME & TITLE (Last, First, Middle Int.)

YEARS OF EXPERIENCE

YEARS OF AML RELATED DESIGN
EXPERIENCE:
Planner

O

20

O

Brief Explanation of Responsibilities

Ms. Hicks has 23 years of experience in highway and multi-modal transportation planning. Her previous experience includes working as both a consultant with the State of West Virginia and North Carolina. She has led public involvement outreach efforts, right-of-way discussions, and property boundary research with municipalities across West Virginia, and coordinated the development of the West Virginia's Statewide Transportation System. Most recently she has led the on-call traffic counting program technical components for WVDOT, as well as being a key player for Michael Baker to process data received during pavement data collection and analysis.

WVDOT On-Call Statewide Traffic Count Program. WVDOT. Project Manager for two year on-call project for the West Virginia Department of Transportation, Planning Division, for the Statewide Traffic Counting Program. Services included Statewide traffic data collection for coverage counts program where the traffic data was collected for Districts 1, 4, 6, 7, 8 and 9. The traffic data include volume and classification counts. All traffic counts were collected and configured to measure direction traffic volume and classification. Where the count location is more than 2 through travel lanes, additional counters were placed to accurately collect traffic information. After the counts were collected, the counter data was downloaded, reviewed, converted to GeoCounts format, and uploaded through the GeoCounts interface.

West Virginia State Rail Plan. WVDOT. Project Planner for the preparation of a Passenger Rail Investment and Improvement Act of 2008 (PRIIA) compliant plan. This plan was a comprehensive look at West Virginia's rail freight and passenger systems. As part of the project plan visions and goals were developed by working with a steering committee which includes representatives from various agencies with a major vested interest in rail transportation and will include representation of all transportation modes, other agencies with major vested interest in transportation (WV Rail Authority, Metropolitan Planning Organizations (MPOs), private railroad companies, Amtrak, Regional Planning and Development Councils, etc.). The State Rail Plan is required for WV to be eligible for existing and prospective federal rail financial assistance. To ensure that the study was as comprehensive as possible and looked at issues that were important to transportation decision makers in West Virginia. Two rounds of eight public meetings were conducted during the plan development process.

West Virginia Statewide Bicycle Plan. WVDOT. Project Planner. Assisted with planning study to identify and finalize a system of designated, signed bicycle routes using West Virginia's highway system. A prime objective is to develop routes which would connect to other states, allowing expansion of the US Bicycle Route System and/or connecting WV cities and communities. As project planner completed analysis to identify potential statewide bike routes, assisted with development of PowerPoint and Handouts of technical data for public involvement.

West Virginia Multimodal Statewide Transportation Plan. WVDOT. Project Planner. Worked as project planner for the preparation of an integrated, fiscally- constrained, multimodal statewide transportation plan for the state. The work consisted of preparation of a transportation plan that identifies and recommends policies, strategies, and projects to address multimodal transportation needs in West Virginia through a 25-year planning horizon. The plan was developed in coordination with each of the modal agencies within WVDOT. The plan identifies and analyzes opportunities for intermodal connections among the various modes and prioritizes and recommends those which were determined to be feasible. A financial plan was also prepared, as well as recommendations for monitoring, updating, and revising the plan on a continuing basis. Developed the public involvement PowerPoint presentation as well as board and hands out. Assisted in writing various sections of the final report and coordinated closely with WVDOT throughout the process of developing the plan.

B.S., 2019, Business Administration

MEMBERSHIP IN PROFESSIONAL ORGANIZATIONS

REGISTRATION (Type, Year, State)

N/A

Attachment "A"

13. PERSONAL HISTORY STATEMENT OF PRINCIPALS AND ASSOCIATES RESPONSIBLE FOR AML PROJECT DESIGN. (Furnish complete data but keep to essentials NAME & TITLE (Last, First, Middle Int.) YEARS OF EXPERIENCE YEARS OF AML DESIGN EXPERIENCE: YEARS OF DOMESTIC WATERLINE DESIGN YEARS OF AML RELATED DESIGN Cragle, Jeffrey M. **EXPERIENCE: EXPERIENCE: GIS Associate** 0 0

Brief Explanation of Responsibilities

Mr. Craqle has experience in map production and design for a variety of projects throughout West Virginia and nationally. As a GIS associate, he has been part of the WVDOT Pavement Collection and Analysis team. His previous experience includes being project lead for numerous transportation projects creating maps and supporting documents for archeological and historic background studies, including NEPA and Section 106 documents. Other GIS experience includes utility design, digital data migration, and land use modeling for suitability modeling.

Pavement Collection and Analysis. WVDOT. GIS Associate. Michael Baker performed pavement inventory and analysis services in support of the West Virginia Department of Transportation's (WVDOT) Highway Performance Monitoring System (HPMS) to report pavement conditions of off-state National Highway System (NHS) segments. Inventory was performed using our mobile data collection vehicle. which leverages the LCMS, mobile LiDAR and spherical 360-degree camera. Pavement data was processed to provide International Roughness Index (IRI), rutting, faulting and crack percentages in accordance with HPMS reporting guidelines. Processed data was aligned with WVDOT's standardized Linear Reference System (LRS) and HPMS network. Inventory data was combined with WVDOT's on-state pavement data inventory.

Coalfields Redevelopment Authority Landuse Suitability Study, Various Locations in West Virginia, GIS Associate, Prepared land use models and suitability studies for the potential redevelopment of abandoned coal mines in West Virginia.

Piney Woods Archeological Survey Investigation, Texas. USACE. GIS Associate. Project lead responsible for the preparation of all map documents required for archeological survey investigation of the Piney Woods area of Texas. The work consisted of the creation of survey maps referencing existing historic and archeological resources for the field crew. Preparation of post-survey maps and figures for inclusion in final report identifying surveyed locations and artifact finds.

Boeing Starliner Archeological Background Study, California. United States Air Force. GIS Analyst. This study for the proposed Boeing Starliner launch facility in California. Jeff served as lead GIS analyst. and prepared site survey maps in coordination with the USAF and staff archeologists.

Various Transportation Projects, Cultural and Historic Background Studies, Multiple Locations. TXDOT. GIS Associate. Responsible for the preparation of all maps, GIS, and GPS data related to the historic and archeological background surveys for TXDOT transportation projects throughout Texas to meet NEPA and Section 106 requirements. Process and convert data for use in ArcGIS including: DGN, KMZ, PDF, and other file formats.

Verizon FIOS and 5G Design and Construction, Austin Market Texas, Verizon. Lead GIS Design Engineer for Verizon's FIOS and 5G construction project in the Austin, TX market. Jeff was responsible for coordinating daily tasks to the GIS team to meet production deadlines. Prepare documentation for monthly accounting and project status updates. Use ArcGIS and 3GIS to design fiberoptic network to Verizon's design specifications.

Metropolitan Utility District Data Migration Project, Nebraska. GIS Analyst. Performed digital data migration of the Gas and Water Utility system from a paper map system to an enterprise GIS map network. Performed quality control checks and data clean-up including topology checks using Data Reviewer, and network connectivity with Utility Network.

EDUCATION (Degree, Year, Specialization)

B.C.E., 2009. Civil and Environmental

MEMBERSHIP IN PROFESSIONAL ORGANIZATIONS

American Society of Civil Engineers (ASCE) | Chi Epsilon, The National Civil Engineering Honor

REGISTRATION (Type, Year, State) Professional Engineer, 2014, PA

Attachment "A"

| 13. PERSONAL HISTORY STATEMENT OF PRINCIPALS AND ASSOCIATES RESPONSIBLE FOR AML PROJECT DESIGN. (Furnish complete data but keep to essentials) | | | | |
|--|---|---------------------|--|--|
| NAME & TITLE (Last, First, Middle Int.) | | YEARS OF EXPERIENCE | | |
| Madey, Gary L., P.E. | | | YEARS OF DOMESTIC WATERLINE DESIGN EXPERIENCE: | |
| Construction Services Manager | 2 | 31 | 0 | |

Brief Explanation of Responsibilities

Throughout his 30-year career, Mr. Madey has worked throughout Pennsylvania and surrounding states. Currently, he is the CM Department Manager and Associate Vice President, who oversees all transportation related projects and pursuits that includes all facets of construction management, oversight, and inspection for PennDOT, the Pennsylvania Turnpike Commission, Transit Agencies, and private clients. His role as Department Manager includes project management, constructability, scheduling, estimating, quality assurance, ADA compliance, claims mitigation, construction operations policies and procedures, specification development, change orders, facilities construction, partnering facilitation, training, and business development for both transportation and vertical clients.

MGW Runway Extension, Morgantown Municipal Airport (MGW), Morgantown, West Virginia. City of Morgantown. Technical Manager. Provides constructability and coordination and cost estimating during design. Michael Baker provided design services for a 1,000-foot extension of Runway 13-31 at Morgantown Municipal Airport (MGW). Signification fill, some areas in excess of 100 feet, was required due to the surrounding terrain. Funding constraints require that this project be divided into multiple bid packages. Responsibilities on this project included overseeing the design of the overall program and designing the grades required for a fully compliant runway, runway safety area, and embankment to FAA and local requirements. Michael Baker coordinated with internal and external team members to incorporate geotechnical requirements, local design criteria, airfield electrical coordination, and stormwater requirements. Design elements had to consider source of embankment material from airport borrow site and/or off-site sources, existing coal seams that would be encountered, and existing stormwater detention that would need demolished.

E03909 D10 CM Open End. Pennsylvania Department of Transportation, Central Office. Project Manager. Responsible for assisting PennDOT's Office of Chief Counsel and PennDOT's District 10 with preparing the defense of a \$5.9 million contractor claim. Provided technical guidance and opinion on the merits of the claim. Assisted with the preparation for depositions and expert witness reports. Responsible for analyzing and defending all aspects of claim and design error including coordination of support services for claim review, reviewing and analyzing claim and department records for validity and merit, providing opinion on merits of the claim, conducting and facilitating claim review meetings with attorneys, PennDOT, and consultant designers, assisting in preparation of the defense of the claim working with assigned counsel, testifying at the board of claims if needed for construction related items, assisting PennDOT with review of bid documents to determine if a design error was committed and if so assisting department in recouping costs from consultant designer.

S.R. 0028 Thompson Run Bridge Final Design, Jefferson County, Pennsylvania. Pennsylvania Department of Transportation, District 10-0. Operations Manager. Performed constructability reviews and coordinated the cost estimate and schedule development. Michael Baker provided final design, cultural resources coordination, and Section 4(f) recordation services for replacement of the bridge carrying S.R. 0028 over Thompson Run, located in Clover Township, approximately 5 miles southwest of Brookville. The existing single-span reinforced concrete slab bridge carrying S.R. 0028 over Thompson Run is structurally deficient. The purpose of this project is to correct these identified deficiencies and safety concerns. The proposed structure will be a single-cell precast reinforced concrete box culvert with precast end sections. Additionally, two buildings to be demolished are historic, with one (Joseph Knapp Hotel) deemed eligible for listing on the National Register of Historic Places (NRHP), thereby requiring Section 4(f) analysis and mitigation. Michael Baker produced 3D renderings/recordation of the Joseph Knapp Hotel structure to serve as the principal mitigation product.

I-80 North Fork Bridges Preliminary Engineering, Brookville Borough and, Pine Creek Township, Jefferson County, Pennsylvania. Pennsylvania Department of Transportation, District 10-0. Technical Manager. Performed constructability reviews of design plans, schedule, and cost estimate. Michael Baker provided preliminary engineering services for two bridges carrying I-80, Section 550 Westbound and Eastbound over North Fork Redbank Creek and Water Plant Road in Brookville Borough and Pine Creek Township, Jefferson County, Pennsylvania. Tasks included project management, surveys, public involvement, wetland and water studies, environmental assessment, noise analysis, archaeology, Level 2 CE, Section 4(f) evaluations, value engineering, cross sections, typical sections, design field review, right-of-way, subsurface utility engineering, constructability review coordination, maintenance and protection of traffic, pavement design, drainage design, preliminary geotechnical engineering report, stormwater management design, erosion and sediment control, waterway permits, hydrologic and hydraulic report, and preliminary type, size, and location.

EDUCATION (Degree, Year, Specialization)

B.S., 1991, Civil Engineering

MEMBERSHIP IN PROFESSIONAL ORGANIZATIONS

REGISTRATION (Type, Year, State)
Professional Engineer: 1997, PA

Attachment "A"

| 13. PERSONAL HISTORY STATEMENT OF PRINCIPALS AND ASSOCIATES RESPONSIBLE FOR AML PROJECT DESIGN. (Furnish complete data but keep to essentials) | | | | | |
|--|---------------------------------|---|--|--|--|
| NAME & TITLE (Last, First, Middle Int.) | YEARS OF EXPERIENCE | | | | |
| Shovlin, Savanmaly (Molly) | YEARS OF AML DESIGN EXPERIENCE: | YEARS OF AML RELATED DESIGN EXPERIENCE: | YEARS OF DOMESTIC WATERLINE DESIGN EXPERIENCE: | | |
| Construction Services Technical Manager | 0 | 23 | 0 | | |

Brief Explanation of Responsibilities

Ms. Shovlin is a senior construction professional with more than two decades of experience involved in stakeholder and client relationship development. She also brings an understanding of the technical aspects of the business, including construction challenges and strategies. Ms. Shovlin has worked on numerous consulting projects involving delay claims, cost claims, estimating property damage, and other construction related disputes. Her experience includes corporate document control management, P6 scheduling, traffic coordination, estimating, and small/disadvantaged business participation management. She has worked on several large, complex Design-Build and bid-build projects in the public and private sectors. Her work has spanned both the east and west coast regions of the United States.

Design and Construction Management Master Services Contract, Southwestern, Pennsylvania. Duquesne Light Company. Construction Manager. Responsible for construction advisory services, value engineering, project phasing, communication and collaboration with design, assisting the client manager with design changes, scheduling, budgeting and cost projections, scope development, making recommendations concerning project conflicts, managing inspection staff, attending subcontractors and coordination meetings, and preparing minutes and project work orders. Michael Baker is providing architectural and engineering services under a three-year master services agreement for design, preconstruction, bid phase, construction management, and other services for the renovation or improvements to the company's facilities and for major capital projects and programs. Michael Baker's services include project management, architectural and engineering design, design management and design reviews, cost estimates, construction sequencing, bidding-phase support, and construction management and inspection.

PennDOT Greene County Maintenance Building Design, Greene County, Pennsylvania. Pennsylvania Department of Transportation, Central Office. Construction Manager. Responsible for providing preconstruction advisory on project approach of a pre-fab building, reviewed CPM schedule, research and development of feasibility study, and making recommendations concerning project conflicts. Michael Baker provided architectural and engineering design services for the emergency replacement of the Pennsylvania Department of Transportation's (PennDOT) Greene County Maintenance Building. The previous building was lost to a fire in 2019, requiring a replacement design in a six-month timeframe. For the project, Michael Baker performed numerous engineering services in compliance with PennDOT requirements, including civil, architectural, structural, mechanical, and fire protection engineering, along with interior and telecommunications design, cost estimating, and construction phase services.

Bellevue Design-Build Project, Bellevue, Washington. Washington DOT. Construction Manager. Managed the thousand-line cost loaded Primavera schedule for the \$126 million I-405 South Bellevue Design-Build Project; manager responsible for updating Critical Path Method (CPM) logic and preparing monthly payment requests; prepared comprehensive cash flow diagrams forecasting cost and revenue for the duration of the project. Resulted in project staying significantly cash positive throughout the duration.

King County West Point Wastewater Treatment, Seattle, Washington. King County. Construction Manager. Provided site monitoring for sewage flood damages repairs. Damage assessment, ROM and cost estimate development. Invoices, contracts, T&M sheets and document review, claim support and analysis.

Discovery Clean Water Alliance Salmon Creek Treatment Plant, Vancouver, Washington. Construction Manager. Retained to inspect and provide estimate for damages to waste treatment plant due to overflow of sludge blend tank. Monitored and reviewed repairs completed.

Newport County MUD, Crosby, Texas. *Newport County.* Construction Inspection Manager. Hurricane Harvey site inspections at multiple Municipal Utility District locations including waste treatment plant and pump stations. Retained to assess damages and provide cost estimates.

| EDUCATION (Degree, Year, Specialization) N/A | |
|---|--------------------------------------|
| MEMBERSHIP IN PROFESSIONAL ORGANIZATIONS ACEC-Pennsylvania, CMAA, NAWIC | REGISTRATION (Type, Year, State) N/A |

Attachment "A"

13. PERSONAL HISTORY STATEMENT OF PRINCIPALS AND ASSOCIATES RESPONSIBLE FOR AML PROJECT DESIGN. (Furnish complete data but keep to essentials)

NAME & TITLE (Last, First, Middle Int.)

Baker, Brian P., P.E.
Civil Engineer

3

PERSONAL HISTORY STATEMENT OF PRINCIPALS AND ASSOCIATES RESPONSIBLE FOR AML PROJECT DESIGN. (Furnish complete data but keep to essentials)

YEARS OF EXPERIENCE

YEARS OF AML DESIGN EXPERIENCE:

EXPERIENCE:

7

7

Brief Explanation of Responsibilities

Mr. Baker has been working in the site/civil group as an engineering associate and civil engineer since the Fall of 2009. He has worked on several housing development projects in the Pittsburgh area where he assisted in the grading, drainage, erosion and sedimentation control, and stormwater management features of the site. He started working on facility projects in 2011, designing Erosion and Sedimentation Control Plans, Post-Construction Stormwater Management Plans, and Stormwater Pollution Prevention Plans for various ARCs. He has also helped obtain various permits from the EPA and several different State Departments of Environmental Protection.

Master Services Agreement - Surveying Services for Gathering Lines, Northern, Western, and Central Pennsylvania; and, Ohio. Confidential Client. Civil Engineer. Responsibilities included developing a watershed model to determine the effects of gas industry developments within a watershed. This included using the ArcGIS, HECRAS, and HECHMS programs to assist in making maps and performing calculations. This included dividing the watershed into smaller watersheds and finding a land use and soil condition for the entire area. This was completed for both a "past" condition, which basically modeled the system before any developments took place, and a "present" condition which included future industry developments within the watershed. This also included modeling the effects of existing stormwater facilities at specific well pads within the watershed and taking into account the designed ponds outflows. Multiple maps were created and highlighted specific areas of concentrated development and the effects these areas had on areas directly downstream, as well as a whole for the watershed. A summary report was written as well to describe and explain all of the findings of the modeling and calculations. Michael Baker has been performing preconstruction surveys, preparing alignment sheets, performing construction staking, and conducting as-built surveys of over 100 miles of midstream pipelines. Michael Baker initially performs route staking and concentrates on property evidence, environmentally sensitive areas, tree clearing, stream crossings, and other design impacts to support permitting and constructibility issues. Upon routing stakeout and constructibility walk, final preconstruction surveys are performed and alignment sheets displaying a plan and profile of the pipeline are prepared. Michael Baker provides staking of proposed pipeline, limits of disturbance (LOD), and additional temporary work spaces (ATWS) prior to construction and performs in-ditch as-built surveys during construction. Final as-built alignment sheets

Design and Construction Management Master Services Contract, Southwestern Pennsylvania. Duquesne Light Company. Civil Engineer. Responsibilities included going on site because of Stormwater Drainage and Erosion Control Issues. Developed a plan to prevent further erosion from occurring by directing water around the site to an existing drainage ditch. Tasks included mapping of drainage area, calculating stormwater draining towards site, and developing a grading and stormwater management plan to better control stormwater on site. Michael Baker is providing architectural and engineering services under a three-year master services agreement for design, preconstruction, bid phase, construction management, and other services for the renovation or improvements to the company's facilities and for major capital projects and programs. Michael Baker's services include project management, architectural and engineering design, design management and design reviews, cost estimates, construction sequencing, bidding-phase support, and construction management and inspection.

Runway Extension and Environmental Assessment, Morgantown Municipal Airport (MGW), Morgantown, West Virginia. Morgantown Municipal Airport. Civil Engineer. Responsible for stormwater management and erosion and sedimentation control design. This included stormwater detention basin design, stormwater pipe system design, and swales and channel deisgn for stormwater conveyance. Steep slopes are a limiting factor and multiple ponds will be necessary to control and safely route the large amount of runoff the runway extension will produce. This also included modeling the affects the proposed flows will have on areas downstream of the airport runway extension and limiting the disturbances surrounding residents will notice. An existing stream will be relocated and routed through a large diameter pipe as part of the project. Michael Baker is developing an environmental assessment and runway extension design for the Morgantown Municipal Airport. Michael Baker also performed a benefit-cost analysis, which included a runway justification study for the runway extension. The environmental assessment is being developed in accordance with the National Environmental Policy Act of 1969 (NEPA); Federal Aviation Administration (FAA) Order 1050.F; Environmental Impacts: Policies and Procedures; and FAA Order 5050.4b, NEPA Implementing Instructions for Airport Actions. The runway extension design is being developed in accordance with all applicable FAA advisory circulars.

Apache Civil Infrastructure. Baker AECOM JV. Civil Engineer. Responsibilities included developing a stormwater management plan for an airfield in Qatar. This included the design of a dozen evaporation ponds on site because conveyance of stormwater was a not a viable solution due to site restrictions. Tasks included stormwater calculations of rate and runoff, designing stormwater pipe conveyance systems, and helping with grading and drainage on site, utility layouts, and detail sheets. Responsibilities also included attending project design meetings.

EDUCATION (Degree, Year, Specialization)

B.C.E., 2009, Civil and Environmental

MEMBERSHIP IN PROFESSIONAL ORGANIZATIONS

American Society of Civil Engineers (ASCE) | Chi Epsilon, The National Civil Engineering Honor Society

REGISTRATION (Type, Year, State)

Professional Engineer, 2014, PA

Attachment "A"

13. PERSONAL HISTORY STATEMENT OF PRINCIPALS AND ASSOCIATES RESPONSIBLE FOR AML PROJECT DESIGN. (Furnish complete data but keep to essentials)

NAME & TITLE (Last, First, Middle Int.)

Kudritz, Joseph L., P.E.
Civil Engineer

4

13

VEARS OF AML DESIGN EXPERIENCE:
EXPERIENCE:

13

0

Brief Explanation of Responsibilities

Mr. Kudritz is a Civil Engineer with experience involving water and wastewater collection including water and wastewater hydraulic studies, sewer and force main alignments, constructing pump station operation and maintenance manuals, and cost estimation. Much of his background involves hydraulic and hydrologic studies and models, creating water elevation profiles, and working with topographic maps.

Simpson Creek Highwall, Tipple, and Portals Reclamation, Barbour County, West Virginia. West Virginia Department of Environmental Protection. Civil Associate. Performed hydrologic and hydraulic analysis for several unnamed streams. Tasks on the projects included: sizing the channels, sizing the grouted rock protection, and developing peak flow rates based on the contributing drainage area. Michael Baker provided engineering services for the mine reclamation of the Simpson Creek Highwall, Tipple, and Portals. Michael Baker's services included site reconnaissance; records review; surveying; subsurface investigation; water sampling and laboratory testing; engineering analysis and design; preparation of construction plans, specifications, and cost estimate; permitting; bidding-phase support; and construction monitoring.

Freeport Mine - PH I - Preparation of 6 Design Build RFP Packages and 1 Site Design -Bid Build Bid Package. Freeport Mining. Civil Associate. Responsibilities included overseeing the drainage aspects on the entire site. Specific duties included, sizing the collection channels and the required erosion protection lining, sizing the necessary sediment traps, and coordinating the channel designs with those responsible for grading the proposed channels.

E02313 - WO 2 SR 519-138 FD. Pennsylvania Department of Transportation, Central Office. Civil Associate. Responsible for preparing the post construction stormwater management report and plans to be submitted with the NPDES Permit. Also responsible for specifying the required BMP stormwater controls and designing the stormwater detention basins at the site. j

Open End Agreement, District 12 - General Design Open End. Pennsylvania Department of Transportation, Central Office. Civil Associate. Responsible for preparing the post construction stormwater management report and plans to be submitted with the NPDES Permit. Also responsible for specifying the required BMP stormwater controls and designing the stormwater detention basins at the site.

Engineering Services for Enhancement of the Presidential Emergency Radio Transmission Facilities, Nationwide. U.S. Army Corps of Engineers, Omaha District. Civil Associate. Performed all necessary calculations for the stormwater management controls used for the site. Prepared the stormwater management report for the project. Under a design-build relationship with a constructor, Michael Baker conducted site evaluations, designed prototype structures for transmitters and generators, and prepared site designs at 35 locations to upgrade the presidential radio broadcast system. The modular facilities were designed to backup AM and FM transmissions during emergencies and withstand electromagnetic pulses, high winds, and other disasters. Michael Baker's services included mechanical and electrical system design, generator and fuel storage system specifications, preparation of environmental surveys, adapting the prototype designs to individual site conditions, and construction management services during installation.

1971- 2013, Municipal Engineering Services, Koppel, Pennsylvania. Koppel, Borough of. Civil Associate. Responsible for determining the size and location of storm drains. From 1971 through 2013, Michael Baker served as the municipal engineer for the borough, providing annual on-call engineering services. Michael Baker's tasks ranged from planning and design through construction inspection to support the daily operations of the borough.

EDUCATION (Degree, Year, Specialization)

Graduate Studies, Water Resources & Environmental Engineering | B.S., 2007, Civil Engineering

MEMBERSHIP IN PROFESSIONAL ORGANIZATIONS

Engineers Without Borders (EWB), Pittsburgh Professional Chapter

REGISTRATION (Type, Year, State)

Professional Engineer: 2013, PA | ESRI Certification in ArcGIS 9.2, 2009, PA | AutoCAD Certification, 2008, PA

Attachment "A"

| 13. PERSONAL HISTORY STATEMENT OF PRINCIPALS AND ASSOCIATES RESPONSIBLE FOR AML PROJECT DESIGN. (Furnish complete data but keep to essentials) | | | | |
|--|---------------------|---|--|--|
| NAME & TITLE (Last, First, Middle Int.) | YEARS OF EXPERIENCE | | | |
| Hlebiczki, William, J., P.E. | | | YEARS OF DOMESTIC WATERLINE DESIGN EXPERIENCE: | |
| Civil Engineer | 6 | 6 | 0 | |

Brief Explanation of Responsibilities

Mr. Hlebiczki is a Civil Engineer with a background in water resources engineering and site development. His experience includes stormwater management design, environmental permitting, site development plans, erosion and sediment control plans, and Dam Construction Inspection.

Mountain View Portals Mine Reclamation, Preston County, West Virginia. West Virginia Department of Environmental Protection. Civil Associate. Responsibilities include sampling water and acid-base accounting soil sampling, setting up drawings for drawing package, and designing toe of slope channels and collection channels. My experience using AutoCAD Civil 3D were helpful in designing the channels and setting up the plans. Michael Baker provided engineering services for the reclamation of the Mountain View Portals abandoned coal mine site. Michael Baker's services included site investigation; field survey; subsurface investigation; water quality and soil sampling and analysis; conceptual, preliminary, and final design; stream restoration; permitting; environmental investigations; bidding-phase support; and construction monitoring.

Mapping and Design Services for Special Mine Reclamation Permits, Preston County, West Virginia. West Virginia Department of Environmental Protection. Civil Associate. Responsible for drainage calculations for the channels, sampling acid mine drainage, doing a bathymetric test of the ponds onsite, and making some of the sheets for the drawing package. Some of these sheets included building floor plans, site plans, and profiles/cross sections of the site and the ponds. The tools that were used included Hydraflow Hydrographs and AutoCAD Civil 3D, Boat with Sonar, and mapping. Michael Baker is providing engineering and mapping services to meet the requirements of special mine reclamation permits. Michael Baker's services include data collection and analysis, aerial mapping verification, supplemental field and bathymetric pond surveying, bench-scale treatability testing, acid-base accounting testing, engineering design and analysis, preparation of construction plans and specifications and stormwater pollution prevention plans; cost estimates, bidding-phase support; and construction services.

Summersville Five Block Mine Reclamation, Nicholas County, West Virginia. WVDEP - Office of AML&R. Civil Associate. Responsibilities included setting up sheets for drawing package, making cross sections and profiles of the site and ponds, revising the site as conceptual changes were made, and storm water calculations, which included setting up drainage areas and designing diversion channels. I was able to stay with the project and quickly carry through the many aspects of the project that were affected by the changes that were made throughout the project. Tools used for this job included AutoCAD Civil 3D and its extension Hydraflow Hydrographs.

Maurice Jennings Coal Company Site, Preston, West Virginia. West Virginia Department of Environmental Protection. Civil Associate. Responsible for creating and revising drawing for submission to the WVDEP, as well as sampling the acid mine discharge water on the site. The tools used included mapping and AutoCAD Civil 3D. Michael Baker is providing engineering services for the special reclamation of Maurice Jennings Coal Company mining permits; S-61-83 and S-53-78. The project area consists of previously reclaimed highwalls, treatment ponds, and several acid mine drainage (AMD) seeps at the site of an abandoned strip mine. Michael Baker's services include aerial mapping, site reconnaissance, permit research and review, surveying, bench-scale treatability studies, AMD conveyance, AMD treatment, preparation of reclamation and treatment plans, stormwater pollution prevention plans, field water quality sampling, technical specifications, bidding-phase support, construction services, and right-of-way support.

Masteller Coal Company Site, Mineral, West Virginia. West Virginia Department of Environmental Protection. Civil Associate. Responsible for delineating drainage areas, channel design, culvert design, sampling acid mine drainage, specification modifications, and mapping. The tools used for this project included AutoCAD Civil 3D, Hydraflow Hydrographs, and Hydraflow Express. Michael Baker is providing engineering services for special reclamation of Masteller Coal Company mining permits; S-10-85 and S-125-82. The project area consists of previously reclaimed highwalls, treatment ponds, and several acid mine drainage (AMD) seeps. Michael Baker's services include site reconnaissance, permit research and review, aerial mapping, surveying, bench-scale treatability studies, AMD conveyance, AMD treatment, preparation of reclamation and treatment plans, stormwater pollution prevention plans, field water quality sampling, technical specifications, bidding-phase support, and construction services.

EDUCATION (Degree, Year, Specialization)
B.S.E., 2015, Civil Engineering
MEMBERSHIP IN PROFESSIONAL ORGANIZATIONS
N/A

REGISTRATION (Type, Year, State)
Professional Engineer, 2019, OH

Attachment "A"

13. PERSONAL HISTORY STATEMENT OF PRINCIPALS AND ASSOCIATES RESPONSIBLE FOR AML PROJECT DESIGN. (Furnish complete data but keep to essentials) NAME & TITLE (Last, First, Middle Int.)

YEARS OF EXPERIENCE

Hollern, Andrew P., P.E. **Civil Engineer**

YEARS OF AML DESIGN EXPERIENCE:

YEARS OF AML RELATED DESIGN **EXPERIENCE:**

6

YEARS OF DOMESTIC WATERLINE DESIGN

EXPERIENCE:

3

Brief Explanation of Responsibilities

Throughout his career, Mr. Hollern gained a lot of experience in stormwater management design across a diverse background of client settings. This includes post construction stormwater BMPs for natural gas clients, storm-water drainage systems for local municipalities, floodplain/floodway modeling and delineation for commercial development, and bridge hydraulic modeling for local government. This has made him adept in learning modeling software and understanding storm-water management concepts. Alongside his design/modeling background, Mr. Hollern has experience in permit development for PADEP Chapter 105, Chapter 106, as well as ESCGP-3 and WMGR-123 permits for natural gas clients.

PennEnergy MSA 2019. PennEnergy Resources, LLC. Civil Associate. Responsibilities included W58 Well Pad site design, grading, storm water management, site plans, and ESCGP-3 permit package. As the project progressed the site layout had to change multiple times due to constraints such as landowner agreements and geotechnical issues. This lead to major adjustments in well pad locations, access roads, and storm water facilities. Responsible for making all necessary adjustments, grading and balancing the site and erosion control design. The ESCGP-3 package entailed wet pond and storm water management design as well as erosion and sediment control facilities including a sediment basin design. Program used for hydrologic analysis was HydroCAD. Also responsible for B22 Well Pad ESCGP-3 major modification for expansion of well pad and removal of gravel area in the post-construction condition. This required an expansion of an existing wet pond as well as reconfigured hydrology calculations for the site. Additionally, responsible for the developing the major modification permit package.

P-199 Aircraft Maintenance Hangar MCAS CHPT, Marine Corps Air Station Cherry Point, Havelock, North Carolina. NAVFAC Mid-Atlantic. Civil Associate. Responsible for updating site and utility layouts for the P-199 Hangar Facility to facilitate revised sidewalk layouts and wash rack relocation. Michael Baker provided design management and all engineering and interior design services for a 150,003square-foot, two-story two-squadron module Type I aircraft maintenance hangar for the F-35B Lightning aircraft at MCAS Cherry Point. Work included design management; site civil; landscape architecture; interior design; structural, mechanical, electrical, and plumbing systems; telecommunication and security system design; fire protection system and life safety analysis; and anti-terrorism/force protection compliance. The hangar included an AFFF system and preconditioned air systems for the F35 airframe. The design-build project complies with UFC 1-200-02 High Performance and Sustainable Building Requirements with third-party certification for GBCI Guiding Principles Assessment. The facility combines high bay space for 12 aircraft support shops, administration space, and secure spaces designed in accordance with ICD 705. The adjacent apron was designed to accommodate 21 aircraft shelters and all associated apron infrastructure for aircraft kiosks. The project included the design of a 4,420-square-foot paraloft facility for parachute packing and storage/repair of ancillary aviation equipment.

Fifth & Dinwiddie Design Services. Fifth and Dinwiddie Partners, LLC. Civil Associate. Responsibilities included storm water management calculations, layout and design. Programs used for hydraulic and hydrology calculations were Hydraflow Hydragraphs as well as Hydraflow Storm Sewers extensions to AutoCAD. Also, aided in the development of site design and plan sheets for construction and permitting purposes. Responsible for developing permit packages such as the NPDES permits, and submissions to the City of Pittsburgh such as Pittsburgh Sewer and Water Authority, Department of Public Works, as well as other Pittsburgh agencies.

CNSL PA CMC100438. Confidential Client. Civil Associate. Responsibilities included hydrologic and hydraulic calculations for designing channels and culverts. Programs that were used were Hydraflow Hydrographs, and Hydraflow Express. Channel lining calculations were also done using PADEP standard worksheets, rip rap sizing was calculated using Bentley Flowmaster.

EDUCATION (Degree, Year, Specialization)

B.S., 2016, Environmental Engineering

MEMBERSHIP IN PROFESSIONAL ORGANIZATIONS

REGISTRATION (Type, Year, State)

Professional Engineer, 2021, Pennsylvania

HYDROLOGY

SEDCAD4 – Storm Routing through Detention Structures, Channel Design and Riprap Sizing.

TR20 - Project Formulation - Hydrology by SCS

TR55 – Urban Hydrology for Small Watersheds by SCS

HAESTADS POND2 – Storm Routing through Detention Structures

HEC1 – Flood Hydrograph Package by U.S.A.C.O.E.

HAESTADS QTRSS – Urban Hydrology for Watersheds

Hydraflow Hydrographs - Storm Routing Model

HYDRAULICS – OPEN CHANNEL AND CULVERT

HEC RAS - River Analysis System/Flood Plain Analysis/Water Surface Profile

HEC2 - Water Surface Profiles by U.S.A.C.O.E.

HY8 - Culvert Analysis by FHWA

FLOWMASTER - Channel and Pipeline Hydraulics by HAESTAD, Inc.

Hydraflow Express – Culverts, Channels, Inlets, and Weir Hydraulics

WSPRO88 (HY7) - Water surface profiles, open channel, stream crossings by USGS

PIPELINE HYDRAULICS

WATERCAD – Water Distribution System Modeling

KYPIPE2 – Water Distribution System Modeling

CYBERNET - Water Distribution System Modeling

Hydraflow Storm Sewer – Stormwater Conveyance System Modeling

UNET - pipeline hydraulics

ENVIRONMENTAL

WET 2.0

HEP

PAMHEP

AMDTreat v5.0.2 Plus

GEOTECHNICAL

Log Draft 5

gINT V8.3

FB-Multi-Pier Version 4.16

FIT Version 8.2

UniSettle, Version 3

DARwin 3.1

Midas GTS

GROUP Version 6

FE Flow 5.3

EMBANK

SPW 911

ProSheet

CRSP

DRIVEN

PASTABL6

RSS

HELP

SURFER

SlopeInc

PCASE 2.09.01

CPET-IT

FOSSA

MSEW

DAMBRK

DRAFTING AND SITE DESIGN

AutoCAD – Civil 3D for Earthwork, Survey, Quantity, Calculations, Terrain Modeling, Coordinate Geometry, Site Grading, etc. (Enterprise License, 100+ seats)

MicroStation – Enterprise License, 100+ Seats

GIS SOFTWARE

ESRI: Enterprise License Agreement – ArcGIS (100+ Seats)

9 – ArcView, Version 10.X 10 – ArcEditor, Version 10.X

1 – Spatial Analyst1 – 3D Analyst

1 – ArcCOGO

AutoCAD, Versions 2019, 2014, and prior versions

1 - Visual Basic, Version 6

1 – Visual Studio 2013 Architects w/MSDN Premium

1 – Visual Studio 2013 Developers w/MSDN Premium

1 – Visual Studio 2013 Pro w/MSDN Premium

ARCInfo and ARCEditor are concurrent licenses ARCView concurrent licenses

STRUCTURAL - BRIDGE DESIGN

MIDAS 2018 v2.3 STAAD.PRO V8.1 PCA COLUMN 3.60 ABUTWALL

LRFD SIMON – Steel Design and Optimization Program
NSBA SPLICE – LRFD Design of Field Splices for Steel Girders
MICROSTATION V8i SELECT Series 3

ASHTOWare BrR 6.8 COM 624P Version 2 L-Pile Versions 4,5, or 6 FP-Multi-Pier Version 4.16

Vbent 3.5
Slope/W 2007
Seep/W 2007
UTexas 4
GRL WEAP
L-Pile Versions 4, 5 or 6

COM 624P Version 2 GSTABL7 and STEDwin

SURVEY EQUIPMENT

Survey/Global Positioning System (GPS)

- 16 Pacific Crest ADL Vantage Pro 2-35 Watt UHF GPS-RTK Trans/Receiver
- 32 Leica GS15 GNSS dual frequency receivers
- 5 Trimble R8 Model 3 GNSS dual frequency receivers
- 13 Trimble R10 GNSS dual frequency receivers
- 2 Leica GS 18 GNSS dual frequency receivers

Pipe/Cable Locators

- 2 Radio Detection RD8000 with 10 watt transmitters
- 18 Optical Ranging Inc. Spar 300 locating system integrated with the Trimble R8 receivers

Leica Scan Stations

- 2 C10 Static Scanner1 P20 Static Scanner
- 1 RTC360 Static Scanner
- 1 BLK2GO Hand Scanner

Tripods

64

Total Stations with Onboard Data Collection

- 2 Leica TS 18 total station, fully robotic
- 9 Leica TS 15P total station, fully robotic
- 1 Trimble S7 Total Station

Magnetic Locators

- 2 Chicago Steel Tape FT 60
- 1 Schoenstedt
- 6 Subsurface Instrument ML-1

Hydrographic Survey Equipment

1 - HyDrone Bathymetric System

Field Laptops/Data Collectors

- 7 HP Elite Laptop PCs
- 17 Trimble TSCE 3 Data Collectors
- 16 Leica CS-15 with Viva Software Data Collectors
- 1 Trimble TSC7 Data Collector with Robotic Control
- 2 Leica CS-18 with Infinity Software Data Collectors

Unmanned Survey Equipment

- 1 Fixed-wing Precision Hawk Lancaster
- 1 Phantom 3
- 1 Phantom 2 Vision
- 1 Phantom Inspire

Levels (Engineering)

- 11 Zeiss Ni 2 automatic level with Nedo folding rod
- 1 -Wild N-3 with Nedo folding rod
- 11 Wild 2000 Series
- 10 Leica SNA Series
- 6 Leica NA2 automatic level with 16 ft rod

GPS Antennas

- 12 Leica AT502
- 1 Leica AT503 w/Chokering and Ray-Dome
- 1 Leica AT504 w/Chokering and Ray-Dome
- 32 Leica GS 15
- 5 Trimble R8 GNSS

Vehicle / Boats

- 6 Fully-equipped Survey Vehicles
- 1 14. Ft Utility Trailer
- 1 Mahindra Utility Vehicle
- 1 John Boat with Trolling Motor
- 1 Sonarmite V4.0 DFX Dual Beam Echo Sounder
- 5 Chevy 2500 Extended Cabs 4x4
- 1 2500 Dodge Power Wagon 4x4
- 1 Hydrone RCV Pontoon Boat/Hydrolite DFX portable survey system
- 1 Innerspace Tech Model 455 200 KHz 8° Transducer

Survey Software

- 2 Leica GIS Data Pro Version 3.0
- 1 Innerspace Technology Version 6.0 Data Logging with Guidance
- 17 Leica GeoOffice Version 7.5 and 8.3
- 2 Trimble Pathfinder Office Version 4.0
- 22 Listech Liscad 10.0 (COGO)
- 5 MicroStation Version V8i and XM
- 2 Leica SPIDER CORS Controlling Software Version 2.0
- 10 AutoCAD Civil 3D 2011 and 2014

MOBILE LIDAR

Sensor

1 – LYNX Mobile Mapper System with 2 Sensors.

LiDAR Processing WorkStations

3 - HP E5540 2.53 GHz, 18 GB RAM, 1.4 TB of disc space

Servers

- 1 HP DL380, 2.1 TB of disc space,
- 1 -ATMOS R610 DP Server GBE HA TITAN, 120 TB of disc space

Software

- 1 Optech ALTM Navigation-Planner
- 1 Applanix POS PAC
- 1 Optech Dashmap
- 6 TerraSolid TerraScan
- 5 TerraSolid TerraMatch
- 6 TerraSolid TerraModeler
- 1 TerraSolid Terraphoto
- 1 TerraSolid Terraslave
- 1 GeoCue Enterprise Server
- 5 GeoCue Client
- 5- Geocue LiDAR CuePac
- 1-Geocue LYNX MMS CuePac

PHOTOGRAMMETRIC EQUIPMENT

Softcopy Stereoplotters

1 – HP X5670 @ 2.93 GHz Processor X2 (Xeon), 18 GB RAM, 64 BIT Operating System 1 – HP E5645 @ 2.40 GHz Processor X2 (Xeon), 24 GB RAM, 64 BIT Operating System

Digital Orthophoto

2 - HP Z600 E5640 @ 2.67 GHz Processor X2, 120 GB RAM, 232 GB Disc Space

Scanner

1 – Z/I PhotoScan – Variable Resolution Settings from 7 to 256 microns.

Server

- 1 Compaq Proliant DL380 Xeon 3 GHz Processor 5.1 GB Memory 1 Terrabyte Disc Storage
- 1.2 Terrabyte Network Attached Storage

Software

- 1 MrSID, Geo Express 8.5
- 1 ImageStation Automatic Triangulation (ISAT) 6.2
- 7 IRAS C, Version 10.1
- 1 Adobe Photo Shop 5, Version 10.0
- 1 ERDAS Imagine, Version 2010
- 2 ImageStation Base Rectifier-ISBR, Version 6.2
- 3 ImageStation DTM Collection-ISDC, Version 6.2
- 3 ImageStation Feature Collection (ISFC) 5.3
- 3 ImageStation Model Setup (SMS) 5.3
- 2 ZI Ortho Pro/Geo Media, Version 6.2
- 34 MicroStation J & 8, Versions V8 and V81
- 1 MRF Mapping Tool Kit for GIS Linework Processing, Version 8.1
- 1 Corporate licensed Axiom Productivity Kit including File Fixer and English to Metric Conversion packages

15. CURRENT ACTIVITIES ON WHICH YOUR FIRM IS THE DESIGNATED ENGINEER OF RECORD

| PROJECT NAME, TYPE AND LOCATION | NAME AND ADDRESS OF OWNER | NATURE OF YOUR FIRM'S RESPONSIBILITY | ESTIMATED CONSTRUCTION COST | PERCENT COMPLETE |
|---|---|--|-----------------------------------|------------------|
| Mountain View Portals Mine Reclamation Preston County, West Virginia | West Virginia Department of Environmental Protection (WVDEP) Office of Abandoned Mine Lands & Reclamation 601 57th Street, SE Charleston, WV 25304 | Michael Baker responsibilities includes providing engineering services for the reclamation of the Mountain View Portals abandoned coal mine site. Michael Baker's services included site investigation; field survey; subsurface investigation; water quality and soil sampling and analysis; conceptual, preliminary, and final design; stream restoration; permitting; environmental investigations; bidding-phase support; and construction monitoring. | \$ 169,267 (Michael Baker Fee) | 90% |
| Crabtree Creek AMD Restoration Project Westmoreland County, Pennsylvania | Loyalhanna Watershed Association 6 Old Lincoln Highway West Ligonier, PA, 15658 | Michael Baker is providing permitting, survey, geotechnical, and design services for the Crabtree Creek AMD Restoration Project in Westmoreland County, Pennsylvania. Work includes the design of the collection system of the mine pool AMD discharge and the design of approximately 18,300 feet of pipeline for gravity conveyance of the AMD discharge from the collection point to the passive treatment system site. | \$ 278,674 (Michael Baker Fee) | 60% |
| Multi-Purpose Machine Gun Range Reconstitution Camp Ravenna Joint Military Training Center, Ohio | USPFO-OH 2811 W. Dublin-Granville Road Columbus, OH 43235-2788 | Michael Baker responsibilities include architectural, engineering, and environmental services for reconstitution of the Automated Multi-Purpose Machine Gun (MPMG) Range at Camp Ravenna Joint Military Training Center. Michael Baker provided topographic mapping and surveying, reviewed design documents against current codes, performed a new wetlands delineation, supporting facility design, stormwater collection and conveyance, site layout and development, targetry layout and associated automation, utilities, construction documents and cost estimate, updated and prepared required permits, and provided construction phase support. | \$612,079 (Michael Baker Fee) | 90% |

15. CURRENT ACTIVITIES ON WHICH YOUR FIRM IS THE DESIGNATED ENGINEER OF RECORD

| PROJECT NAME, TYPE AND LOCATION | NAME AND ADDRESS OF OWNER | NATURE OF YOUR FIRM'S RESPONSIBILITY | ESTIMATED CONSTRUCTION COST | PERCENT COMPLETE |
|---|--|--|-------------------------------------|------------------|
| Allegheny River Blvd. Landslide Remediation, Transmission Line Landslide Remediation Allegheny County, Pennsylvania | Duquesne Light Company 2841 New Beaver Avenue Pittsburgh, PA 15233 | Geotechnical evaluation and remediation of landslides along transmission lines remediation. Michael Baker performed an initial site inspection, site characterization and development of remediation alternatives. The site characterization included a subsurface investigation and laboratory testing. Remediation alternatives included an anchored retaining wall, rock buttress or lime or cement stabilization of materials. The rock buttress alternative was selected. Michael Baker then prepared a bid package that included construction plans, specifications, details and cost estimate. During construction, Michael Baker provided construction oversight to make sure the landslide remediation was performed in accordance with the construction plans. | \$1,300,000 | 95% |
| Corridor H Quality Assurance Management (QAM) Services Randolph and Tucker Counties, West Virginia. | West Virginia Department of Transportation Division of Highways Building 5 Charleston, WV 25305 | Michael Baker provided quality assurance management (QAM) for construction of Sections 1, 2, and 3 of the Corridor H highway from Kerens to Parsons. During a long-term relationship with the client, Michael Baker served as the owner's representative to provide all the services needed from pre-award phase, through post-award and construction stages of their largest ever construction project being executed as design-build. | \$19,266,623 (Michael Baker Fee) | 80% |
| Buckeye Line 700 Slide Area Alternatives Analysis and Construction Oversight of Landslide Repair Allegheny County, Pennsylvania | Buckeye Partners, L.P. 993 Broadhead Road, Suite 100 Moon Township, PA 15108 | Provided a alternatives analysis with recommendations to repair a landslide along Line 700. Michael Baker performed an initial site review and developed a condition report and two alternatives to mitigate the land movement. Michael Baker conducted survey work to establish the limits of the slide area and provided engineering design services to develop construction plans, specifications, details and a cost estimate to remedy the site. After contract award, Michael Baker provided oversight to ensure the contractor performed the landslide repair in accordance with the construction plans | \$1,100,000 | 95% |

Attachment "A"

| 15. CURRENT ACTIV | VITIES ON WHICH YO | OUR FIRM IS THE DESIGN | GNATED ENGINEER OF RECORD |
|-------------------|--------------------|------------------------|---------------------------|
| | | | |

| PROJECT NAME, TYPE AND LOCATION | NAME AND ADDRESS OF OWNER | NATURE OF YOUR FIRM'S RESPONSIBILITY | ESTIMATED CONSTRUCTION COST | PERCENT COMPLETE |
|---|--|---|-----------------------------|------------------|
| TL-590 Construction Services Two Landslips Marshall County, West Virginia | Dominion Energy Transmission, Inc. 925 White Oaks Boulevard Bridgeport, WV 26330 | On-site inspection of land slips along transmission line TL-590. Michael Baker performed onsite inspection to ensure compliance to the project specifications including verification of equipment and materials to maintain erosion and sedimentation plan, soil sample collection analysis and evaluation for enable proper soil densification, performed Troxler nuclear moisture density measurements to determine soil compaction was within the project specifications. Provided oversight of final grading and seeding of the landslip area. | \$800,000 | 75% |
| Bergey 812 Well Pad Landslide Remediation Gaines Tioga County, Pennsylvania | Tilden Marcellus, LLC 4600 J Barry Court, Suite 120 Canonsburg, PA 15317 | Geotechnical design of landslide remediation. Michael Baker performed a detailed geotechnical site reconnaissance of the landslide and developed remediations alternatives as possible solutions to the landslide issue. A remediation alternative was selected by the client. Michael Baker then prepared a bid package that included construction plans, specifications, details and quantity worksheets. After the client selected the contractor, Michael Baker provided construction oversight to make sure the landslide remediation was performed according to the construction plans. | \$165,000 | 75% |
| | | | | |
| | | | | |
| TOTAL NUMBER OF PROJECTS: | 8 | TOTAL ESTIMATED CONSTRUCTION COSTS: | 23,691,643 | |

| 16. CURRENT ACTIVITIES ON WHICH YOUR FIRM IS SERVING AS A SUB-CONSULTANT TO OTHERS | | | | | |
|--|-----------------|---------------------|---------------------------|----------------|-------------------------------|
| PROJECT NAME, TYPE | NATURE OF FIRMS | NAME AND ADDRESS OF | ESTIMATED COMPLETION DATE | ESTIMATED CO | NSTRUCTION COST |
| AND LOCATION | RESPONSIBILITY | OWNER | | ENTIRE PROJECT | YOUR FIRM'S RESPONSIBILITY |
| None | | | | | |
| | | | | | |
| | | | | | |
| | | | | | |
| | | | | | |
| | | | | | |
| | | | | | |
| | | | | | |
| | | | | | |
| | | | | | |
| | | | | | |
| | | | | | |
| | | | | | |
| | | | | | |

Attachment "A"

| PROJECT NAME, TYPE AND LOCATION | NAME AND ADDRESS OF OWNER | ESTIMATED CONSTRUCTION COST | YEAR | CONSTRUCTED (YES OR NO) |
|---|--|----------------------------------|------|-------------------------|
| F&M Coal Company, S-1044-87 & S-57-84 Mapping and Design Services Preston County, West Virginia | West Virginia Department of Environmental Protection (WVDEP) Office of Special Reclamation 47 School Street, Suite 301 Philippi, WV 26416 | \$243,752 (Michael Baker Fee) | 2017 | Yes |
| Masteller Coal Company, S-10-85 & S-125-82 Mapping and Design Services Mineral County, West Virginia | West Virginia Department of Environmental Protection (WVDEP) Office of Special Reclamation 47 School Street, Suite 301 Philippi, WV 26416 | \$168,937 (Michael Baker Fee) | 2017 | Yes |
| Maurice Jennings Coal Company, S-53-78 & S-61-83 Mapping and Design Services Preston County, West Virginia | West Virginia Department of Environmental Protection (WVDEP) Office of Special Reclamation 47 School Street, Suite 301 Philippi, WV 26416 | \$217,982 (Michael Baker Fee) | 2017 | No |
| Training Area and Maneuver Trails Camp Ravenna Joint Military Training Center, Portage and Trumbull Counties, Ohio | 121 OH Air National Guard 1438 S.R. 534 SW Newton Falls, Ohio 43217-1161 | \$292,131 (Michael Baker Fee) | 2018 | Yes |
| Ebenezer Run Highwall #9 Brooke County, West Virginia | West Virginia Department of Environmental Protection (WVDEP) Office of Abandoned Mine Lands & Reclamation 601 57th Street, SE Charleston, WV 25304 | \$101,413 (Michael Baker Fee) | 2016 | Yes |
| Small Arms Range Repair Evaluation Mansfield, Ohio | OH Air National Guard 1947 Harrington Memorial Road Mansfield, OH 44903-0179 | \$124,834 (Michael Baker Fee) | 2017 | No |
| | | | | |
| | | | | |

Attachment "A"

| 17. COMPLETED WORK WITHIN | 17. COMPLETED WORK WITHIN LAST 5 YEARS ON WHICH YOUR FIRM WAS THE DESIGNATED ENGINEER OF RECORD | | | | | |
|---|--|----------------------------------|------|----------------------------|--|--|
| PROJECT NAME, TYPE AND LOCATION | NAME AND ADDRESS OF OWNER | ESTIMATED CONSTRUCTION COST | YEAR | CONSTRUCTED (YES OR NO) | | |
| F&M Coal Company, S-1044-87 & S-57-84 Mapping and Design Services Preston County, West Virginia | West Virginia Department of Environmental Protection (WVDEP) Office of Special Reclamation 47 School Street, Suite 301 Philippi, WV 26416 | \$243,752 (Michael Baker Fee) | 2017 | Yes | | |
| Masteller Coal Company, S-10-85 & S-125-82 Mapping and Design Services Mineral County, West Virginia | West Virginia Department of Environmental Protection (WVDEP) Office of Special Reclamation 47 School Street, Suite 301 Phillippi, WV 26416 | \$168,937 (Michael Baker Fee) | 2017 | Yes | | |
| Maurice Jennings Coal Company, S-53-78 & S-61-83 Mapping and Design Services Preston County, West Virginia | West Virginia Department of Environmental Protection (WVDEP) Office of Special Reclamation 47 School Street, Suite 301 Phillippi, WV 26416 | \$217,982 (Michael Baker Fee) | 2017 | No | | |
| Training Area and Maneuver Trails Camp Ravenna Joint Military Training Center, Portage and Trumbull Counties, Ohio | 121 OH Air National Guard 1438 S.R. 534 SW Newton Falls, Ohio 43217-1161 | \$292,131 (Michael Baker Fee) | 2018 | Yes | | |
| Ebenezer Run Highwall #9 Brooke County, West Virginia | West Virginia Department of Environmental Protection (WVDEP) Office of Abandoned Mine Lands & Reclamation 601 57th Street, SE Charleston, WV 25304 | \$101,413 (Michael Baker Fee) | 2016 | Yes | | |
| PFC Abraham G. Sams Memorial Bridge Replacement Clay County, West Virginia | West Virginia Department of Transportation, Division of Highways 1900 Kanawha Boulevard, East Charleston, West Virginia 25305-0430 | \$998,196 (Michael Baker Fee) | 2018 | Yes | | |
| Design-Build Coonskin Park Access Road Bridge Charleston, West Virginia | West Virginia Department of Transportation, Division of Highways 1900 Kanawha Boulevard, East Charleston, West Virginia 25305-0430 | \$6,200,000 (Construction) | 2016 | Yes | | |

Attachment "A"

18. COMPLETED WORK WITHIN LAST 5 YEARS ON WHICH YOUR FIRM HAS BEEN A SUB-CONSULTANT TO OTHER FIRMS (INDICATE PHASE OF WORK FOR WHICH YOUR FIRM WAS RESPONSIBLE) ESTIMATED CONSTRUCTION PROJECT NAME, TYPE NAME AND ADDRESS CONSTRUCTED COST YEAR FIRM ASSOCIATED WITH AND LOCATION OF OWNER (YES OR NO) OF YOUR FIRM'S PORTION None

Introduction

Michael Baker International, Inc. (Michael Baker) has been providing abandoned mine lands (AML) reclamation and acid mine drainage (AMD) remediation since the federal government first enacted legislation in the 1940s and 1960s. Our work experience in AML/AMD started with Operation Scarlift in 1968 and we have been providing our engineering services to the West Virginia Department of Environmental Protection (WVDEP) since they initiated its AML Reclamation Program in 1983. Michael Baker's AML/AMD experience has developed the full skill set for reclamation projects. We also provide services in this area to the WVDEP Office of Special Reclamation (OSR), Pennsylvania Department of Environmental Protection (PADEP), the Ohio Department of Natural Resources (ODNR), the U.S. Office of Surface Mining (OSM), and the

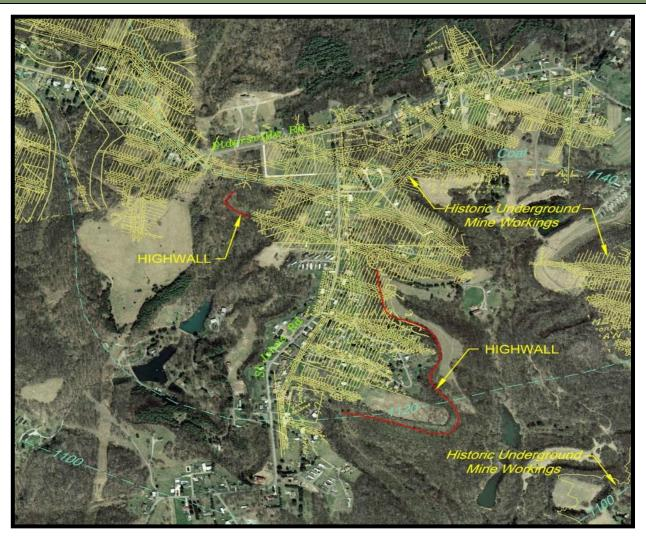
United States Army Corp of Engineers (USACE). Our recent experience on numerous AML reclamation and AMD remediation projects for the WVDEP, ODNR, PADEP and USACE-Nashville District, illustrates our track record for the completion of assignments on time and within budget. Through these experiences, Michael Baker has garnered AML/AMD-specific recognition and developed long-standing business relationships through successful project endeavors based on our ability to provide the following services at a level that meets environmental standards while exceeding client expectations:

- Reclamation of mine refuse piles
- Mine Sealing
- Subsidence Control
- Balanced earthwork and grading
- Strip pit and high wall reclamation
- Drainage conveyance and improvements
- Revegetation of acid bearing ground
- Stream relocation and natural stream channel design
- Wetland assessments and inventory
- Restoration of streams and wetlands
- Landslide identification, investigation, and remediation
- Replacement of water supplies affected by mining
- Efficient Passive and Active AMD treatment systems



Although the projects presented in the Project Experience Matrix of Attachment "C" of the Consultant Qualification Questionnaire (CQQ) clearly show Michael Baker's AML design, water system design, and related experience, they only hint at the extensive human and material resources that especially qualify our firm for this project. Additionally, some projects may require some unique technical skills beyond a typical AML project, and as shown on our Organization Chart included in Section 13 of this Expression of Interest (EOI), we have the full depth of inhouse technical personnel, equipment, and services available to the project, as needed. Additional technical expertise Michael Baker can provide include:

- Inventorying and characterizing surface water seeps and mine discharge
- Completion of test boring programs aimed at determining spoil
- Evaluating highwall or mine pool conditions to assist with reclamation
- Designing and maintaining a treatment system for treating mine water and seepage
- LiDAR experts for securing mapping of large and altered sites
- Many more other technical service areas



The civil, mining, surveying, mapping, environmental, construction, realty, and geotechnical services of Michael Baker are available to respond to the needs of WVDEP immediately. Working from our Moon Township, Pennsylvania office and supported by our Charleston, West Virginia office, Michael Baker can expeditiously provide the full spectrum of services needed in water distribution system design, mine reclamation, and mine drainage abatement operations. The following narrative further describes our experience and provides insight into the special capabilities of Michael Baker.

Field Investigation and Design Solutions

At Michael Baker, we believe that sometimes it is about not reinventing the wheel related to field investigation and determining proven design solutions. Our field investigations start with a literature review of any available mapping and historical imaging, such as historic mine maps, old aerial photographs, mined out area maps, landslide susceptibility maps, geologic maps, and soil conservation service reports. After compiling the available information and completing a review of available, existing resources, we then perform a field view of the project site. Our specialized experience and technical ability have taught us that a typical AML project is a puzzle with many pieces. Because of the history of the site, often pieces of the puzzle no longer exist. Michael Baker's responsibility is to uncover and connect the various puzzle pieces and utilize this information to develop an efficient, constructible, cost-effective design. We take this responsibility very seriously. The highwall exhibit is an example of present-day aerial photography, historical mine maps, structure contours and field collected data. This becomes a valuable tool in the design process.



Design Systems – Active and Passive

Michael Baker's design experience includes both active and passive treatment systems, which are based on the characterization of the AMD site as well as the flows and chemistry of the AMD. To this end, Michael Baker provides AMD sampling services to determine chemical parameters and flow measurements covering high- and low-flow periods that are most important in developing an AMD abatement system. To date, Michael Baker has evaluated and designed 17 AMD abatement systems, four of which are passive treatment systems that have been recently constructed and are currently in service.

Additionally, Michael Baker has designed ten AMD remediation projects for exclusively for WVDEP that have included open limestone channel (OLC), both anaerobic and aerobic wetlands and settling ponds, limestone sand deposits in the stream, and alkaline leach bed/anoxic limestone drains. Additional Michael Baker AMD abatement designs have been designed for USACE's Baltimore and Nashville Districts.





Geotechnical Investigation and Analysis

In designing AML reclamation and landslide remediation projects, generally three types of soil analysis are needed. These analyses may include:

- Geotechnical analysis (bearing capacity, friction angle, etc.)
- Soil analysis for revegetation potential (pH, Acid Base Accounting, Nutrients)
- Soil analysis for hazardous materials where past dumping may have occurred.

Michael Baker is involved in selecting and collecting the soil samples and analyzing the results of laboratory testing as required for design. Of the 30 most recent AML projects, Michael Baker was involved in soil analysis for 23 projects.

Hydrology and Hydraulic Analysis

Michael Baker has used specialized regional and local hydrologic methods in our 50+ years of combined experience in the AML program and also during our work on local, state, and federal contracts. The team has experts in hydrologic analyses who have extensive experience using a variety of current hydrologic methods, including but not limited to HEC-1, HEC-2, HEC-RAS, HY8, TR20, TR55, HAESTADS PONDS 2, FLOWMASTER, HDYRDAFLOW HYDROGRAPHS, KYPIPE 2, CYBERNET, SEDCAD 4,

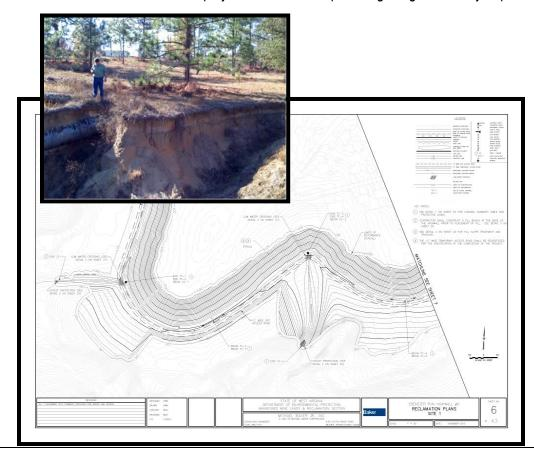
UNET, and DAMBRK. Michael Baker applies these models to services such as stormwater management, culvert analysis, hydrologic and hydraulic studies, storm sewer design, floodplain modeling, channel design, watershed planning, energy dissipation, and waterline extension and distribution. The team is also skilled in calibrating the rainfall runoff models to historical data to justify results used for design. We realize that each watershed is different from the next and that knowledge of local characteristics is important.

Expertise in hydrology and hydraulics is essential in any AML/AMD remediation design. Of the 30 most recent AML/AMD projects, 28 projects required hydrology/hydraulics expertise of the AML/AMD design group at Michael Baker.



Stormwater and Erosion Control Management

Michael Baker applies advancements in stormwater management and erosion/sediment control (ESC) devices to provide an environmentally low impact, cost-effective design for AML and AMD reclamation projects. This approach typically uses sediment tube traps and wattles in lieu of conventional sedimentation basins. These devices filter sediment laden runoff while also reducing hydraulic energy. The devices also provide a higher efficiency of pollutant removal then conventional methods and reduce the project's total disturbed area typically needed compared to conventional sedimentation basins. Additionally, Michael Baker grades the site such that all stormwater runoff is directed towards a channel at the toe of a backfilled highwall, as this approach prevents runoff from exiting the site without the benefit of treatment. This method of grading also keeps all runoff within the limits of disturbance and allows for the stormwater and ESC devices to be placed incrementally as construction progresses. Once the site is vegetated, the controls are removed without further reclamation that typically is needed with sediment traps and ponds. The application of new technologies also results in lower construction cost and reduced project duration while providing a high efficiency of pollutant removal.



Development of Balanced Earthwork and Grading

Michael Baker typically employs AutoCAD Civil 3D for production of grading plans, profiles, details, cross sections, and balancing cut and fill volumes on AML projects. We have presented a team that includes experts in utilizing AutoCAD Civil3D for grading and evaluating excavation and fill quantities to produce a balanced AML site. AutoCAD Civil 3D is a powerful tool for AML projects allowing the rapid evaluation of grading plan alternatives and calculation of bid item quantities. It is especially useful for projects requiring extensive backfilling and grading, such as required for projects with large refuse and gob piles, highwalls, and other abandoned surface disturbances. If required, Michael Baker is also capable of utilizing Bentley MicroStation for development of plans and earthwork balancing.

19. Use this space to provide any additional information or description of resources supporting your firm's qualifications to perform work for the West Virginia Abandoned Mine Lands Program.

Preliminary Design, Final Design, and Construction Documents

Michael Baker's expert team of licensed professional engineers are experienced in preparing preliminary design reports, construction plans, specifications, bid tabs, and cost estimates for projects including mine subsidence and grouting, portal sealing, highwall backfilling, AMD treatment, and landslide stabilization.

Given our expertise in this area, Michael Baker was tasked to author the design manual for the PADEP Permitting for Surface Facilities related to Coal Mining. The design manual determines the baseline mine permitting guidelines used by PADEP-approved operators. The baseline provides a consistent and methodical process to permit the facilities and ensures the protection of the environment. The trust in Michael Baker by PADEP to take responsibility for this important document is just a sampling of the trust our clients have always placed in Michael Baker. It also demonstrates our knowledge of the mining processes, procedures, and regulations. Our understanding of how mining occurs today and how mining occurred historically yields valuable insight into developing solutions to solve with the resulting special reclamation projects.

Permitting

Every design project must be permitted; however the role of permitting is often overlooked. Working with WVDEP and the appropriate local, state, and federal agencies, Michael Baker will prepare the required permitting documentation for AML designs to obtain the required permits and authorizations. Michael Baker has an experienced team of professionals that have a diverse background in environmental and regulatory permitting. Permits are prepared in-house by a team that is intimately involved with the design of the project and has working relationships with regulatory agencies. In many instances, our working relationships with the regulatory community have allowed us to fast-track permits applications or permit revisions due to unforeseen field conditions. Our long-standing, working relationships with regulatory agencies have often saved our clients valuable time and funding during design and construction. Beyond the application, Michael Baker provides technical representation to support our client's position during the permit negotiations.

Mobile and Aerial LiDAR Capabilities

Michael Baker's aerial Light Detection and Ranging (LiDAR) service provides an efficient, affordable, and high-definition solution to digital terrain model surface creation and planimetric feature collection. Michael Baker owns and operates the latest in aerial LiDAR and positioning technology for outstanding productivity and survey efficiency. From a single aerial collection session, our aerial LiDAR system offers the ability to accurately capture and classify features that are important to you and the requirements of your project. With up to four range measurements, including first, second, third, and last return-point capture, all project data is accurately captured and available for classification

Michael Baker LiDAR provides the ability to accurately and effectively capture point-cloud terrain data for orthophoto rectification and planimetric or topographic map compilation. Products can be delivered as bare-earth DEM files, with the option of upgrading to digital terrain models for contour generation.



Michael Baker owns fixed-wing and octocopter drones.

19. Use this space to provide any additional information or description of resources supporting your firm's qualifications to perform work for the West Virginia Abandoned Mine Lands Program.

Some of the functions applicable to design projects for which Michael Baker routinely employs the LiDAR System include the following:

- Aerial imagery (vertical) acquisition using digital/film based camaras.
- ◆ Aerial Light Detection and Ranging (LiDAR) collection
- Field survey, including photogrammetry control, densification, and accuracy testing
- Unmanned Aerial Surveys (UAS)
- LiDAR data processing
- Map reproduction
- Earthwork Volume Computations and Cost Estimates

- Aerial imagery (oblique photographs)
- Contour Mapping of the Surface and Subsurface
- Perform Fully Analytical Aerial Triangulation (FAAT)
- Stereo compilation of data
- Aerial Mosaic, including Ortho Imagery
- Facilities Layout and Site Design
- Drafting of Plans Profiles and Cross Sections

The LiDAR System and AutoCAD Civil 3D Design software are powerful cost saving tools for abandoned mine land projects since they can evaluate numerous configurations rapidly. They are especially useful for projects requiring extensive waterline plan and profile drawings and can interface with hydraulic models such as WaterCAD for analysis and design. They are also useful for projects requiring extensive backfilling and grading, such as may be required for water tank and pump station sites, and for the grading of refuse banks and gob piles, elimination of highwalls, and reclamation of other abandoned surface disturbances.

Environmental and NEPA

The Michael Baker International team will utilize a core unit of dedicated staff to conduct each contract assignment. In addition, our team has access to more than **1,000 qualified, multi-disciplined, professional staff** to support all critical project tasks and complete timely environmental and design assignments.

Our National Environmental Policy Act (NEPA) document capabilities range from Class 1 Actions—Environmental Impact Statements/Record of Decisions (EIS/ROD); Class 2 Actions-Categorical Exclusion Evaluations (CEE); Class 3 Actions—Environmental Assessments/Finding of No Significant Impacts (EA/FONSI) documents. Additionally, our team develops sundry environmental technical basis investigations to support NEPA decisions.



19. Use this space to provide any additional information or description of resources supporting your firm's qualifications to perform work for the West Virginia Abandoned Mine Lands Program.

Our team has specialized experience with successfully conducting environmental technical basis reports/investigations, including:

- Air/Noise
- Cultural Resources
- Farmlands
- Natural Resource/Wetland/Streams
- Waterway Permits
- Mitigation Designs and Monitoring
- Threatened and Endangered Species/Section 7 Consultation
- Waste Management
- Phase 1 and 2 ESA
- Public/Agency Coordination



The Michael Baker Environmental/NEPA team is well-equipped to assist with preparation of any phase of project delivery, such as performing engineering design and analysis, geotechnical study and design, H&H studies, stormwater management design, E&S design, utility coordination, and constructability reviews.

Real Estate Services

The investigation of the AML locations will require the research and delineation of various properties and rights-of-way that have a diverse ownership and jurisdictional control. The Michael Baker team understands the needed methodology for determination of land ownership and easement establishment. Our most recent experience performing these services was on the Corridor H project in close coordination with the WVDOH. Michael Baker performed the process outlined below as well as worked with the DOH in executing standard form agreements with the various property owners. Our team hosted a number of events to gather the impacted landowners in a social setting to review the project and its impact to their properties as well as encourage signing of the agreements at the conclusion of the meetings.

Our process for the Real Estate portion of the project begins with a thorough and detailed review and understanding of the current property ownership and parcel boundaries as it relates to the study area. Once property ownership is understood, Michael Baker will coordinate with WVDEP to provide a draft right of entry request to the property owners for their consideration and signature. After Right of Entry is obtained, work will transition to identifying all required easements, whether temporary or permanent, and assisting in the preparation of all documents and negotiation and acquisition of all easements from the property owners. This will include landowner meetings to discuss the plan for reclamation and events geared towards land owner buy-in to the required easements.

As a prime right-of-way consultant on large-scale rights-of-way projects, the Michael Baker team is intimately familiar with the state, and local requirements, laws, policies, and procedures for negotiations, right-of-way acquisition, and title. We recognize the importance of working within the clients' established guidelines and procedures to achieve timely project delivery during all phases of work. We will coordinate with the WVDEP legal on all easements and other needed documents.

Michael Baker's scope of real estate and right-of-way services includes:

- Submittal of Summary of Findings
- Full back-up of all records research, including deeds, right-of-way plans, plat maps, legal descriptions, and record documents
- Preliminary and final easement plan(s)
- Legal descriptions of all easements, property takes, and other needed instruments for the execution of the reclamation activity
- Fair market determinations for each real estate transaction needed to facilitate the legal control of all property within the project limits by WVDEP
- Court House Research
- Roadway Research, including coordination with WVDOH
- Preparation of Deed Plots
- Property Line Determination within project work limits

 Legal Right-of-Way and Easements: As requested, Michael Baker will prepare legal documentation for temporary and permanent easements. A property exhibit and legal description will be prepared with WV P.S. signature and seal.

Additional Services

Michael Baker also provides the following services for abandoned mine lands reclamation and water system design projects:

- Field Surveying
- Mapping Verification Surveying
- Bathymetric Surveying
- Environmental Evaluations and Assessments
- Data Acquisitioned Interpretation
- Construction Management



Michael Baker owns a HyDrone bathymetric system and has used it on numerous mine ponds.

Attachment "A"

19. Use this space to provide any additional information or description of resources supporting your firm's qualifications to perform work for the West Virginia Abandoned Mine Lands Program.

Since we can furnish all of the engineering related services required for abandoned mine lands reclamation projects "in-house", we can work very efficiently and meet the strictest of schedules. Our efficiency is further heightened by the use of mapping systems and AutoCAD compatible design software to perform computer-assisted mapping, design and drafting.

The experience of the key project personnel includes abandoned and active mine operations. Since we continually serve many of the Country's largest coal and mineral producers as well as industrial clients and state environmental agencies, several personnel listed under Item 13 of the CQQ also have experience in all phases of mining services, from survey, mapping, exploration and reserve analysis through mine planning, permitting, design, construction management, and final closure and reclamation. Since mining and reclamation projects (and WVDEP assignments in particular) comprise a large segment of our business, we work to assure that the mining services provided meet the needs and expectations of our clients and any regulatory agencies involved. Some of the many coal producers we have served are listed below:

- Consolidation Coal Company
- Alpha Natural Resources
- Westmoreland Coal Company
- U.S. Steel Mining Co., Inc.

- Emerald Coal Resources LP
- Cumberland Coal Resources LP
- Exxon Research and Engineering Company

Attachment "A"

19. Use this space to provide any additional information or description of resources supporting your firm's qualifications to perform work for the West Virginia Abandoned Mine Lands Program.

Summary

As a large, diverse engineering firm, Michael Baker has facilities, staffing, and resources available to properly conduct water distribution extension, abandoned mine land reclamation, and AMD remediation projects. The use of in-house capabilities facilities can speed project completion and facilitate tracking of progress. The in-house capabilities include:

- Data Processing
- ◆ Interactive Graphics and AutoCAD
- ◆ Word Processing
- ◆ Printing and Reproduction

Michael Baker's qualifications to provide engineering services for waterline and abandoned mine land projects, we offer the following response to the evaluation factors:

1. Bidder Experience

- Extensive experience in each area. Items 17 and 18 of the CQQ describe various projects for which we provided these services during the last five years. Projects and technical services listed under Item 12 of the CQQ describe competencies typical of various projects for which we provided our services to WVDEP.
- Strong capabilities in each area. Item 13 of the CQQ lists our personnel by discipline. Our large multi-disciplinary staff is experienced in all aspects of Special Reclamation and AML reclamation; civil, environmental, mining, geotechnical and reclamation engineering applied to surface and underground coal mining; land restoration; stream and water restoration; and land use and natural resources planning. The attached "Project Experience Matrix" show various projects performed for various clients and also show primary participants responsible for these projects.
- 2. Qualification of Personnel with respect to background, general experience, and experience relative to the requirements of the project:
 - Michael Baker's key personnel are registered professional engineers experienced in a broad variety of water distribution and similar projects, as indicated Item 13 of the CQQ.
 - Our Project Professionals are veterans of many similar projects including past WVDEP projects.
 - Our Program Principal, Mr. Steven Savich and our proposed Program Manager for this assignment, Mr. William Neider, both demonstrate the desire and commitment
 that WVDEP deserves and expects for this assignment.
 - Our commitment is demonstrated by the fact that Michael Baker has conducted a comprehensive investigation of the project site and has been involved with the
 interpretation of the mining history leading to the current day site conditions.

Attachment "A"

19. Use this space to provide any additional information or description of resources supporting your firm's qualifications to perform work for the West Virginia Abandoned Mine Lands Program.

3. Corporate Specialized Experience and Demonstrated Abilities

- Michael Baker's specialized experience with AML related problems is summarized in the abandoned mine lands reclamation and Related Projects Matrix in Attachment B. Our work has addressed the full spectrum of reclamation projects.
- The firm has a wealth of experience on similar projects, as evidenced by projects performed for mining and mineral companies. Moreover, Michael Baker's transportation, site development, and water resource projects in the tri-state area often address special reclamation problems.
- Michael Baker applies advancements in sediment control devices to provide an environmentally low impact, cost-effective design for reclamation projects. This approach uses sediment tube traps and wattles in lieu of the conventional sedimentation ponds. These devices filter sediment laden runoff through them while also reducing hydraulic energy. They also provide a higher efficiency of pollutant removal then conventional methods and reduce the project's total disturbed area typically needed when conventional sedimentation basins are utilized. Michael Baker grades the site such that all stormwater runoff is directed towards a channel at the toe of the backfilled highwall which doesn't allow any runoff exiting the site without the benefit of treatment. This keeps all runoff within the limits of disturbance and allows for the erosion control devices to be placed incrementally as construction progresses. Once the site is vegetated, the controls are removed without any further reclamation that typically occurs with traps and ponds. The application of these new technologies also results in lower construction cost and project duration while providing a high efficiency of pollutant removal.
- Our specialized experience and technical ability has taught us that a typical AML project is a puzzle with many pieces. Because of the past history of the site, often pieces of the puzzle no longer exist. Michael Baker's responsibility is to uncover and connect the various puzzle pieces and utilize this information to develop an efficient, constructible, and cost-effective design. We take this responsibility very seriously.

Michael Baker thanks WVDEP for the opportunity to submit our qualifications package for this EOI and we look forward to working with WVDEP soon.

| 20. THE FOREG | OING IS A STATEMENT OF FACTS | | | |
|---------------------------|------------------------------|----------|--|----------------------------|
| Signature:Printed Name: _ | William D. Neider, P.E. | _ Title: | AML Program Manager and Senior Associate | Date: <u>June 23, 2022</u> |

| | | | | | | | P | roje | ct E> | kper | ienc | ce Ro | equi | irem | ent | S | | | | | | | | | | | | | | | | | | | | | | | | | |
|----------|--|---------------------------------------|--|------------------------------------|---------------------------------|------------------------|--------------------------------------|----------------------|------------------------------|-------------------------------------|--------------------------|------------------------|--|--------------------------------------|-----------------|-------------------------------|--------------------|--------------------------|------------------------------|--|---|---|--|-------------------------------------|---|--|--|----------------------------|--|---|---|--------------------------------|---|--|-----------------------------------|--------------------------------|---------------------------------------|--------------------------------|---|---|---|
| | Projects | * Exp. Basis C = Corp P = Personal | ** Additional Info provided In Sections (s) | Abandoned Surface Mine Reclamation | Abandoned Deep Mine Reclamation | Portal / Shaft Closure | Hydrologic / Hydraulic Design /Eval. | Remaining Evaluation | Mine / Refuse Fire Abatement | Subsidence Investigation Mitigation | Hazardous Waste Disposal | Project Specifications | Water Quality Eval. Mitigation / Replacement | Construction Inspection / Management | Water Treatment | Equipment / Structure Removal | Stream Restoration | Geotechnical / Stability | NPDES/Stormwater Preparation | Steven M. Savich, PE – Program Principal | 물 William D. Neider, PE – Program Manager | ☐ John D. Lasko, PG – Geotechnical & Surface Investigations | □ Don Green, PE – Geotechnical & Surface Investigation | ਰ Greg Dillan – Grading & Earthwork | → Michael J. LaMont – Grading & Earthwork | Joe Hlebiczki, PE – Civil Design Plans Specs | □ Lauren Greenfield, PE – Task Order Manager | ্য Jeff Weiss - Demolition | Carl Jeffreys, PE, PG – Liners and Cap Cover | ☐ Greg Heilman, PE – Task Order Manager | っ Joseph Kudritz, PE – Hydrology Stormwater | Sprian Baker, PE – E&S NPDES | Gary Case – Hazardous Material Management | ত Stephen Wiedemer, AICP – Environmental | → Mark Anderson – Mapping & LiDAR | ت John Miller, PLS - Surveying | Jeffrey Frye, PE – Waterline Engineer | Ralph Gromley, PLS - Surveying | ☐ Garey Madey, PE – Construction Services | ு Patrick Fogarty, P.E., P.S. – Surveying | ■ Russell E. (Rusty) Hall, PE, PS – Principal |
| 1. | Nine County Roads Water Supply Feasibility Study, Preston County, WV (WVDEP) | C&P | | | | | x | | | | | × | × | | | | | sc | | | | × | | | × | | | | | | | | | | | | | | | | |
| 2. | Beech Bottom Refuse (WVDEP) | C&P | | × | | × | × | | | | | × | | | | × | × | × | | | | | | | × | | | | | | | | | | | | | | | | |
| 3. | Borgman Refuse & Portals (WVDEP) | C&P | | × | × | æ | × | | | | | × | × | | × | | | | | | | | | | × | | | | | | | | | | | | | | | | |
| 4. | Buckeye Reclamation Landfill CERCLA Site (Consol) | C&P | | * | | | æ | | | | JC . | × | æ | × | æ | | æ | sc | æ | | | sc . | | | | | | | sc | | | | | | | | | | | | |
| 5. (T | Chalk Mountain Mine ne Feldspar Corp) | C&P | | × | | | × | | | | | × | | | | × | | æ | | | | | | | × | | | | | | | | | | | | | | | | |
| 6. | Collier Sportmans' Club Highwall (WVDEP) | C&P | 17 | * | | × | × | | | * | | × | | | | | | | × | | × | × | | | × | * | | | | | | | | | | | | | | | |
| 7. | Columbia Portland AML Reclamation (ODNR) | C&P | | × | × | æ | × | | | | | × | × | | | | | æ | | | | | | | × | | | | | | | | | | | | | | | | |
| 8. | Crooked Run #5 Drainage, Refuse and Portals (WVDEP) | C&P | | × | × | æ | × | | | | | × | × | | × | × | | | | | | | | | | | | × | | | æ | | | | | | | | | æ | x |
| 9. | Davidson Highwall Project (WVDEP) | C&P | | × | | × | × | | | | | × | × | | × | | × | × | | | | × | | | | | | | | | | | | | | | | | | | |
| 10 | . Dennison S.R. 800 AML Reclamation (ODNR) | C&P | | | × | æ | × | | | | | × | × | | | × | | æ | | | | | | | × | | | | | | | | | | | | | | | | |
| 11 | . Ebenezer Run Highwall #9 (WVDEP) | C&P | 17 | × | | | × | | | | | × | × | | | | | | × | × | sc | × | | × | | × | | | | | æ | × | | | | | | | | | |
| 12 | . Emoryville Mine Complex AML/AMD (WVDEP) | C&P | | × | × | æ | × | | | | | × | × | | × | | | æ | | | | | | | × | | | | | | | | | | | | | | | | |
| 13 | . F&M Coal Company S-1044-87 & S-57-84 | C&P | 15 | × | | × | × | | | | | × | × | | × | | | | × | × | × | | | × | × | * | | | | × | | × | | | × | × | | × | | | |

| | | | | | | Р | roje | ct Ex | xper | rien | ce R | equ | iren | ent | S | | | | | | | | | | | | | | | | | | | | | | | | | |
|--|---------------------------------------|--|------------------------------------|---------------------------------|------------------------|--------------------------------------|----------------------|------------------------------|-------------------------------------|--------------------------|------------------------|--|--------------------------------------|-----------------|-------------------------------|--------------------|--------------------------|------------------------------|--|---|---|--|-------------------------------------|---|--|--|---------------------------|--|---------------------------------------|---|-------------------------------|---|--|-----------------------------------|--------------------------------|---------------------------------------|----------------------------------|---|---|--|
| Projects | * Exp. Basis C = Corp P = Personal | ** Additional Info provided In Sections (s) | Abandoned Surface Mine Reclamation | Abandoned Deep Mine Reclamation | Portal / Shaft Closure | Hydrologic / Hydraulic Design /Eval. | Remaining Evaluation | Mine / Refuse Fire Abatement | Subsidence Investigation Mitigation | Hazardous Waste Disposal | Project Specifications | Water Quality Eval. Mitigation / Replacement | Construction Inspection / Management | Water Treatment | Equipment / Structure Removal | Stream Restoration | Geotechnical / Stability | NPDES/Stormwater Preparation | Steven M. Savich, PE – Program Principal | \(\frac{\propto}{\pi}\) William D. Neider, PE – Program Manager | ☐ John D. Lasko, PG – Geotechnical & Surface Investigations | □ Don Green, PE – Geotechnical & Surface Investigation | ㅁ Greg Dillan – Grading & Earthwork | □ Michael J. LaMont – Grading & Earthwork | ☐ Joe Hlebiczki, PE – Civil Design Plans Specs | □ Lauren Greenfield, PE – Task Order Manager | 고 Jeff Weiss - Demolition | Sarl Jeffreys, PE, PG – Liners and Cap Cover | Greg Heilman, PE – Task Order Manager | ㅁ Joseph Kudritz, PE – Hydrology Stormwater | Srian Baker, PE – E&S NPDES | □ Gary Case – Hazardous Material Management | 고 Stephen Wiedemer, AICP – Environmental | ¬ Mark Anderson – Mapping & LiDAR | ㅁ John Miller, PLS - Surveying | Jeffrey Frye, PE – Waterline Engineer | ਤ Ralph Gromley, PLS - Surveying | □ Garey Madey, PE – Construction Services | □ Patrick Fogarty, P.E., P.S. – Surveying | S Russell E. (Rusty) Hall, PE, PS – Principal S – Principal |
| 14. Fairmont Five Subsidence (WVDEP) | C&P | | | | | × | | | × | | æ | | | æ | | | | | | | | | | | | | × | | | | | | | | | | | | æ | æ |
| 15. Flemington Portals & Drainage No. 2 AML/AMD (WVDEP) | C&P | | * | × | * | × | | | | | × | | | × | | | × | | | | | | | × | | | | | | | | | | | | | | | | |
| 16. Fort Gordon, Georgia (USACE) | C&P | | x | | | æ | | | | | × | | | | × | | | | | | | | | | | | | | | | | x | | | | | | | | |
| 17. Hardy Coal Bond Forfeiture (ODNR) | C&P | | × | | | × | | | | | x | | | | × | | | | | | | | | x | | | | | | | | | | | | | | | | |
| 18. Jed-Havaco Reclamation (WVDEP) | C&P | | æ | | | × | | × | | | × | | | | × | × | × | | | | | | | | | | | æ | | | | | | | | | | | | |
| 19. Kempton Refuse & AMD (WVDEP) | C&P | | æ | | 3c | æ | | | | | × | × | | x | | × | × | | | | | | × | æ | | | | | | | | æ | | | | | | | | |
| 20. Lindentree AMD Remediation (ODNR) | C&P | | × | | × | æ | | | | | × | × | | × | | | | | | | | | | x | | | | | | | | | | | | | | | | |
| 21. Marbury (Oakley) Landslide (WVDEP) | C&P | | × | * | × | æ | | | | | x | × | | x | × | | | | | | | | | | | | sc | | | æ | | | | | | | | | × | x |
| 22. Maple Run Portals & AMD (WVDEP) | C&P | | æ | * | × | se | | | | se | x | × | | x | | x | | | | | | | | sc | | | | | | | | | | | | | | | | |
| 23. Marmet, East Bank, Cabin Creek, Mill Hollow Complex Portals & Drainage (WVDEP) | C&P | | * | × | * | × | | | | | × | × | | × | × | | | | | | | | | | | | × | | | × | | | | | | | | | × | × |
| 24. Masteller Coal Company S-10-85 & S-125-82 | C&P | 15 | × | | × | × | | | | | × | × | | x | | | | × | × | × | | | × | sc | × | | | | x | | x | | | sc | æ | | × | | | |
| 25. Maurice Jennings Coal Company S-53-78 & S-61-83 | C&P | 15 | × | | | × | | | | | x | × | | æ | | | | × | × | × | | | æ | x | x | | | | æ | | | | | x | sc | | × | | | |
| 26. McArthur Subsidence (WVDEP) | C&P | | | × | | × | | | æ | | × | | | | | | × | | | | | × | | × | | | | | | | × | | | | | | | | | |
| 27. Mineral-Zoar Road AMD Reclamation (ODNR) | C&P | | | * | × | × | | | | * | × | x | | × | | × | × | | | | | | | sc | | | | | | | | | | | | | | | | |

| | | | | | | Р | roje | ct Ex | xper | ienc | ce R | equi | irem | ent | S | | | | | | | | | | | | | | | | | | | | | | | | | |
|---|---------------------------------------|--|------------------------------------|---------------------------------|------------------------|--------------------------------------|----------------------|------------------------------|-------------------------------------|--------------------------|------------------------|--|--------------------------------------|-----------------|-------------------------------|--------------------|--------------------------|------------------------------|--|---|---|--|-----------------------------------|---|--|--|---------------------------|--|---|---|-------------------------------|---|--|-----------------------------------|--------------------------------|---------------------------------------|--------------------------------|---|---|---|
| Projects | * Exp. Basis C = Corp P = Personal | ** Additional Info provided In Sections (s) | Abandoned Surface Mine Reclamation | Abandoned Deep Mine Reclamation | Portal / Shaft Closure | Hydrologic / Hydraulic Design /Eval. | Remaining Evaluation | Mine / Refuse Fire Abatement | Subsidence Investigation Mitigation | Hazardous Waste Disposal | Project Specifications | Water Quality Eval. Mitigation / Replacement | Construction Inspection / Management | Water Treatment | Equipment / Structure Removal | Stream Restoration | Geotechnical / Stability | NPDES/Stormwater Preparation | Steven M. Savich, PE – Program Principal | 폴 William D. Neider, PE – Program Manager | ☐ John D. Lasko, PG – Geotechnical & Surface Investigations | □ Don Green, PE – Geotechnical & Surface Investigation | Greg Dillan – Grading & Earthwork | → Michael J. LaMont – Grading & Earthwork | Joe Hlebiczki, PE – Civil Design Plans Specs | □ Lauren Greenfield, PE – Task Order Manager | ு Jeff Weiss - Demolition | $\frac{\mathbb{Z}}{\mathbb{Z}}$ Carl Jeffreys, PE, PG – Liners and Cap Cover | □ Greg Heilman, PE – Task Order Manager | ☐ Joseph Kudritz, PE – Hydrology Stormwater | Brian Baker, PE – E&S NPDES | ☐ Gary Case – Hazardous Material Management | ত Stephen Wiedemer, AICP – Environmental | □ Mark Anderson – Mapping & LiDAR | ☐ John Miller, PLS - Surveying | Jeffrey Frye, PE – Waterline Engineer | Ralph Gromley, PLS - Surveying | ☐ Garey Madey, PE – Construction Services | ு Patrick Fogarty, P.E., P.S. – Surveying | Z Russell E. (Rusty) Hall, PE, PS – Principal |
| 28. Mount Eaton Subsidence Stabilization (ODNR) | C&P | | | | | × | | | * | | × | | | | | | æ | | | | | × | | × | | | | æ | | | | | | | | | | | | |
| 29. No. 4 Reclamation Masontown (WVDEP) | C&P | | × | x | 3¢ | sc. | | | | | 3¢ | ,x | | sc | 3¢ | ,tc | se | | | | | | | × | | | | | | | | | | | | | | | | |
| 30. No. 6 Shaft and Dewatering Pipeline (Cumberland Coal Resources LP) | C&P | | | | × | * | | | | | × | × | | | | | | | | | | × | × | | | | | × | × | | | | | | | | | | | |
| 31. Powell River Ecosystem Restoration, Ely & Puckett Creek, Virginia (USACE) | C&P | | × | × | * | × | | | | × | × | × | | æ | | × | æ | | | | | | | × | | | | × | | | | | | | | | | | | |
| 32. Ruthbelle Refuse Fire (WVDEP) | C&P | | × | | x | × | | × | | | × | | | | × | | × | | | | | | | | | | | | | | | | | | | | | | | |
| 33. Simpson Creek Tipple and Portals Project (WVDEP) | C&P | 17 | × | | × | × | | | | | × | × | | × | × | × | x | × | | sc | | | | | | | | | | | | | | | | | | | | |
| 34. Turnhole Branch Reclamation (WVDEP) | C&P | | | sc | × | sc | × | | | | × | × | | | | | | | | | | | | | | | | | | | | | | | | | | | | |
| 35. Twilight Burning Refuse (WVDEP) | C&P | | × | x | × | × | | × | | | × | × | | × | × | × | × | | | | | | | | | | | | | | | | | | | | | | | |
| 36. US Steel RCRA Closure Plan (USS) | C&P | | | | | × | | | | se . | × | æ | | × | × | | × | × | | | | | | | | | | | | | | | | | | | | | | |
| 37. Waitman Barbe Highwall #1 (WVDEP) | C&P | 17 | * | | × | x | | | | | × | x | | | | | | × | | × | × | | | × | × | | | | | × | | | | | | | | | | |
| 38. Watson Portals & Refuse Reclamation (WVDEP) | C&P | | × | æ | × | x | | | | | × | × | | sc | × | × | sc | | | | | | | × | | | | | | | | | | | | | | | | |
| 39. Wymer Portals and AMD (WVDEP) | C&P | | × | | × | * | | | | | × | x | | × | × |)c | × | × | | | | | | | | | | | | | | | | | | | | | | |
| 40. Mountain View Portals Mine Reclamation | C&P | 15 | × | | × | x | | | × | | × | | | | | | | × | sc | × | | | | × | × | | | | | | × | | | | × | | | | | |

^{*}List whether project experience is corporate or personnel based or both. **Use this area to provide specific sections or pages if needed for reference. ***List Primary Design personnel and their functional capacity for the projects listed.

Program Manager

Title

ABANDONED MINE LANDS (AML) CONTRACTOR INFORMATION FORM

You must complete this form for your AML contracting officer to request an eligibility evaluation from the Office of Surface Mining Reclamation and Enforcement (OSMRE) to determine if you are eligible to receive an AML contract. This requirement can be found under OSMRE's regulations at 30 CFR 874.16. **NOTE:** This form must be signed and **dated within 30 days** of submission to be considered for a current bid.

Part A: General Information

6/22/22 Date

| Business Name: | Michael Baker International, Inc. |
|---------------------|-----------------------------------|
| Tax ID #: | 25-1228638 |
| Address: | 500 Grant Street, Suite 5400 |
| City, State, & Zip: | Pittsburgh, PA 15219 |
| Phone Number: | 724-495-4225 |
| Email Address: | wneider@mbakerintl.com |

Part B: Obtain an Organizational Family Tree (OFT) from the Applicant Violator System (AVS)

If you plan to certify the existing AVS information or submit updates under Part C, you must include an OFT. Instructions for downloading an OFT from the AVS can be found at:

https://www.osmre.gov/resources/forms/OMB1029-0119instructions.pdf

If you require assistance you may contact the AVS Office by phone at: 800-643-9748, or by email at: avshelp@osmre.gov.

Part C: Certifying and updating information in the AVS

| Sel | ect one of the options, follow the inst | cructions for the selected option, sign, and date below. |
|------------|---|--|
| I <u>,</u> | William D. Neider (Print Name) | , have express authority to certify that: |
| | 1. Our business is listed in the AVS this option, you must attach ar | S. The information is accurate, complete, and up to date. (If you select a Entity OFT from the AVS to this form). <u>Do not</u> complete Part D. |
| X | 2. Our business is in the AVS. The attach an Entity OFT from the corrected information. | e information needs to be updated. (If you select this option, you must a AVS to this form). Complete Part D to provide the missing or |
| | 3. Our business is not listed in the the information. | AVS. The information needs to be added. Complete Part D to provide |
| | | |

Will D. Mil.
Signature

Part D: OFT Information

| Contractor's Business Name: | Michael Baker International, Inc. |
|-----------------------------|-----------------------------------|
|-----------------------------|-----------------------------------|

If the current Entity OFT information for your business is incomplete in the AVS, or if there is no information in the AVS for your business, you must provide all of the following information as it applies to your business. Please include additional copies of this page if the space below is not sufficient to capture all information.

- Every officer (President, Vice President, Secretary, Treasurer, etc.);
- All Directors, Partners, and Members;
- All persons performing a function similar to a Director;
- Every person or business that owns 10% or more of the voting stock in your business;
- Any other person(s) who has the ability to determine the manner in which the AML reclamation project is being conducted.
- Please list an end date for any person who is no longer with your business.

| Address: | e end date the same as the name change date. See attached. – Address: |
|-------------------|--|
| City, State, Zip: | City, State, Zip: |
| Begin Date: | |
| End Date: | End Date: |
| % Ownership: | % Ownership: |
| Position/Title: | |
| Phone Number: | Phone Number: |
| Name: | Name: |
| Address: | Address: |
| City, State, Zip: | City, State, Zip: |
| Begin Date: | |
| End Date: | End Date: |
| % Ownership: | % Ownership: |
| Position/Title: | |
| Phone Number: | Phone Number: |

PAPERWORK REDUCTION STATEMENT

The Paperwork Reduction Act of 1995 (44 U.S.C 3501) requires us to inform you that: Federal Agencies may not conduct or sponsor, and a person is not required to respond to, a collection of information unless it displays a current valid OMB control number. This information is necessary for all successful bidders prior to the distribution of AML funds, and is required to obtain a benefit.

Public reporting burden for this form is estimated to range from 15 minutes to one hour, with an average of 30 minutes per response, including time for reviewing instructions, gather and maintaining data, and completing and reviewing the form. You may direct comments regarding the burden estimate or any other aspect of this form to the Information Collection Clearance Officer, Office of Surface Mining Reclamation and Enforcement, 1849 C Street, NW, Room 4559, Washington, DC 20240.



AVS OFT Report - 6/15/2022 10:48:23 AM

Current Report, all persons listed below will have end date of company name change

All OFT's where the selected entity is listed as an entity or related entity Entity Selected (250526) Michael Baker Jr Inc

| Parent Entity | Relationship | Description | Related Entity | % Ownership | Begin Date | End Date |
|-------------------------------|-----------------------|-------------|-----------------------------|-------------|------------|-----------------|
| (250526) Michael Baker Jr Inc | Vice President | | (250562) James W Adams | | 9/2/2010 | |
| (250526) Michael Baker Jr Inc | Vice President | Assistant | (250600) Mark D Alisesky | | 9/2/2010 | |
| (250526) Michael Baker Jr Inc | Vice President | Assistant | (250601) Larry J Allen | | 9/2/2010 | |
| (250526) Michael Baker Jr Inc | Vice President | Assistant | (250602) William J Amrhein | | 9/2/2010 | |
| (250526) Michael Baker Jr Inc | Vice President | Assistant | (250603) Michael Arens | | 9/2/2010 | |
| (250526) Michael Baker Jr Inc | Vice President | Assistant | (250604) Jeffrey A Baker | | 9/2/2010 | |
| (250526) Michael Baker Jr Inc | Vice President | Assistant | (250605) Neal L Banerjee | | 9/2/2010 | |
| (250526) Michael Baker Jr Inc | Senior Vice President | Development | (250532) Joseph R Beck | | | |
| (250526) Michael Baker Jr Inc | Senior Vice President | | (250551) Dwight A Beranck | | 9/2/2010 | |
| (250526) Michael Baker Jr Inc | Vice President | | (250563) Michael Brescia | | 9/2/2010 | |
| (250526) Michael Baker Jr Inc | Vice President | Assistant | (250606) Malcolm J Bricks | | 9/2/2010 | |
| (250526) Michael Baker Jr Inc | Vice President | | (250564) Jeffrey J Campbell | | 9/2/2010 | |
| (250526) Michael Baker Jr Inc | Vice President | Assistant | (250607) Travis Clark | | 9/2/2010 | |
| (250526) Michael Baker Jr Inc | Vice President | Assistant | (250608) Mickey Clemmons | | 9/2/2010 | |
| (250526) Michael Baker Jr Inc | Vice President | Assistant | (250609) Stephen Collar | | 9/2/2010 | |
| (250526) Michael Baker Jr Inc | Vice President | | (250565) Michael J Conaboy | | 9/2/2010 | |
| (250526) Michael Baker Jr Inc | Vice President | Assistant | (250610) Michael J Conrad | | 9/2/2010 | |
| (250526) Michael Baker Jr Inc | Vice President | Assistant | (250611) Juan Contreras | | 9/2/2010 | |
| (250526) Michael Baker Jr Inc | Vice President | Assistant | (250612) Tracey S Cullen | | 9/2/2010 | |
| (250526) Michael Baker Jr Inc | Vice President | Assistant | (250613) Brad L Dailey | | 9/2/2010 | |
| (250526) Michael Baker Jr Inc | Vice President | Assistant | (250614) Sam S Darghous | | 9/2/2010 | |
| (250526) Michael Baker Jr Inc | Vice President | | (250566) Jim Deschenes | | 9/2/2010 | |
| (250526) Michael Baker Jr Inc | Vice President | Assistant | (250615) Larry A Diday | | 9/2/2010 | |
| (250526) Michael Baker Jr Inc | Vice President | Assistant | (250616) John C Dietrick | | 9/2/2010 | |
| (250526) Michael Baker Jr Inc | Vice President | | (250534) Sarah D Dines | | | |

Working Directly with AVS for name change and change in persons. With name change all shown in the OFT will have end date the same as the name change date. See attached.



| Parent Entity | Relationship | Description | Related Entity | % Ownership | Begin Date | End Date |
|-------------------------------|--------------------------|-------------|--------------------------------|-------------|------------|-----------------|
| (250526) Michael Baker Jr Inc | Controller | | (250534) Sarah D Dines | | | |
| (250526) Michael Baker Jr Inc | Vice President | | (250567) Beth A Drylie | | 9/2/2010 | |
| (250526) Michael Baker Jr Inc | Vice President | | (250568) Robert O Eck | | 9/2/2010 | |
| (250526) Michael Baker Jr Inc | Vice President | | (250569) Eric D Frary | | 9/2/2010 | |
| (250526) Michael Baker Jr Inc | Vice President | Assistant | (250617) Jeffrey S Gidley | | 9/2/2010 | |
| (250526) Michael Baker Jr Inc | Vice President | | (250570) Denise L Goren | | 9/2/2010 | |
| (250526) Michael Baker Jr Inc | Vice President | Assistant | (250618) Dale L Gray | | 9/2/2010 | |
| (250526) Michael Baker Jr Inc | Executive Vice President | Marketing | (250549) David J Greenwood | | 9/2/2010 | |
| (250526) Michael Baker Jr Inc | Vice President | Assistant | (250644) Russell E Hall | | 9/2/2010 | |
| (250526) Michael Baker Jr Inc | Vice President | Assistant | (250619) Stephen M Hammel | | 9/2/2010 | |
| (250526) Michael Baker Jr Inc | Senior Vice President | | (250648) Robert J Hanson | | | |
| (250526) Michael Baker Jr Inc | Vice President | Assistant | (250620) Bradley J Heigel | | 9/2/2010 | |
| (250526) Michael Baker Jr Inc | Assistant Secretary | Corporate | (250536) Robert Henchbarger | | | |
| (250526) Michael Baker Jr Inc | Vice President | | (250536) Robert Henchbarger | | 9/2/2010 | |
| (250526) Michael Baker Jr Inc | Senior Vice President | | (250553) Jeffrey S Hill | | 9/2/2010 | |
| (250526) Michael Baker Jr Inc | Vice President | | (250571) Robert G Hoffmann | | 9/2/2010 | |
| (250526) Michael Baker Jr Inc | Vice President | Assistant | (250621) Willis S Hood Jr | | 9/2/2010 | |
| (250526) Michael Baker Jr Inc | Vice President | | (250650) Steven A Jimenez | | 9/2/2010 | |
| (250526) Michael Baker Jr Inc | Vice President | Assistant | (250622) Christopher A Johnson | | 9/2/2010 | |
| (250526) Michael Baker Jr Inc | Vice President | Assistant | (250623) Leonard Johnson | | 9/2/2010 | |
| (250526) Michael Baker Jr Inc | Vice President | | (250535) James M Kempton | | | |
| (250526) Michael Baker Jr Inc | Treasurer | | (250535) James M Kempton | | | |
| (250526) Michael Baker Jr Inc | Vice President | | (250572) Gary L Kettler | | 9/2/2010 | |
| (250526) Michael Baker Jr Inc | Vice President | Assistant | (250624) Mark J Knight | | 9/2/2010 | |
| (250526) Michael Baker Jr Inc | Vice President | Assistant | (250625) Ronald W Kretz | | 9/2/2010 | |
| | | | | | | |



| Parent Entity | Relationship | Description | Related Entity | % Ownership | Dogin Data | End Data |
|-------------------------------|--------------------------|---------------------------------|-------------------------------|--------------|------------|----------|
| | | Description | Related Ellitty | 76 Ownership | begin Date | Ena Date |
| (250526) Michael Baker Jr Inc | Director | | (250528) G John Kurgan | | | |
| (250526) Michael Baker Jr Inc | Executive Vice President | | (250528) G John Kurgan | | | |
| (250526) Michael Baker Jr Inc | Manager | Transportation Business Line | (250528) G John Kurgan | | | |
| (250526) Michael Baker Jr Inc | Vice President | Assistant | (250626) Galina Leiphart | | 9/2/2010 | |
| (250526) Michael Baker Jr Inc | Assistant Secretary | Corporate | (250537) Louis Levner | | | |
| (250526) Michael Baker Jr Inc | Vice President | Assistant | (250537) Louis Levner | | 9/2/2010 | |
| (250526) Michael Baker Jr Inc | Vice President | Assistant | (250627) Gregory L Long | | 9/2/2010 | |
| (250526) Michael Baker Jr Inc | Vice President | | (250573) Walter G Lyons | | 9/2/2010 | |
| (250526) Michael Baker Jr Inc | Vice President | Assistant | (250628) William P Macon | | 9/2/2010 | |
| (250526) Michael Baker Jr Inc | Director | | (250527) Bradley L Mallory | | | |
| (250526) Michael Baker Jr Inc | President | | (250527) Bradley L Mallory | | | |
| (250526) Michael Baker Jr Inc | Chief Executive Officer | | (250527) Bradley L Mallory | | | |
| (250526) Michael Baker Jr Inc | Senior Vice President | | (250554) David M Martin | | 9/2/2010 | |
| (250526) Michael Baker Jr Inc | Vice President | | (250574) Christine S Mayernik | | 9/2/2010 | |
| (250526) Michael Baker Jr Inc | Vice President | Assistant | (250629) Willard C McCartney | | 9/2/2010 | |
| (250526) Michael Baker Jr Inc | Vice President | | (250575) David W McFayden | | 9/2/2010 | |
| (250526) Michael Baker Jr Inc | Director | | (250529) H James McKnight | | | |
| (250526) Michael Baker Jr Inc | Executive Vice President | | (250529) H James McKnight | | | |
| (250526) Michael Baker Jr Inc | Corporate Officer | Chief Legal Officer | (250529) H James McKnight | | | |
| (250526) Michael Baker Jr Inc | Secretary | Corporate | (250529) H James McKnight | | | |
| (250526) Michael Baker Jr Inc | Vice President | | (250576) John Mentz | | 9/2/2010 | |
| (250526) Michael Baker Jr Inc | Vice President | | (250577) Keith J Meyer | | 9/2/2010 | |
| (250526) Michael Baker Jr Inc | Vice President | Assistant | (250630) Lois M Muller | | 9/2/2010 | |
| (250526) Michael Baker Jr Inc | Senior Vice President | | (250555) Frederick M Muncy | | 9/2/2010 | |
| (250526) Michael Baker Jr Inc | Vice President | Assistant | (250631) Matthew Natale | | 9/2/2010 | |



| Parent Entity | Relationship | Description | Related Entity | % Ownership | Begin Date | End Date |
|-------------------------------|--------------------------|-------------|--------------------------------|-------------|------------|-----------------|
| (250526) Michael Baker Jr Inc | Vice President | Assistant | (250632) Gary J Nelson | | 9/2/2010 | |
| (250526) Michael Baker Jr Inc | Vice President | Assistant | (250633) Colin Olness | | 9/2/2010 | |
| (250526) Michael Baker Jr Inc | Vice President | | (250578) Fernando Pasquel | | 9/2/2010 | |
| (250526) Michael Baker Jr Inc | Vice President | | (250579) David W Pellizzari | | 9/2/2010 | |
| (250526) Michael Baker Jr Inc | Senior Vice President | | (250556) George M Perinis | | 9/20/2010 | |
| (250526) Michael Baker Jr Inc | Vice President | Assistant | (250634) Anthony Pisano | | 9/2/2010 | |
| (250526) Michael Baker Jr Inc | Vice President | | (250580) Douglas J Plasencia | | 9/2/2010 | |
| (250526) Michael Baker Jr Inc | Vice President | | (250581) Paul N Pridcaux | | 9/2/2010 | |
| (250526) Michael Baker Jr Inc | Vice President | Assistant | (250635) R Scott Quast | | 9/2/2010 | |
| (250526) Michael Baker Jr Inc | Vice President | | (250591) Garry W Rice | | 9/2/2010 | |
| (250526) Michael Baker Jr Inc | Vice President | | (250592) Richard A Robyak | | 9/2/2010 | |
| (250526) Michael Baker Jr Inc | Senior Vice President | | (250557) Albert V Romano | | 9/2/2010 | |
| (250526) Michael Baker Jr Inc | Senior Vice President | | (250558) Charles M Russell | | 9/2/2010 | |
| (250526) Michael Baker Jr Inc | Vice President | Assistant | (250636) Andrea L Ryon | | 9/2/2010 | |
| (250526) Michael Baker Jr Inc | Vice President | Assistant | (250637) Robert Schlesinger | | 9/2/2010 | |
| (250526) Michael Baker Jr Inc | Senior Vice President | | (250559) Dwight A Schock | | 9/2/2010 | |
| (250526) Michael Baker Jr Inc | Executive Vice President | | (250649) Richard L Shaw | | | |
| (250526) Michael Baker Jr Inc | Vice President | Assistant | (250638) Victor J Siaurusaitis | | 9/2/2010 | |
| (250526) Michael Baker Jr Inc | Vice President | | (250593) Mike Sidani | | 9/2/2010 | |
| (250526) Michael Baker Jr Inc | Vice President | Assistant | (250639) Jeffrey Sparrow | | 9/2/2010 | |
| (250526) Michael Baker Jr Inc | Vice President | Assistant | (250640) Lori Stump-Ganter | | 9/2/2010 | |
| (250526) Michael Baker Jr Inc | Vice President | | (250594) Frank D Terak | | 9/2/2010 | |
| (250526) Michael Baker Jr Inc | Vice President | Senior | (250654) David P Thompson | | 9/2/2010 | |
| (250526) Michael Baker Jr Inc | Vice President | | (250595) Laura L Toole | | 9/2/2010 | |
| (250526) Michael Baker Jr Inc | Vice President | | (250596) Donald M Treude | | 9/2/2010 | |
| | | | | | | |



| Parent Entity | Relationship | Description | Related Entity | % Ownership | Begin Date | End Date |
|-------------------------------|--------------------------|----------------------|-----------------------------|-------------|-------------------|----------|
| (250526) Michael Baker Jr Inc | Vice President | | (250597) William D Trimbath | | 9/2/2010 | |
| (250526) Michael Baker Jr Inc | Senior Vice President | | (250560) James M Twomey | | 9/2/2010 | |
| (250526) Michael Baker Jr Inc | Vice President | Assistant | (250641) Allen Wainger | | 9/2/2010 | |
| (250526) Michael Baker Jr Inc | Vice President | | (250598) Raymond Wartas | | 9/2/2010 | |
| (250526) Michael Baker Jr Inc | Vice President | Assistant | (250642) AJ Widacki | | 9/2/2010 | |
| (250526) Michael Baker Jr Inc | Vice President | Assistant | (250643) Cory A Wilder | | 9/2/2010 | |
| (250526) Michael Baker Jr Inc | Director | | (250530) Edward L Wiley | | | |
| (250526) Michael Baker Jr Inc | Executive Vice President | | (250530) Edward L Wiley | | | |
| (250526) Michael Baker Jr Inc | Manager | Federa Business Line | e (250530) Edward L Wiley | | | |
| (250526) Michael Baker Jr Inc | Vice President | | (250645) James B Williams | | 9/2/2010 | |
| (250526) Michael Baker Jr Inc | Vice President | | (250599) Steven F Wilson | | 9/2/2010 | |
| (250526) Michael Baker Jr Inc | Senior Vice President | | (250533) Marcia S Wolk | | | |
| (250526) Michael Baker Jr Inc | General Counsel | Assistant | (250533) Marcia S Wolk | | | |
| (250526) Michael Baker Jr Inc | Secretary | Assistant Corporate | (250533) Marcia S Wolk | | | |
| (250526) Michael Baker Jr Inc | Senior Vice President | | (250561) Thomas J Zagorski | | 9/2/2010 | |
| (250526) Michael Baker Jr Inc | Executive Vice President | | (250531) Michael J Zugay | | | |
| (250526) Michael Baker Jr Inc | Chief Financial Officer | | (250531) Michael J Zugay | | | |

Entity #: 25479 Date Filed: 06/30/2015 Pedro A. Cortés Secretary of the Commonwealth

Documentation of name change sent to AVS



PENNSYLVANIA DEPARTMENT OF STATE BUREAU OF CORPORATIONS AND CHARITABLE ORGANIZATIONS

Articles of Amendment-Domestic Corporation

| Name C | T - COL | JNTER | nar | cument will be red ne and address yo left. | | |
|---|--|---|--|--|--------------------------------------|-----------------------|
| City G | 605693 | Zip Code | | Comr ARTICLES O | monwealth of Penns FAMENDMENT-BUS | sylvania INESS 3 I |
| \$70 | | | | | T1518160045 | |
| aphance with | the requirements of t | he applicable provision | s (relating to | articles of ame | ndment), the undersi | gned, |
| | articles, hereby states the | hat: | | | | 7 |
| l. The name of | the corporation is: | hat: | | | | |
| 1. The name of Michael Baker 2. The (a) add commercial correct the f | the corporation is: Jr., Inc. ess of this corporation's registered office provide ollowing information to | s current registered offic der and the county of ver o conform to the records | nue is (the Dep of the Departn | artment is hereby nent): | authorized to | |
| 1. The name of Michael Baker 2. The (a) add commercial correct the (a) Numb | the corporation is: Jr., Inc. ess of this corporation's registered office provide following information to er and Street | s current registered offic ler and the county of ver o conform to the records City | nue is (the Dep of the Departm State | artment is hereby | authorized to County | |
| 1. The name of Michael Baker 2. The (a) add commercial correct the (a) Numb | the corporation is: Jr., Inc. ess of this corporation's registered office provide following information to er and Street | s current registered offic ler and the county of ver o conform to the records City ve, Moon Township, PA | nue is (the Dep of the Departm State | artment is hereby nent): | authorized to | |
| 2. The (a) add commercial correct the (a) Numb | the corporation is: Jr., Inc. ess of this corporation's registered office provide ollowing information to er and Street ss Park 100 Airside Dri | s current registered offic ler and the county of ver o conform to the records City ve, Moon Township, PA | nue is (the Dep of the Departm State | artment is hereby nent): | county Allegheny | |
| 1. The name of Michael Baker 2. The (a) add commercial correct the (a) Numb Airside Busine (b) Name (c/o | the corporation is: Jr., Inc. ess of this corporation's registered office provide ollowing information to er and Street ss Park 100 Airside Dri | s current registered office and the county of vere conform to the records City ve, Moon Township, PA ed Office Provider s incorporated; | nue is (the Dep of the Departm State | artment is hereby nent): | county Allegheny | |

11:59 p.m.

In

The amendment shall be effective on: June 30, 2015

| 6. Check one of the following: The amendment was adopted by the shareholders or not sold to shareholders or not s | s pursuant to 15 Pa. C.S. § 1914(c) or § 5914(b). |
|--|--|
| 5914(a). The amendment was adopted by the board of directors. 7. Check, and if appropriate, complete one of the following. | s pursuant to 15 Pa. C.S. § 1914(c) or § 5914(b). |
| 7. Check, and if appropriate, complete one of the following | |
| | |
| | |
| | · · · · · · · · · · · · · · · · · · |
| \times The amendment adopted by the corporation set forth | |
| The unchange adopted by the corporation, our form | in full, is as follows |
| The name of the corporation is: Michael Baker International | |
| The Registered OFFI & Add ross Is Soo Grant Street, Svite | |
| The amendment adopted by the corporation is set forthereof. | |
| | |
| 8. Check if the amendment restates the Articles: | |
| The restated Articles of Incorporation supersede the o | riginal articles and all amendments thereto. |
| | |
| | |
| | |
| <u>. </u> | |
| | N TESTIMONY WHEREOF, the undersigned orporation has caused these Articles of Amendment to be |
| | igned by a duly authorized officer thereof this |
| : | 30th day of June |
| - | |
| le - | |
| | |
| | |
| · | Michael Baker Jr., Inc. Name of Corporation |
| | A James McKingst. |
| | · I. Whoch I that the |
| - | Signature |
| - | 1. 10110-021 104 100 |
| | day of June, |

Part D list to be added with name change.

Written Consent in Lieu of a Meeting of the Board of Directors of Michael Baker International, Inc. (F/K/A Michael Baker Jr., Inc.)

March 31, 2022

The undersigned, being the Board of Directors (the Board) of Michael Baker International, Inc., a Pennsylvania corporation (the Corporation), pursuant to Section 1727(b) of the Pennsylvania Business Corporation Law and the Corporation's governance documents, hereby consent to and adopt the following resolutions in lieu of a meeting:

Appointment of Officer(s)

WHEREAS, the directors have determined that it is in the best interest of the Corporation to ratify, confirm and approve the appointment of the person(s) to the position(s) set forth opposite their respective names on Exhibit A attached hereto and made a part hereof, and to remove any person(s) not named on Exhibit A attached hereto.

NOW THEREFORE, BE IT RESOLVED, that such person(s) be and hereby are elected to the position(s) set forth opposite their respective names on Exhibit A attached hereto and made a part hereof, to hold such position(s) until the earlier election and qualification of their respective successors or until their earlier resignation or removal (collectively the Appointed Officer(s)), and any person(s) not named on Exhibit A attached hereto, be and hereby is, removed as an Officer of the Corporation;

FURTHER RESOLVED, that all acts previously, concurrently and subsequently taken by the Appointed Officers from the date of his or her assumption to the position to the date hereof in the capacity of the position set forth opposite their respective names are hereby expressly confirmed, ratified, approved and authorized in all respects as actions of the Corporation;

General Authorization

FURTHER RESOLVED, that the Appointed Officer(s) of the Corporation, or any later designated Appointed Officer(s), be, and each of them hereby is, authorized, in the name and on behalf of the Corporation, to take such further actions and to execute and deliver such further instruments, certificates or documents in the name of the Corporation, and to retain such counsel, agents and advisors and to incur and pay such expenses, fees and taxes as shall, in the opinion of such Appointed Officer executing the same, be determined necessary or advisable in order to effectuate or carry out fully the purpose and interest of all of the foregoing resolutions (such determination to be conclusively, but not exclusively, evidenced by taking of such actions or the execution of such instruments, certificates or documents by any such Appointed Officer(s));

FURTHER RESOLVED, that Assistant Secretaries who have been given physical possession of the Corporation's Corporate Seal under the authority of the Secretary of the Corporation are entitled to affix the Corporate Seal on proposal documents, contract documents, and certain other administrative forms that require attestation, provided, however, that such Assistant Secretaries are not authorized to affix the Corporation's Corporate Seal to any stock certificates of the Corporation absent further written approval by the Secretary;

FURTHER RESOLVED, that any actions taken by the Shareholder(s), Director(s), or Officer(s) of the Corporation on or prior to the date of the foregoing resolutions that are within the authority conferred hereby are hereby ratified, confirmed and approved as the act and deed of this Corporation;

FURTHER RESOLVED, that the execution of this Written Consent and delivery thereof by facsimile or electronic signatures shall be sufficient for all purposes and shall be binding upon any party who so executes;

FURTHER RESOLVED, this Written Consent may be executed in two or more counterparts, each of which shall be an original and all of which together shall constitute one and the same Written Consent; and

FINALLY RESOLVED, that an executed copy of this Written Consent shall be filed with the minutes of the proceedings of the Board.

| IN WITNESS WHEREOF, the undersigned have executed this | Written Consent as of the date first above written. |
|--|---|
| 7 | |
| Directors | |
| Ву: | |
| Name: Thomas J. Ampbell | |
| _ | |
| By:Name: Brian A. Lutes | |
| Name: Brian A. Lutes | |
| | |
| By:Name: Daniel J. Kieny | |
| Name: Daniel J. Kieny | |
| | |
| By: | |
| Name: James E. Koch | |
| | |
| By: | |
| Name: John M. Tedder | |
| _ | |
| By:Name: Kenton P. Zinn | |
| Name: Kenton P. Zinn | |

IN WITNESS WHEREOF, the undersigned have executed this Written Consent as of the date first above written.

IN WITNESS WHEREOF, the undersigned have executed this Written Consent as of the date first above written.

EXHIBIT A

Thomas J. Campbell Chairman

Brian A. Lutes President & Chief Executive Officer

Leanna Anderson Executive Vice President & Chief Communications & Marketing Officer

Daniel Kieny Executive Vice President & President, Consulting and Technology Solutions

James Koch Executive Vice President & President, Federal Programs and Services

Penny Mercadante Executive Vice President & Chief Human Resources Officer

John Tedder Executive Vice President & Chief Legal Officer & Secretary

Kenton Zinn Executive Vice President & President, Infrastructure

John Alberghini Senior Vice President & National Market Lead - Navy

Jeffrey Baker Senior Vice President & Office Executive
Steven Barber Senior Vice President & Office Executive

Jeffrey Clevenger Senior Vice President & National Practice Lead - Design Build

John Dietrick Senior Vice President & Program Manager

Malcolm Dougherty Senior Vice President & Regional Director & Assistant Secretary

Beth Drylie Senior Vice President & Regional Market Lead - Federal Markets

Eric Frary Senior Vice President & Office Executive

Andrew Gluck Senior Vice President & Regional Director

George Guszcza Senior Vice President & National Director - Federal Programs and Services

Magdy Hagag Senior Vice President & Regional Director

Todd Heino Senior Vice President & SVP Business Development

John Hurley Senior Vice President & National Market Lead - Army

Brian Kozy Senior Vice President & National Practice Lead - Bridge

Beth Larkin Senior Vice President & Office Executive

David Leach Senior Vice President & National Market Lead - Federal Civilian Programs

Brian May Senior Vice President & National Market Lead - Air Force

Thomas Montgomery Senior Vice President & Regional Director

Carlo Morgano Senior Vice President & ChiefInformation Officer
Fredrick Muncy Senior Vice President & Operations Manager- Water
Degree Piegeler & Agricultus & Ag

Darren Riegler Senior Vice President & Area Executive & Assistant Secretary

Michael Tylman Senior Vice President & Technical Manager - Land Development

Nicolaas Veraart Senior Vice President & National Practice Lead - Planning

Derek Vogelsang Senior Vice President & Senior Vice President - Applied Technology

John Walsh Senior Vice President & Regional Director
Cory Wilder Senior Vice President & Office Executive

Thomas Zagorski Senior Vice President & National Practice Lead - Construction Services

Christopher Alberts Vice President & Office Executive
Michael Arens Vice President & Office Executive

Mohamed Amin Bagha Vice President & Regional Practice Lead - Water

Robert Balanti Vice President & Vice President- Human Resources

William Balentine Vice President & Office Executive

Richard Beck Vice President & Practice Executive - Planning and GIS

James Bell Vice President & Technical Director

Jill Bell Vice President & Vice President, SSC & Treasurer

Jeffrey Bergsten Vice President & Director - Planning, Traffic/ITS - Civil and Environmental

Tanya Bilezikjian Vice President & Office Executive

Vice President & Vice President- DATAMARK

Jason Bivens

Paula Boardman

Vice President & CTS PMO Director

Vice President & Office Executive

Kirsten Bowen Vice President & National Director- Rail & Transit

Albert Bowman Vice President & Office Manager

Vice President & Vice President - National Resilience Lead

Jeff Broadwater

Vice President & Office Executive

Vice President & Office Executive

Michael Bruz Vice President & Practice Executive - Infrastructure

MaryAnne Buvens Vice President & Business Developer - National Market - Federal Civilian

Genevieve Cahill

Joseph Catalano

Vice President & Business Developer

Vice President & Office Executive

Ronald Chaffin Vice President & Practice Executive - Architecture

Joseph Danyo Vice President & Chief Engineer

David Dawson Vice President & Director - Financial Planning & Analysis

Kristy DeChicchis

Vice President & Director - Proposal Development

Scott Delesdernier Vice President & Office Executive

Alison Detar Vice President & Vice President- Marketing

Patricia Dunaway

Vice President & Office Executive

Vice President & Office Executive

Ralph Eberhardt

U S Grant Ervin Vice President & National Geospatial Services Director

Kurt Fritz

Vice President & Office Executive

Vice President & Office Executive

Joseph Gardiner

Vice President & Director - Construction Services

Vice President & Office Executive
Steven Gravlin

Dale Gray

Lydia Grose

Vice President & Office Executive
Vice President & Office Executive

Wice President & Vice President- Health and Safety

Matthew Guard

Russell Hall

Mary Jo Hamman

Vice President & Office Executive

Vice President & Office Executive

John Harris Vice President & Technical Manager - Water

Dwain Hathaway Vice President & Office Executive

James Haughey

Vice President & Department Manager - Land Development

Vice President & Regional Practice Lead - Transportation

Steven Huff

Vice President & Vice President- Business Development - West Region

Keith Jones
Vice President & Divisional Chief Financial Officer
Vice President & National Broadband Services Director
Mark Kistler
Vice President & Regional Practice Lead-Aviation

Kyle Kramer

Vice President & Office Executive

Vice President & Director - Planning

Patrick Leach Vice President & Practice Executive - Construction Services

David Liebgold

Trudi Lim

Vice President & Office Executive

Vice President & Office Executive

Michael Lincheck
Vice President & Practice Executive - Planning
Vice President & Operations Manager - Infrastructure

Stephanie Long Vice President & Vice President - Financial Planning & Analysis

Alicia McConnell Vice President & National Aerial Technologies Director

Saul Mellman

Vice President & Director - Transportation

Vice President & Operations Manager

Vice President & Business Developer - Structures

Bradley Mielke

Vice President & Office Executive
Kenneth Mobley

Aaron Morris

Lois Muller

John Nagle

Vice President & CTS Operations Director

Vice President & Project Manager - Architecture

Vice President & Department Manager- Water

Vice President & Director - Architectural Engineering

Randal Nelson

Vice President & Director - Architecturar Engineering

Vice President & Project Manager- Land Development

Vice President & National Market Lead - DOE
Kevin Owens

Vice President & Office Executive
Loma Parkins

Vice President & Vice President - Corporate Communications
Brian Peiritsch

Vice President & Office Executive

Douglas Peterson

Sarat Peyyeti

Vice President & Office Executive

Vice President & Corporate Controller & Assistant Treasurer

Adam Phillips

Robert Pitchford

Jeffrey Polenske

James Porter

Stephen Pouliot

Philip Quillin

Vice President & Office Executive

David Reel

Brian Rider

Alfonso Riera

Thomas Ritz

Vice President & Regional Practice Lead - Planning

Vice President & Vice President- Talent Acquisition

Vice President & Regional Market Lead - Army

Vice President & Regional Practice Lead - Bridge

Vice President & Regional Practice Lead - Bridge

Vice President & Department Manager- Construction Management

Jade Rung Vice President & National Market Lead - Inter-Agency

Brian Russell Vice President & Office Executive

Joseph Salvadori Vice President & Practice Executive - Bridge

Vice President & Practice Executive - Land Development and Infrastructure
Steven Savich

Nasser Seyedmadani

Mohiuddin Shaik

Vice President & Office Executive
Vice President & Office Manager

Raymond Shrift

Vice President & Director- Contracts and Procurement & Assistant Secretary

Vice President & Business Developer - Transportation

Peter Sipes Vice President & Office Executive
Wichael Stengel Vice President & Office Executive

Vice President & Regional Practice Lead - Bridge
Vice President & Director Business Analytics
Lori Stump
Vice President & Regional Practice Lead - Water

Christopher Tagert

John Tanner III

Scott Taylor

Vice President & Office Executive

Vice President & Project Manager- Water

Vice President & Office Executive

Andrew Thomas

Vice President & Vice President - Design Build Delivery

Helen Tison

Vice President & Office Executive

Vice President & Business Developer

Vice President & Business Developer

Vice President & Practice Executive -Transportation

John Tricini

Lawrence Truman

Vice President & Department Manager - Suivey/Mapping

Vice President & Department Manager - Architecture David Tudryn Vice President & Regional Practice Lead - Bridge

Philip Walker Vice President & Chief Information Security Officer & Enterprise Architect

James Waters

Vice President & Office Executive

Vice President & Office Executive Quintin Watkins

Vice President & Vice President- Director of Process Improvement Kirk Weaver

Vice President & Regional Practice Lead - Planning Laura Weis

Craig Wenger Vice President & Department Manager- Planning Stephen Wragg Vice President & Director - Transportation

James Yeager

Vice President & Vice President - Talent Management Darcie Zeliesko

Associate Vice President & Technical Consultant - Director of Transportation Cannelo Acevedo

Associate Vice President & Proposal Manager Angela Adam Associate Vice President & Office Executive Kevin Anderson

Associate Vice President & Technical Manager - GIT Michael Anderson

Associate Vice President & Director - Emergency Management and Response Allison Andrews

Associate Vice President & Project Manager - Planning Alan Ashimine Associate Vice President & Project Manager - A/E Douglas Barker

Associate Vice President & Department Manager - Environmental John Bellas Associate Vice President & Department Manager - Traffic

Jessica Belowich Associate Vice President & Department Manager

Joseph Bennett

Associate Vice President & Department Manager - Energy/Telecom Joseph Blickenderfer Associate Vice President & Project Manager- Electrical Design Mark Bodily

Associate Vice President & Project Manager - Civil Richard Bonelli Associate Vice President & Department Manager - Bridge Justin Bouscher

Associate Vice President & Director Christina Brickner

Associate Vice President & Director - Emergency Management and Response Pemille Buch-Pedersen

Associate Vice President & Department Manager - Roadway Todd Buckner Associate Vice President & Department Manager - Transportation Michael Butters

Associate Vice President & Product Director Ashley Buzzeo

Associate Vice President & Technical Manager- Environmental Compliance Christopher Caputi

Associate Vice President & Technical Manager - Oil and Gas Paul Carson Associate Vice President & Sr Business Systems Analyst Karin Cartwright

Associate Vice President & Business Developer Sarah Cathcart

Associate Vice President & Director - Engineering Applications Jessica Chambers

Associate Vice President & Office Manager Richard Chisolm

Associate Vice President & Project Manager- Highway Derek Christianson Associate Vice President & Department Manager - Geotechnical Fatma Ciloglu Associate Vice President & Design Build - Senior Manager Dayle Coburn

Associate Vice President & Director - Transportation Kenneth Collins

Associate Vice President & Department Manager - Cost Management Christopher Conrad Associate Vice President & Department Manager - Transportation Jeremy Curtis Associate Vice President & Department Manager - Pipelines Gracia de la Pena

Associate Vice President & Department Manager Collin Dev Associate Vice President & Database Manager Jamie Dodd

Associate Vice President & Director - Public Engagement Leanne Doran Associate Vice President & Director Federal Contracts Craig Duppstadt

Associate Vice President & Department Manager-Municipal Engineering Sannad Farjo

Associate Vice President & CTS Program Manager

Associate Vice President & Department Manager - Planning and Urban Design

John Craig Fennell

Associate Vice President & Department Wanager - The Associate Vice President & CTS Program Manager

Kathryn Field

Associate vice President & C15 Program Manager

Gavin Fitzsimmons

Associate Vice President & Project Manager - Building Design

Mary Flynn Associate Vice President & Department Manager - Construction Services

Associate Vice President & Technical Manager

Associate Vice President & Department Manager - Transportation Planning

James A Frazier

David Frey

Christopher Friel

Sylvester Frye

Laurence Gale

Associate Vice President & Director - Transportation

Associate Vice President & Public Safety GIS Market Maker

Associate Vice President & Department Manager - Highway

Associate Vice President & Department Manager - Environmental

Robert Hans Associate Vice President & Office Executive

Kyle Harper Associate Vice President & Department Manager - Transportation

Associate Vice President & Director - Planning

Associate Vice President & Project Manager- Planning
Max Heckman

Associate Vice President & Department Manager - Land Development

Jared Heiner

Gary Heisler

J Brad Homan

Associate Vice President & Department Manager - Water

Associate Vice President & Regional Aviation Lead

Associate Vice President & Office Executive

William Hoose

Associate Vice President & Business Developer

Michele Horak

Angela Howell Associate Vice President & Department Manager - Construction Inspection

Chadwick Huffines

Kevin James

Carl V Jeffreys

Associate Vice President & Office Executive

Associate Vice President & Director - Highway

Associate Vice President & Program Manager

Associate Vice President & Department Manager - Environmental Compliance

Philip Jutko
Chadi Karam
Nagnath Kasbekar
James Katsafanas
Fareeha Kibriya
William Kontess

Associate Vice President & Director - Aviation Planning
Associate Vice President & Department Manager - Civi I
Associate Vice President & Department Manager - Structures
Associate Vice President & Assistant Program Manager
Associate Vice President & Department Manager - Planning
Associate Vice President & Project Manager - Architecture

Associate Vice President & Department Manager - Bridge & Tunnel Inspection
William Kristoff

Associate Vice President & Technical Manager - Civil
Michael Kuchera

Associate Vice President & Director - Architecture

Associate Vice President & National Director - Rail & Transit

William Lindenbaum

Associate Vice President & Office Executive

Associate Vice President & Department Manager - Surface Water
Associate Vice President & Department Manager - Transportation

Marc Luiken

Associate Vice President & Director - QA/QC

Rebecca Lyne

Associate Vice President & Department Manager - Construction Services

Gary Madey

Associate Vice President & Department Manager- Water

Joseph Maiorana Associate Vice President & Department Manager - Construction Management

Jeffrey May

Associate Vice President & Office Manager

Tammy McAllister

Associate Vice President & Global Payroll Manager

Associate Vice President & Director Project Delivery Excellence
Paul McGuinness
Carlos Mendoza
David Mercier

Associate Vice President & New England Chief Engineer
Associate Vice President & Department Manager - Water
Associate Vice President & Department Manager - Water Quality

Michael Meyer Associate Vice President & Assistant General Counsel

Regan Miller

Peter Minegar

Bryan Mouser

Robert Murphy

Associate Vice President & Director of Business Development
Associate Vice President & Department Manager - Planning
Associate Vice President & Director - Transportation
Associate Vice President & Director Business Development

Robert Myers Associate Vice President & Business Developer

Sunita Nadella

Muthukumar Narayanaswamy

Mark J Nellas

Associate Vice President & Transportation Market Lead

Associate Vice President & Operations Manager - Innovation

Associate Vice President & Manager- Enterprise Resource Planning

Tracy Nelson

Associate Vice President & Department Manager - Planning
Associate Vice President & Regional Practice Lead - Federal
Associate Vice President & Project Manager - Transportation
Pawel Paszczuk

Janine Pelekoudas

Associate Vice President & Project Manager - Architecture
Associate Vice President & Director - Proposal Development

Joseph Pirilla Associate Vice President & Director - Financial Planning & Analysis

Associate Vice President & Department Manager- Water

Matthew Ponce

Associate Vice President & Department Manager - Aviation

William Pope
Associate Vice President & Department Manager- Land Development
Associate Vice President & Department Manager - Program Management

R Scott Quast Associate Vice President & Operations Manager - Water

Brandon Reyes
Associate Vice President & Department Manager - Transportation
Rachael Richter
Associate Vice President & Department Manager - Planning

Jeffrey Roberts Associate Vice President & Office Manager

Steven Ross Associate Vice President & Department Manager - Architecture

Amy Ross Associate Vice President & Proposal Manager

Associate Vice President & Technical Manager - Right of Way
Nabaz Saieed
Momeilo Savovic

Associate Vice President & Department Manager - Transportation
Associate Vice President & Department Manager - Water Resources

Curtis Schaffner Associate Vice President & Assistant General Counsel

Jon Schelkoph Associate Vice President & Department Manager - Highway

Sonja Simpson Associate Vice President & Office Executive

Steven Slocum Associate Vice President & Department Manager - Survey/Mapping

Gregory Smay
Associate Vice President & Director of Tax
Paul Snead
Associate Vice President & Office Manager

Associate Vice President & Department Manager - Aviation

Associate Vice President & Department Manager - Transportation

Associate Vice President & Director - Architectural Engineering

Associate Vice President & Project Manager - Transportation

Associate Vice President & Project Manager - Transportation

Associate Vice President & Project Manager - Environmental

Associate Vice President & Tech Consultant II PT-Temp

Associate Vice President & Department Manager - Program Management

Matthew Stewart

Leigh Tewinkle

Associate Vice President & Director - PMO

Associate Vice President & Office Executive

Daniel Thornhill

Julie Thurman

Eddie Torres

Associate Vice President & Director - Transportation

Associate Vice President & Department Manager - Planning

Associate Vice President & Department Manager - Water Quality

John Trapp

Associate Vice President & Director- Planning

Troy Truax

Colleen Turner

Associate Vice President & Senior Project Manager - Planning

Spencer Uminski Associate Vice President & Department Manager - Building Design (CSA)

Marc Violett
Martin Wade
Associate Vice President & Department Manager - Traffic
Martin Wade
Lori Wade
Associate Vice President & Department Manager - Planning
Associate Vice President & Department Manager - Water
Associate Vice President & Department Manager - Aviation

Scott Wardle Associate Vice President & Department Manager - Construction Services

Albert Warot Associate Vice President & Technical Manager - Planning
Nicole Whitehead Associate Vice President & Director - Learning & Development

Dawn Wilson Associate Vice President & Department Manager - Transportation Planning

Kenneth Wing Associate Vice President & Department Manager - Transportation

Katherine Wrenshall Associate Vice President & Assistant General Counsel

Angela R. Logan

Terri A. Vojnovich
Pam Warfield

Assistant Secretary
Assistant Secretary
Assistant Secretary