

The following documentation is an electronicallysubmitted vendor response to an advertised solicitation from the *West Virginia Purchasing Bulletin* within the Vendor Self-Service portal at *wvOASIS.gov*. As part of the State of West Virginia's procurement process, and to maintain the transparency of the bid-opening process, this documentation submitted online is publicly posted by the West Virginia Purchasing Division at *WVPurchasing.gov* with any other vendor responses to this solicitation submitted to the Purchasing Division in hard copy format.

NOASI	S		. December			Home & Personaliz	e Accessibility	App Help	Abou
ome, Alisha S Pettit citation Response(SR) Dept: 0313	ID: ESR04142200000063	51 Ver.: 1 Function:	New Phase: Final	ent   Budgeting   Accounts R Modified by batch , 04/14/		Accounts Payable			
Header 🖗 1									
eneral Information Contact	Default Values Discount	Document Information	Clarification Request						List Vie
Procurement Folder:	1015139			SO Do	c Code: CE	וכ			
Procurement Type:	Central Purchase Order			S	O Dept: 031	3			
Vendor ID:	000000160372	2		SO	Doc ID: DEF	220000010			
Legal Name:	GAI CONSULTANTS INC			Publishe	d Date: 4/1	3/22			
Alias/DBA:				Clos	se Date: 4/1	4/22			
Total Bid:	\$0.00			Close	e Time: 13:	30			
Response Date:	04/14/2022				Status: Clo	sed			
Response Time:	In the second			Solicitation Desc	ription: Al	/L/EOI Carbondale (Hill) Porta	als Phase II		
Responded By User ID:	GAIConsultants	2					11.		
First Name:	Charles			Total of Header Attach	ments: 1				
				Total of All Attach	ments: 1				
Last Name:	Straley								
Email:	c.straley@gaiconsultants.co								
Phone:	681-245-8866								



Department of Administration **Purchasing Division** 2019 Washington Street East Post Office Box 50130 Charleston, WV 25305-0130

# State of West Virginia **Solicitation Response**

Proc Folder:	1015139		
Solicitation Description:	AML/EOI Carbor	idale (Hill) Portals Phase II	
Proc Type:	Central Purchase	e Order	
Solicitation Closes		Solicitation Response	Version
2022-04-14 13:30		SR 0313 ESR0414220000006351	1

VENDOR					
000000160372 GAI CONSULTANTS INC					
Solicitation Number:	CEOI 0313 DEP2200000010				
Total Bid:	0	Response Date:	2022-04-14	Response Time:	08:04:45
Comments:					

FOR INFORMATION CONTACT THE BUYER Joseph E Hager III (304) 558-2306 joseph.e.hageriii@wv.gov Vendor Signature X FEIN# DATE All offers subject to all terms and conditions contained in this solicitation

Line	Comm Ln Desc	Qty	Unit Issue	Unit Price	Ln Total Or Contract Amount
1	EOI Engineering Design Services				0.00
Comm	Code Manufacture	r	Specification	on	Model #

81100000

# Commodity Line Comments:

# Extended Description:

EOI Engineering Design Services



Charleston Office 500 Lee Street East, Suite 700 Charleston, West Virginia 25301 T. 304.926.8100 F. 304.826.8180

April 14, 2022

Joseph E. Hager III Senior Buyer State of West Virginia Department of Administration, Purchasing Division 2019 Washington Street East Charleston, West Virginia 25305

Expression of Interest Carbondale (Hill) Portals Phase II Project Solicitation Number: CEOI 0313 DEP220000010

Dear Mr. Hager:

GAI Consultants, Inc. (GAI) welcomes the opportunity to provide our Expression of Interest (EOI) to the West Virginia Department of Environmental Protection, Division of Land Restoration, Office of Abandoned Mine Lands and Reclamation (WVDEP-DLR-AML) to provide engineering design services for the Carbondale (Hill) Portals Phase II Project (Project), per the State's Solicitation No. CEOI 0313 DEP2200000010. Our EOI concisely addresses the issues indicated in the State's Centralized Expression of Interest (CEOI) dated March 22, 2022. GAI believes our Team is exceptionally qualified to meet the needs of this Project based on the following considerations:

- GAI understands the importance of this Project to the WVDEP-DLR-AML, and we are dedicated to making the Carbondale (Hill) Portals Phase II Project a **top priority**.
- Expertise in Geotechnical Engineering and Drainage Design, Bank Stabilization, and Stream Restoration Projects. Since 1958, GAI has established itself as a premier full-service engineering and consulting firm specializing in foundation and soil mechanics engineering. Our drainage design project experience is exemplary and includes design of drainage conveyances, drainage channels, drainage structures, and drainage control measures; installation of mine drainage structures; diversion channel construction; erosion and sediment control; access road construction; permitting services; and revegetation. GAI's bank stabilization and stream restoration experts are experienced with both unique and common problems caused by stream bed and bank degradation. Our professionals are experts at designing and permitting bank erosion and washout; sediment and debris jamming; and undersized culverts resulting in instabilities.
- Local Presence. GAI has two offices located within the State of West Virginia, including Charleston and Bridgeport. GAI's Charleston Office is located within a 10-minute drive of WVDEP-DLR-AML's Headquarters, located in Downtown Charleston, West Virginia and is approximately 30 miles from Carbondale, West Virginia. GAI's Bridgeport Office is located in the same complex as the WVDEP-DLR-AML's Bridgeport Office. We are familiar with the region and have a thorough understanding of abandoned mine lands projects. GAI's Charleston Office has provided the State with quality engineering services for the abatement of problems arising from Abandoned Mine Lands since opening in 1985.
- Key Personnel. GAI's proposed Project Manager, Jason Gandee, has over 14 years of engineering experience and has worked on over 25 reclamation projects for the WVDEP-DLR-AML, where he was responsible for site reconnaissance, monitoring subsurface exploration drilling, preliminary and final design drawings, technical specifications, engineer's cost estimates, and conducting prebid and pre-construction meetings with contractors. Project Advisor, Charles Straley, PE, PLS, MS, is a licensed Professional Engineer (PE) and Professional Licensed Surveyor (PLS) in West Virginia with over 35 years of experience specializing in project management and geotechnical engineering services for over 95 WVDEP mine reclamation projects throughout West Virginia. GAI's top performers specializing in Geotechnical Engineering, Mine Portal Reclamation, Drainage Control, Erosion and Sediment Control, and Bank Stabilization and Channel Restoration, in addition to our top Geologists, Hydrologists, Biologists, and Design Staff, will be provided to the WVDEP-DLR-AML for this important Project. Additionally, GAI has nine staff in our Charleston and Bridgeport, West Virginia Offices who are licensed Professional Engineers in West Virginia.

We look forward to the opportunity to work with the State of West Virginia and the WVDEP-DLR-AML on this important Project. Should you have any questions or would like to speak with us about our EOI or services, please feel free to contact Project Manager, Jason Gandee, at 681.245.6484, or Project Advisor, Charles Straley, at 681.245.8866 or via email at C.Straley@gaiconsultants.com.

Sincerely, GAI Consultants, Inc.

Jason Gandee Project Manager

JG:CFS/mdw

GAI Project #R210672.07

Charles Straley, PE, PLS, MS Senior Engineering Manager



# **EXPRESSION OF INTEREST**

# Carbondale (Hill) Portals Phase II Project

Solicitation Number: CEOI 0313 DEP2200000010 April 14, 2022

GAI Project No. R210672.07

# Prepared for: **State of West Virginia**

Department of Administration, Purchasing Division 2019 Washington Street East Post Office Box 50130 Charleston, West Virginia 25305-0130 Attn: Joseph E. Hager III, Senior Buyer

# Prepared by:

**GAI Consultants, Inc.** 500 Lee Street East, Suite 700 Charleston, West Virginia 25301 304.926.8100 | gaiconsultants.com



# TABLE OF CONTENTS

TITLE	PAGE NO.
INTRODUCTION	1
QUALIFICATIONS AND EXPERIENCE	2
SPECIALIZED EXPERIENCE FOR ABANDONED MINE LANDS	2
GEOTECHNICAL AND SOIL MECHANICS EXPERIENCE	3
RESTORATION, MITIGATION, AND STABILIZATION EXPERIENCE	4
CONSTRUCTION ENGINEERING AND INSPECTION EXPERIENCE	5
PROPOSED SUBCONSULTANTS	5
KEY PERSONNEL EXPERIENCE	6
PROJECT EXPERIENCE	9
REFERENCES	22
PROJECT MANAGEMENT PLAN, QUALITY, AND COST CONTROL	23
REQUIRED SOLICITATION DOCUMENTS	25
SIGNED ADDENDA #1, #2, AND #3	26
ASSUMPTIONS AND UNDERSTANDINGS	26
HEALTH AND SAFETY	26
CLOSING	26

# FIGURE

FIGURE 1 - PROJECT ORGANIZATIONAL CHART	24
APPENDICES	

APPENDIX A - WVDEP ABANDONED MINE LANDS EXPERIENCE
APPENDIX B - KEY PERSONNEL RESUMES
APPENDIX C - SIGNED SOLICITATION CEOI 0313 DEP2200000010
APPENDIX D - SIGNED ADDENDA #1, #2, AND #3

# INTRODUCTION

GAI began providing personalized consulting services in soil mechanics and foundation engineering services in 1958 in Pittsburgh, Pennsylvania. By steadily broadening our range of services and expanding our office locations throughout the United States, GAI has evolved into a premier employee-owned, award -winning, full-service engineering, environmental, and planning consulting firm. Today, through growth, acquisition, and much success, GAI has over 700 employees in 24 office locations, spanning across 12 states throughout the Northeast, Midwest, and Southern United States (U.S.), including offices in Charleston and Bridgeport, West Virginia.

GAI is a highly focused firm specializing in all aspects of geotechnical engineering and foundation design, in addition to providing engineering services for a wide array of civil and construction monitoring projects. These projects vary from landslide stabilization and restoration, to building foundation designs and evaluations, to site development and restoration, including subsurface investigations and design, surveying, utility relocation, and related activities.

### GAI has worked on over 100 AML projects for the WVDEP since

**1985,** and we have worked on mining-related projects throughout West Virginia and the Northeastern United States for over 63 years. We are familiar with the region and have a thorough understanding of the



regulatory approval process for various types of projects. Our personnel have a thorough knowledge and understanding of West Virginia's geologic and mineral environment, as well as the problems posed by past mining activities and practical methods to alleviate them. With 63 years of experience providing local expertise to worldwide clients in the development, government, energy, transportation, and industrial markets, GAI has the knowledge needed to perform geotechnical engineering services during design and construction phases of various projects for the State of West Virginia

GAI is consistently ranked in **Engineering News Record's (ENR's)** Top 500 Design Firms and Top 200 Environmental Firms. Our commitment to proactive employment of the most proficient and motivated talent helps our clients tackle the ever-changing challenges of our industry, technology, and regulatory practices. In the process, GAI has become an environmental and engineering hub of in-house engineers, geologists, scientists, and other professionals who are always accessible to our clients.

# **GAI ADVANTAGE**

- GAI's AML expert and proposed Project Advisor, Charles Straley, has managed and participated in over 95 WVDEP mine reclamation projects. He has a thorough understanding of WVDEP's guidelines, specifications, and project expectations. GAI's direct knowledge of the WVDEP-DLR-AML program guidelines and personnel will also benefit the Project.
- GAI's proposed Project Manager, Jason Gandee, is currently the project manager for the WVDEP-DLR-AML's Belle (Sneed) Drainage Project. He has worked on over 25 reclamation projects for the WVDEP, where he has been responsible for site reconnaissance, monitoring subsurface exploration drilling, preliminary and final design drawings, technical specifications, engineer's cost estimates, and conducting pre-bid and pre-construction meetings with contractors.
- GAI has two offices located within the State of West Virginia, including Charleston and Bridgeport. GAI's Charleston Office is located within a 10-minute drive of WVDEP-DLR-AML's Headquarters, located in Downtown Charleston, West Virginia. GAI's Bridgeport Office is located in the same complex as the WVDEP-DLR-AML's Bridgeport Office. We are familiar with the region and have a thorough understanding of AML projects.

# **AWARDS**

- GAI received the 2008 Appalachian Region AMR Award for the Pennsylvania Department of Environmental Protection, Bureau of Abandoned Mine Reclamation's Fishing Creek Restoration and Maude Mine Reclamation Project.
- GAI received the 2006 Eastern Region Abandoned Mine Reclamation Award by the Federal Office of Surface Mining and the 2006 Professional Achievement of the Year by the Society of American Military Engineers for the Monongahela South Dangerous Highwall Reclamation Project.
- GAI received the 2003 National Award for Most Outstanding Abandoned Mine Lands Reclamation for the WVDEP-DLR-AML's Ned's Branch Impoundment Project, located in Mingo County, West Virginia. GAI's proposed Project Advisor, Charles Straley, was the Project Manager for this award-winning project. GAI completed the investigation and planning process for the second phase of the project while the first phase was still underway. Embracing the urgency requested by the WVDEP-DLR-AML, GAI provided solutions that re-established the integrity of the impoundment and restored the natural beauty of the site under an accelerated work schedule.

# **QUALIFICATIONS AND EXPERIENCE**

# **Specialized Experience for Abandoned Mine Lands**

GAI has provided a wide variety of services to governmental agencies related to the reclamation of mine land problems. We have also completed numerous projects for the Office of Surface Mining Reclamation and Enforcement (OSMRE) and AML programs in West Virginia, Pennsylvania, Ohio, Maryland, and Virginia. GAI staff has experience in all aspects of mining-related design engineering, geology, hydrogeology, environmental science, economics, transportation systems and land-use planning, structural engineering, engineering mechanics, agronomy, anthropology, archaeology, and various related professional disciplines.

GAI's reputation as one of the nation's foremost authorities on mine stabilization, mine fires, mine reclamation, and acid mine drainage (AMD) remediation is the foundation for the solutions we provide to clients. For over 63 years, we have been delivering premier services - geotechnical investigations, overburden characterizations, mine subsidence evaluations and mine stabilization design, mine shaft backfill operations, underground ventilation studies, mine atmosphere gas characterization, economic studies, risk assessments, AML reclamation studies, and mine fire investigations and abatement.

GAI's broad range of mining engineering, geological, geotechnical, environmental, water, and health and safety related services for mining engineering projects is supported by a dedicated staff of engineers, geologists, hydrogeologists, and environmental specialists. Our design capabilities include mine seals, haul roads, dams and impoundments, sedimentation ponds, coal preparation plants, water control and treatment facilities, acid mine drainage treatment, and waste disposal areas.


### WVDEP-DLR-AML Project Experience

GAI has provided the WVDEP with open-end and individual project contracts since 1984. A complete list of our WVDEP AML project experience is located in **Appendix A**. GAI's WVDEP-DLR-AML project experience includes the following:

- Drainage design and installation
- AMD evaluation and treatment
- Mine portal reclamation
- Burning coal refuse piles, coal seams, and underground mines
- Stream restoration
- Hydrologic/hydraulic design of erosion and sediment control
- Subsidence investigations and stabilization plans
- Coal refuse pile reclamation
- Coal refuse reprocessing evaluations
- Landslide investigations and repair
- Demolitions plans
- Wetlands replacement and development
- Environmental liability assessments
- Soil analysis and revegetation plans
- Water quality surveys and feasibility reports
- Water supply system reviews and designs
- Detailed reclamation plans
- Permitting for deep and surface mine applications
- Subsidence control plans
- Construction monitoring services









# **Geotechnical and Soil Mechanics Experience**

Since 1958, GAI has established itself as a premier engineering and consulting firm specializing in foundation and soil mechanics engineering. Over the following years, GAI has amassed formidable experience in full-scale load testing of foundations, calibrating analytical models, and developing computer programs for designing foundations. Our geotechnical engineers and geologists are highly proficient in the fundamentals of engineering, soil and rock mechanics, foundation and slope engineering, seismic analyses, underground and surface mining, mine fires, and mine subsidence, as well as dam design and inspection.

When structures are built in areas where the uneven rise of expanding subgrades can occur, structural damage that was not anticipated can be a major concern. GAI investigates subgrade movements, determines their causes, and designs repairs that stabilize structures or eliminates the problem.

With proven foundation analysis and design capabilities, GAI also focuses on construction – using detailed quality control procedures to monitor the construction of all types of structures and foundations. As a matter of routine, we perform pile, pier, or plate load-testing, and vibration monitoring. We also conduct pre-blast or pre-driving surveys of facilities near a construction or demolition project to determine the presence of pre-construction damage.

Operating out of 24 office locations throughout the United States, our specialists bring with them a wealth of knowledge from years of academic training, research, and practical field experience – knowledge that is bolstered by expertise from GAI staff members in other disciplines, such as structural engineering, groundwater engineering, and hydrologic/hydraulic engineering.

### **Geotechnical Engineering and Soil Science Specific Capabilities**

- Drainage channel design and construction
- Geologic, subsidence, and landslide assessments
- Landslide and subsidence studies and remediation design
- Subsurface studies, investigations, and stabilizations
- Geologic studies and reconnaissance
- Site characterization and undisturbed soil sampling
- Soil borrow investigations
- Foundation recommendations, design, and research
- Foundation testing, analysis, and detailed design
- Geogrid Reinforced Soil and Mechanically Stabilized Earth (MSE) design
- Slope stability analysis and embankment and cut slope design
- Catastrophic damage inspection and analyses
- Stress capacity investigations
- Shop drawing review
- Soil, rock anchors, and nails
- Concrete, rock, grout, and cone penetrometer testing
- Pile and caisson drilling inspection
- Drilled shaft and grillage design
- Wastewater disposal and agricultural utilization
- Soil improvement techniques
- Geoarchaeology, geomorphology, and pedology
- Construction monitoring









# **Restoration, Mitigation, and Stabilization Experience**

GAI's first step in stream and wetland investigations is to evaluate sites to determine suitability, potential environmental impacts, and engineering constraints. Aquatic resource delineations are conducted in accordance with USACE protocols and appropriate state guidelines. Our staff is thoroughly familiar with federal Section 404 regulatory requirements and state regulatory needs. We have successfully obtained permits for thousands of projects requiring individual or nationwide permits.

GAI initially works with clients to avoid and minimize impacts to streams and wetlands in an effort to eliminate or reduce mitigation requirements. Nonetheless, when viable avoidance options are unavailable and when regulatory drivers necessitate mitigation, GAI will work with clients presenting available options with costs and risks identified, providing our clients with the most up-to-date information to make the most informed decision regarding mitigation. Our environmental specialists help clients find practical solutions for projects that affect streams or wetlands; terrestrial and aquatic biota; and/or RTE plant and animal species. GAI has access to several state and federal resource layers to conduct GIS desktop analysis first, to maximize time efficiency in the field.

In preparing site-specific plans, GAI assists with site selection and land acquisition, ultimately developing conceptual mitigation plans for clients and then agency review and approval that meet sustainable requirements. We conduct resource delineations and functional assessments to assess the quality of existing conditions and predict future function and potential improvement. Overall mitigation strategies and processes involve hydrology assessments, hydraulic engineering, habitat design, permitting, construction monitoring and management, and performance standard monitoring for release and ultimate closure of a site.

Our extensive mitigation work has cultivated an experienced and multi-disciplined team of biologists, environmental scientists, and engineers that work closely with clients to move projects forward. GAI's staff have Rosgen Level IV training and experience in applying Natural Channel Design (NCD) techniques as standalone stream restorations or in conjunction with wetland mitigations. One of the most difficult goals in designing wetlands is maintaining a reliable water supply. GAI's hydrologists and hydraulic engineers work closely with our biologists preparing water budgets, conducting required hydrologic and hydraulic analysis, and assessments of soil, groundwater, and bedrock conditions to create sustainable hydrology for thriving wetlands.

After design, GAI's qualified Team will prepare construction bids and hold mandatory on-site bid meetings to select a qualified contractor. GAI's Team will then work with contractors to ensure resources are built in accordance with specifications and guidelines in the approved permits. Our expert monitoring team will follow up by conducting long-term monitoring of restored, enhanced, and created wetlands and streams effectively to identify and resolve issues.

# **Restoration, Mitigation, and Stabilization Capabilities**

- Cost and risk analysis
- Site selection and land acquisition
- Resource function assessments
- Federal, state, and local permitting
- Stream restoration & wetland design
- Construction monitoring/management
- Pre-construction stake-out and as-built surveys
- Performance standard monitoring
- Hydrology assessments
- Hydraulic engineering
- Conceptual mitigation plans
- Compensatory mitigation plans
- Habitat conservation and mitigation plans
- Adaptive management plans
- Corrective action plans
- Wildlife habitat evaluations







# **Construction Engineering and Inspection Experience**

GAI monitors the daily activities and building materials that are critical to Construction Engineering and Inspection projects with the following in mind—client service, construction integrity, and a successfully completed project. Whether GAI provides transportation construction monitoring, construction engineering and inspection for development, or construction management services for massive energy facility projects, our pool of resident engineers and construction specialists skillfully address the distinct construction challenges of clients in all industries.

GAI's construction professionals test construction material quality, inspect workmanship, and monitor on-site construction safety. Our services often include progress and materials reporting, shop drawing review, plan interpretation, pay request administration, claims and disputes resolution, and more. We follow each stage of construction to verify that the work is executed in accordance with the contract documents, and administer concrete, bituminous material, steel, and soil sample testing.

GAI provides quality control and cost protection throughout the building process so the work meets or exceeds quality standards. Clients' projects are professionally delivered with minimal or no construction delays, cost overruns, or safety violations. GAI's project portfolio includes construction services for major highways and bridges, large-scale site developments, wastewater treatment plants, industrial facilities, and power plants. We specialize in complex, multiphase construction projects for state agencies, municipalities, institutions, private developers, and power providers. Our repeat success is based on building trusted relationships with clients and contractors and helping them meet their project goals.

# Proposed Subconsultants

# EnviroProbe Integrated Solutions - Subsurface Drilling Services

GAI is proposing to use EnviroProbe Integrated Solutions (EnviroProbe) for Subsurface Drilling Services and to assist in engineering and testing services. Founded in 2006, EnviroProbe is a woman-owned small business located in Morgantown and Nitro, West Virginia. EnviroProbe's diverse staff includes engineers, environmental professionals, geologists, scientists, Licensed Remediation Specialists, certified well drillers Licensed Water Well Drillers, equipment operators, inspectors/field technicians, and laborers. EnviroProbe's experienced operators have provided direct-push, environmental drilling, and geotechnical drilling services since 1995. EnviroProbe's staff values industry-leading safety practices holding high standards for both employee and jobsite safety 24/7. EnviroProbe's drillers are certified, and all of their team members undergo strict protocols – ensuring safety is a number one priority at all times. EnviroProbe is a member of ISNetworld, Avetta, PEC Safety, and SafeLandUSA.

# Geotechnics, Inc. - Construction Materials Testing Services

For more than 20 years, projects around the world have been built using Geotechnics, Inc. (Geotechnics). Their Geotechnical laboratories are equipped to handle any testing need, no matter the size or scope. From a few samples with basic classification tests to several hundred samples with a complex series of characterization, compaction, consolidation, strength, and permeability tests. Their extensive facilities enable them to perform a myriad of tests simultaneously on samples of any size and their geotechnical laboratories are home to some of the most comprehensive test equipment in the country. The Geotechnics testing laboratory is recognized as being in compliance with NQA-1-1994 Edition Quality Assurance Requirements for Nuclear Facility Applications. Geotechnics has facilities near Pittsburgh, Pennsylvania; Raleigh, North Carolina; and Nashville, Tennessee.







ENVIROPROBE

INTEGRATED SOLUTIONS, INC

# **Key Personnel Experience**

GAI's key personnel for this Project specialize in mine reclamation projects, including mine portal reclamation, drainage control items, erosion and sediment control, coal refuse reclamation, slope stabilization, stream restoration, geotechnical evaluation, hydrologic and hydraulic analysis, and preparation of construction documents. Our proposed full-service Team is particularly well-suited for this Project due to their previous experience and expertise with AML projects. Resumes of GAI's Project Team are located in Appendix B.

### Jason Gandee - Project Manager

Mr. Gandee is a Senior Project Engineer out of GAI's Charleston Office and is our proposed Project Manager for this Project. He has 14 years of experience specializing in civil engineering design and has been the project engineer for over 25 reclamation projects for the WVDEP, Office of Abandoned Mine Lands. Mr. Gandee's responsibilities have included site reconnaissance to determine the scopes of projects, subsurface monitoring and exploration drilling, preliminary and final design drawings, technical specifications, engineer's cost estimates, and conducting pre-bid and pre-construction meetings with contractors. He also has regulatory agency permitting experience for AML projects, including NPDES construction stormwater permits and United States Corps of Engineers (USACE) regional permits. His experience with special reclamation projects includes developing construction plans to eliminate highwalls, providing hydrologic and hydraulic design to manage stormwater on sites, designing ponds for active treatment, and providing design to regrade refuse piles. Mr. Gandee will serve the WVDEP's interest by coordinating and managing all fiscal and personnel aspects of the Project. He has a thorough understanding of WVDEP guidelines, specifications, and project expectations. Mr. Gandee received his BS in Civil Engineering Technology from West Virginia University Institute of Technology.

# Charles Straley, PE, PLS, MS - Project Advisor

Mr. Straley is a Senior Engineering Manager out of GAI's Charleston Office and will serve as our proposed Project Advisor for this Project. He has over 35 years of engineering experience and is a licensed Professional Engineer (PE) in West Virginia, Ohio, Kentucky, and Indiana; and a Professional Licensed Surveyor (PLS) in West Virginia. Mr. Straley has managed and participated in the design and development of reclamation plans and feasibility studies for over 95 WVDEP mine reclamation projects. He has over 35 years of experience specializing in geotechnical engineering, including all aspects of drainage design, landslide investigations, subsurface exploration, foundation and embankment design, slope stability, material and construction specifications, laboratory testing, and construction administration, management, and monitoring. His management experience, combined with his geotechnical engineering expertise, will aid in the successful completion of this Project in a timely, technically sound, and cost-efficient manner. Mr. Straley is a native of West Virginia and holds an MS in Geotechnical Engineering and a BS in Civil Engineering from The University of Akron.

# **Donald Splitstone, PE - Geotechnical Engineering Lead**

Mr. Splitstone is an Engineering Manager with GAI out of our Cranberry, Pennsylvania Office and will serve as the Lead Geotechnical Engineer for this important Project. He has over 23 years of experience specializing in design and construction of geotechnical engineering projects, including developing geotechnical investigations, treatment schemes, details, plans, and specifications for various design projects. He has also been involved in the analysis, design, and report preparation for a multitude of projects, including shallow and deep (driven and drilled) foundations, various types of retaining walls and support of excavation, embankment and cut-slope stability, landslide investigations and remediations, karst conditions, and flexible and rigid structural pavement. He has experience with design-bid-build, design-build, and accelerated construction project delivery mechanisms. Mr. Splitstone's field and construction experience includes site reconnaissance and inspection for subsurface investigations (sample identification and logging), general construction inspection, forensic investigations, and specialty geotechnical construction. Mr. Splitstone is a licensed PE in West Virginia, Ohio, Pennsylvania, and Florida. His graduate studies were in Geotechnical Engineering at the University of Pittsburgh. He holds a BS in Civil and Environmental Engineering from the University of Pittsburgh, and a BS in Engineering Physics from Miami University in Oxford, Ohio.

# Keith Schoon, PE, MS - Geotechnical Engineering Support

Mr. Schoon is a Project Engineer with GAI out of our Pittsburgh Office and will serve as a Geotechnical Engineer for this Project. He has over 10 years of experience specializing in design and construction of geotechnical engineering projects, including embankment stability analyses and remediation recommendations, seepage analyses, design of deep foundations and retaining structures, and geotechnical investigations. He recently was the Geotechnical Task Manager for the White Avenue Slip Project located in Morgantown, West Virginia. This project required on-site investigations to determine the exact condition and size of the landslide, stabilization of the hillside, road repair, drainage upgrades, and remediation below the slip. His experience includes construction engineering and inspection, plan preparation, guantity take-offs, cost estimating, and report writing. Mr. Schoon is a licensed PE in Pennsylvania. He received his MS and BS in Civil Engineering from The University of Pittsburgh.





# A. Edward Sciulli, PG, PMP - Lead Geologist

Mr. Sciulli is a Senior Hydrogeology Manager with GAI out of our Pittsburgh Office and has 35 years of experience specializing in managing small and large-scale remedial and site investigations, feasibility studies, and geophysical surveys. He is a licensed Professional Geologist in Pennsylvania and New York and has managed numerous AMD watershed assessment projects related to former mining activities. He is highly experienced conducting soil and groundwater evaluation, remediation, aquifer testing, contaminant fate and transport valuations, hazardous and solid waste regulation, and environmental health and safety. Mr. Sciulli also conducts Phase I & II Environmental Site Assessments and is instrumental in designing and implementing site investigations. His experience includes being the Project Manager for AMD impacts within the Upper and Little Schuylkill River for the Schuylkill County Conservation District in Pennsylvania, which received the Governor's Award for Watershed Stewardship. Mr. Sciulli received his BS in Geosciences from The Pennsylvania State University.

# **Richard Ruffolo, PG, MS - Geological Support**

Mr. Ruffolo is a Geological Manager with GAI out of our Pittsburgh Office and has 20 years of geological experience specializing in mine subsidence, with experience in landslide investigations and remediations; subsurface exploration and investigations; foundation and slope stability analysis and design; foundation design; and geotechnical report writing. He is a licensed Professional Geologist in Pennsylvania, North Carolina, and Kentucky. Mr. Ruffolo's AML experience includes assisting with subsurface investigations, hydrogeological site characterizations, and monitoring drilling to identify abandoned deep coal mine conditions for multiple acid mine pollution abatement projects. He also evaluated the possibility of injecting alkaline coal ash into a 537-acre mine to mitigate AMD polluting numerous watersheds. Additionally, he has provided his geological expertise to AML projects throughout West Virginia and Pennsylvania. Mr. Ruffolo received his MS in Geology from Kent State University and holds a BS in Environmental Geology from The University of Pittsburgh.

# Shane Fisher, PE - Civil Engineering Lead

Mr. Fisher is an Assistant Engineering Manager with GAI out of our Bridgeport Office and has 16 years of civil engineering experience. He is a licensed Professional Engineer in West Virginia, Virginia, North Carolina, and Maryland. Mr. Fisher's AML experience includes performing design and cost estimating for AML and industrial wastewater projects. He specializes in environmental permitting for numerous federal, state, and local regulatory agencies. He manages erosion and sediment control, and construction stormwater and roadway permitting projects for GAI. His experience includes designing and analyzing drainage systems, roadways, bridge structures, and sanitary and industrial water and wastewater systems; flood mapping; floodplain compliance; and construction monitoring for disaster-related funds. Mr. Fisher received his BS in Civil Engineering Technology from Fairmont State University.

### Mary Beth Berkes, PE, MS - Civil Engineering Support

Ms. Berkes is an Assistant Civil Technical Leader with GAI out of our Pittsburgh Office and has 13 years of civil engineering experience. She is a licensed Professional Engineer in West Virginia, Pennsylvania, Kentucky, and Ohio and specializes in stream restoration design, stream and wetland mitigation design, hydrologic and hydraulic analyses, inundation studies and investigations, and design of hydraulic structures. She has completed training on Natural Channel Design (Rosgen Levels I through IV), hydrologic and hydraulic permitting and procedures, and advanced HEC-RAS and scour analyses. Ms. Berkes received the prestigious Young Professional of the Year Award in 2018 from the Society of American Military Engineers. She received her MS in Civil Engineering from Oregon State University, and BS in Civil Engineering from The University of Pittsburgh.

# Kerry Frech, PE, MEng - Hydrology and Hydraulics Engineering Lead

Mr. Frech is a Civil Technical Leader in GAI's Pittsburgh Office with over 42 years of hydrologic and hydraulic engineering experience. He is a licensed Professional Engineer in West Virginia and Pennsylvania, specializing in applying hydrologic and hydraulic principles to the development of water- and land-related resources. Mr. Frech has worked on numerous AML reclamation projects for government, and public and private clients, including the Pennsylvania Department of Environmental Protection (PADEP) and the USACE. He has also performed hydrologic and hydraulic analysis for numerous projects in West Virginia for the WVDEP Dam Safety Division and the West Virginia Department of Transportation, Division of Highways (WVDOH). Mr. Frech's project experience ranges from planning and feasibility-level studies to design and the preparation of construction documents, to performing hydrologic and hydraulic modeling. He received his MEng in Environmental Engineering and his BS in Civil Engineering from Cornell University.

### Adam Scheller, PE, MS, MBA - Hydrology and Hydraulics Engineering Support

Mr. Scheller is an Engineering Manager in GAI's Pittsburgh Office with 16 years of experience specializing in hydrology and hydraulics, stormwater management, erosion and sediment control, as well as civil engineering. He is a licensed Professional Engineer in Pennsylvania and provides hydrologic and hydraulic design and analysis for bridges, culverts, channels, ponds, dams, stream encroachments, impoundments, and wetlands. Mr. Scheller's experience includes engineering analysis for stabilization of underground coal mines beneath a proposed waste management facility located in Virginia. He also was responsible for providing engineering services for the Jonathan Run Acid Water Treatment Plant for The University of Pittsburgh, where he assisted in the design of an active treatment system for the project, including design recommendations, calculations, and writing of a specification package. Mr. Scheller received his MBA from Point Park University, and his MS and BS in Civil and Environmental Engineering from The University of Pittsburgh.













# Joseph States, PE, MS - Structural Engineering Lead

Mr. States is an Assistant Engineering Manager in GAI's Cranberry, Pennsylvania Office with 12 years of experience specializing in structural engineering and design of steel and concrete structures, structural assessments, and structural rehabilitation. He is a licensed Professional Engineer in Pennsylvania and Ohio. His experience includes complex steel framing systems, mechanical and electrical equipment support, concrete mat foundations, clarifiers and other environmental concrete structures, retaining wall system design, and building assessment and rehabilitation projects. He is currently working on designing structural elements of the Cresson AMD Drainage Treatment Plant for the PADEP, Bureau of Abandoned Mine Reclamation. This project includes a concrete clarifier, steel mezzanine and pipe bridge, and concrete foundations for various tanks and pieces of equipment. Mr. States received his MS in Structural Engineering from Lehigh University, and his BS in Civil and Environmental Design from Carnegie Mellon University.

# **Alex Cook - Environmental Lead**

Mr. Cook is a Senior Project Environmental Specialist in GAI's Charleston Office with 15 years of experience specializing in environmental and biological surveys and field assessments, including wetland delineations, jurisdictional stream determinations, vegetation surveys, benthic and water quality sampling, fish and herpetology studies, and threatened and endangered species surveys. He is familiar with current West Virginia and federal regulations, including the Section 401 and 404 permitting process [Clean Water Act (CWA)] and Section 7 consultation [Endangered Species Act (ESA)]. His experience includes working with the WVDEP, Division of Water and Waste Management, as the Environmental Lead for the Unknown Tributary #1 of Teter Creek Project, located in Barbour County, West Virginia. He also has implemented and performed bi-annual Narrative Water Quality Assessments (NPDES compliance) for a proposed surface mine project that included habitat assessments, water quality sampling, fish surveys, benthic macroinvertebrate surveys, and geomorphic and sediment transport studies following WVDEP and federal protocols. Mr. Cook received his BS in Biology from West Virginia State University.

### **Terry Queen - Construction Technician Lead**

Mr. Queen is a Lead Construction Technician in GAI's Charleston Office and has over 27 years of construction monitoring and drafting experience. He specializes in construction monitoring for municipal and infrastructure projects, develops preliminary and final designs for site development projects, and prepares construction drawings for highway and bridge projects. Mr. Queen has developed preliminary and final designs for mine reclamation sites in West Virginia and has been the Lead Construction Technician for numerous WVDEP AML reclamation projects. He has also worked on numerous drainage design projects in West Virginia for the WVDEP. His experience includes monitoring drilling activities, providing daily boring logs, and rock coring sampling. Mr. Queen's higher education experience includes Drafting and Design Courses from the West Virginia University Institute of Technology.

### Jeremy Slodowick - Design Lead

Mr. Slodowick is a Senior Lead Designer in GAI's Pittsburgh Office and has 18 years of experience specializing in grading design and developing construction documents, as-built drawings, master plans, surveys, and permit applications, including creating and refining conceptual and construction details. He has in-depth knowledge of AutoCAD Civil3D, as well as AutoTURN, Bluebeam PDF Revu, Adobe Photoshop, MicroStation, and Acrobat. Mr. Slodowick uses CAD software to create surveys, design site layout and grading, and create construction plans, sections, and details. He develops cost estimates, specifications, construction phasing and schedules, interprets municipality and regulatory codes. Mr. Slodowick has also performed construction administration services including project scheduling and quality control for earthwork construction and erosion and sedimentation control. He received his AD in Drafting and Design from ITT Technical Institute.



©2022 GAI Consultants, Inc.







# **Project Experience**

### **Project Profile**

#### **Project Team:** GAI Consultants

**Services:** Design of Drains and Drainage Structures

Installation of Mine Drainage Structures

Site Reclamation

Erosion and Sedimentation Control

Disposal of Mine-Related Debris

Revegetation

Permitting Services

Construction Drawings and Specifications

Access Road Construction

Quality Assurance/Quality Control

#### **Client:**

West Virginia Department of Environmental Protection, Office of Abandoned Mine Lands & Reclamation

#### **Project Manager:**

Charles Straley, PE, PLS, MS GAI Consultants, Inc. 500 Lee Street East, Suite 700 Charleston, WV 26330 T. 304.541.0854 E. c.straley@gaiconsultants. com

# **Route 60 Drainage Design Project**

Smithers, Fayette County, West Virginia





Drainage Discharging into a Stormwater System

GAI provided engineering services to the West Virginia Department of Environmental Protection, Office of Abandoned Mine Lands and Reclamation for the Route 60 Drainage Project, located along U.S. Route 60 in Smithers, Fayette County, West Virginia. The project was located on a hillside slope above numerous businesses and a residential area and consisted of at least seven collapsed and draining portals. Mine drainage has been saturating the area and impacting the businesses and there was also a concern of a potential blowout.

The goal of the project was to provide reclamation for the mine portals and to provide proper drainage. GAI's approach for the control of the portal drainage was to provide mine seals with drainage pipes that discharged into formed channels and a stormwater system that would safely convey the water around the businesses located below the hillside.

GAI's scope of work included installation of temporary shoring and bracing to protect workers; erosion and sedimentation control; installation of mine seals, drains, and other drainage structures; permitting; temporary access roads; quality assurance/quality control; and cleanup of areas upon completion of work. GAI furnished all supervision, labor, plants, power, equipment, and performed all operations in connection with this project.

Key personnel included: Charles Straley - Project Manager.

#### **Project Team:** GAI Consultants

**Services:** Design of Drains and Drainage Structures

Installation of Mine Drainage Structures

Site Reclamation

Erosion and Sedimentation Control

Disposal of Mine-Related Debris

Revegetation

Permitting Services

Construction Drawings and Specifications

Access Road Construction

Periodic Construction Monitoring

Quality Assurance/Quality Control

#### **Client:**

West Virginia Department of Environmental Protection, Office of Abandoned Mine Lands & Reclamation

#### **Project Manager:**

Charles Straley, PE, PLS, MS GAI Consultants, Inc. 500 Lee Street East, Suite 700 Charleston, WV 26330 T. 304.541.0854 E. c.straley@gaiconsultants. com

### **Greystone Mine Drainage Design Project**

Monongalia County, West Virginia



GAI provided engineering services to the West Virginia Department of Environmental Protection, Office of Abandoned Mine Lands and Reclamation for the Greystone Mine Drainage Project, located near Cheat Lake, Monongalia County, West Virginia. Acid Mine Drainage seepage from the highwall benches is causing hot spots in lawns and driveways and has caused flooding during heavy precipitation events.

GAI's scope of work involved providing collection of mine drainage through underdrains, a conveyance drainage system, and site reclamation. The project included installation of temporary shoring and bracing to protect workers; erosion and sedimentation control; proper removal and disposal of mining-related debris and other trash and debris; installation of mine drainage structures; drains and other drainage structures; regrading and revegetating disturbed areas; access road construction; highwall elimination; and cleanup of the areas upon completion of the work. GAI furnished all supervision, labor, plants, power, equipment, and performed all operations in connection with this project.

Design of Drains and Drainage Structures Installation of Mine Drainage Structures Regrading and Soil

Site Reclamation

**Specifications** 

Traffic Control

West Virginia Department of

Environmental Protection,

Office of Abandoned Mine

Charles Straley, PE, PLS, MS

Lands & Reclamation

**Project Manager:** 

GAI Consultants, Inc.

500 Lee Street East,

Charleston, WV 26330 T. 304.541.0854

E. c.straley@gaiconsultants.

Suite 700

com

Control

**Client:** 

Control

Debris Revegetation Permitting Services

**Project Team:** GAI Consultants

Services:

### **Reynoldsville Refuse Design**

Reynoldsville, Harrison County, West Virginia



GAI provided engineering services to the West Virginia Department of Environmental Protection, Office of Abandoned Mine Lands and Reclamation for the Reynoldsville Refuse Design Project, located near Reynoldsville, Harrison County, West Virginia. The goal of the project was to provide regrading and soil covering of the refuse pile, constructing access roads, providing streambank stabilization, sealing the mine portals, providing proper drainage control measures, and revegetating the areas.

GAI's scope of work included design for construction of mine portal seals, bat gates, regrading and soil covering refuse areas, subsurface drainage collection, providing proper drainage control measures, providing streambank stabilization, installation of temporary shoring and bracing to protect workers, erosion and sedimentation control, removal and disposal of mining-related debris, installation of mine drainage structures, regrading and revegetating disturbed areas, installation of mine seals, permitting, construct and maintain temporary access roads, traffic control, and quality assurance/quality control. GAI furnished all supervision, labor, plants, power, equipment, and performed all operations in connection with this project.

**Project Team:** GAI Consultants

#### Services:

Geological Investigations Drainage Channel Design

Landslide Restoration Plan

Site Mapping

Field Survey

Permitting Services

#### **Client:**

West Virginia Department of Environmental Protection, Office of Abandoned Mine Lands & Reclamation

#### **Project Manager:**

Charles Straley, PE, PLS, MS GAI Consultants, Inc. 500 Lee Street East, Suite 700 Charleston, WV 26330 T. 304.541.0854 E. c.straley@gaiconsultants. com



Harrison County, West Virginia



GAI provided engineering services to the West Virginia Department of Environmental Protection, Office of Abandoned Mine Lands and Reclamation, for the Duck Creek (Jenkins) Landslide, located in Harrison County, West Virginia. The project's purpose was to prepare a restoration plan for a landslide located within the Duck Creek watershed that was encroaching upon the Jenkins residence. This seven-acre landslide was threatening the home, water well, and propane tank.

GAI performed site mapping and a detailed geotechnical exploration and developed restoration designs for the landslide. In addition, an existing long culvert was replaced, and a rock channel was designed to protect the residence from future 25-year storm events. Utilizing an innovative and sustainable design approach, GAI was able to minimize stream impacts so only a basic nationwide United States Army Corps of Engineers permit was required. The design did not require simple excavation and called for spoil to be placed in an adjacent area where streams would not be impacted.

GAI identified that the spoil causing the landslide came from a pre-law (prior to 1977) surface mine located uphill from the Jenkins residence. Our proactive approach included investigating an existing surface mine in the same vicinity. The mine owner identified a localized spot within their mine reclamation area that was having drainage issues and agreed to the placement of the landslide spoil at that location.

GAI's proactive approach to the landslide identified an existing mine and linked the landslide to mine spoil. GAI's design will protect the Jenkins residence without impacting ephemeral streams, improve an adjacent mine reclamation area, and replace the landslide material to an elevation close to where it originated years ago.

Key personnel included: Charles Straley - Project Manager.

# **Amigo Portals Design Project**

Raleigh County, West Virginia



GAI provided engineering services to the West Virginia Department of Environmental Protection, Office of Abandoned Mine Lands and Reclamation for the Amigo Portals Project, located near Amigo, Raleigh County, West Virginia. The project included design of drainage conveyances, installation of mine seals, refuse reclamation, streambank stabilization, and revegetation of disturbed areas.

The project consisted of 18 mine portal closures, small areas of exposed refuse, and a streambank which needed stabilized. GAI's scope of work involved designing drainage conveyances, providing stream realignment and streambank stabilization with rock, streambank revegetation, installation of mine seals, refuse reclamation, water quality assessment, soil thickness and soil properties, opinion of probable cost, preparation of construction documents, and performing quality assurance and quality control.

Key personnel included: Charles Straley - Project Manager; and Terry Queen - Construction Technician Lead.

**Project Team:** GAI Consultants

Services: Records Review

Design of Drainage Conveyances

Mine Portal Closures

Installation of Mine Seals

Refuse Reclamation

Stream Bank Stabilization Water Quality Sampling

Revegetation

Permitting Services

Construction Drawings and Specifications

Pre-Bid and Pre-Construction Meetings

Periodic Construction Monitoring

Quality Assurance/Quality Control

#### **Client:**

West Virginia Department of Environmental Protection, Office of Abandoned Mine Lands & Reclamation

#### Project Manager:

Charles Straley, PE, PLS, MS GAI Consultants, Inc. 500 Lee Street East, Suite 700 Charleston, WV 26330 T. 304.541.0854 E. c.straley@gaiconsultants. com

### Laurel Point (Saylor Run Road Slip) Project

Laurel Point, Monongalia County, West Virginia



#### Services:

Geotechnical and Geological Investigations

Subsurface Investigation

Drilling of Borings

Regrading and Drainage Controls for Refuse Piles

Engineering Analysis

Streambank Stabilization

Access Road Construction

Construction Drawings and Specifications

Remediation of Slip

Revegetation Plan

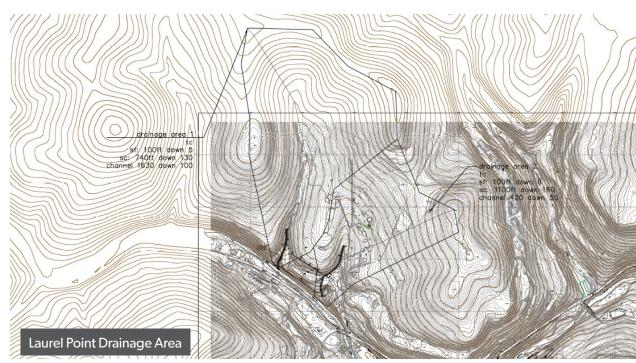
Permitting Services

#### **Client:**

West Virginia Department of Environmental Protection, Office of Abandoned Mine Lands & Reclamation

#### **Project Manager:**

Charles Straley, PE, PLS, MS GAI Consultants, Inc. 500 Lee Street East, Suite 700 Charleston, WV 26330 T. 304.541.0854 E. c.straley@gaiconsultants. com



GAI provided engineering services to the West Virginia Department of Environmental Protection, Office of Abandoned Mine Lands and Reclamation for the Laurel Point (Saylor Run Road Slip) Project, located near Laurel Point, Monongalia County, West Virginia. The project consisted of two sites with areas of exposed coal refuse, including collapsed and open deep mine portals, dangerous highwalls, and mine drainage. A hillside slip occurred at one of the sites, which made West Virginia County Route 19/4 (Saylor Run Road) unstable. The slip along Saylor Run Road was evaluated by GAI and was remediated by removing the material and constructing an engineered fill with a toe and bonding bench system.

GAI's scope included providing stabilization for Saylor Run Road, regrading and providing proper drainage controls for the refuse piles and installing mine seals and bat gates in the open mine portals. Additionally, Saylor Run Road had a bridge crossing over a stream. The slope of the road had experienced sliding into the stream. In order to get materials and equipment to the site, temporary supports were added to the bridge. Streambank stabilization was also provided along the toe of the refuse along the stream to protect it from erosion. For access to the site, access roads were constructed. GAI's scope also included revegetating the area.

# Lynch Run Highwall #6 Reclamation and Design Services

Sand Fork, Gilmer County, West Virginia

#### **Project Team:** GAI Consultants

#### Services:

Highwall Reclamation

Drainage Design

Subsurface Investigation

Mine Seals

Debris Removal

Natural Stream Design

Revegetation

Permitting Services

Construction Drawings and Specifications

Construction Monitoring

#### **Client:**

West Virginia Department of Environmental Protection, Office of Abandoned Mine Lands & Reclamation

#### Project Manager:

Charles Straley, PE, PLS, MS GAI Consultants, Inc. 500 Lee Street East, Suite 700 Charleston, WV 26330 T. 304.541.0854 E. c.straley@gaiconsultants. com



GAI provided engineering services to the West Virginia Department of Environmental Protection, Office of Abandoned Mine Lands and Reclamation for the Lynch Run Highwall #6 Project, located near Sand Fork, Gilmer County, West Virginia. The project consisted of two highwalls, six collapsed and draining portals, refuse located along a stream, and subsidence holes. GAI's scope of work involved providing backfilling the highwalls, seals for the collapsed portals, reclamation of the refuse pile, and controlled drainage, including natural stream design.

GAI developed a subsurface investigation plan to obtain information to evaluate site conditions to allow for a design of a detailed reclamation plan. Test pits were completed in some portal areas to determine the thickness of mine spoil for the reclamation of the highwalls. Access roads and test pit locations were reclaimed, seeded, and mulched upon completion.

A Section 404 permit from the United States Army Corps of Engineers and Section 401 Water Quality Certification from the West Virginia Department of Environmental Protection, Office of Water Resources, was required for potential impacts to the stream between the highwalls after the highwalls were backfilled. To make the site accessible for construction equipment and to tie up-gradient stormwater into this stream, a regional Abandoned Mine Lands permit from the United State Army Corps of Engineers was needed. GAI acted as the West Virginia Department of Environmental Protection's agent and met with representatives from both Agencies to discuss the conceptual design and specific permitting requirements.

GAI provided engineering plans, drawings, and specifications for outlined objectives. A detailed engineer's cost estimated was also developed. GAI attended the on-site pre-bid and pre-construction conferences. Periodic construction monitoring and associated office support was provided by GAI personnel.

#### **Project Team:** GAI Consultants

#### Services: Records Review

Drainage Control Measures

Mine Portal Closures

Surveying

Retaining Wall Installation

Diversion Channel Construction

Subsurface Investigation

Laboratory Testing

Water Quality Testing

Mine Seals

Construction Drawings and Specifications

Construction Monitoring

#### **Client:**

West Virginia Department of Environmental Protection, Office of Abandoned Mine Lands & Reclamation

#### Project Manager:

Charles Straley, PE, PLS, MS GAI Consultants, Inc. 500 Lee Street East, Suite 700 Charleston, WV 26330 T. 304.541.0854 E. c.straley@gaiconsultants. com

# **Oldfield Branch (Hall) Drainage Project**

Naugatuck, Mingo County, West Virginia



GAI provided engineering services to the West Virginia Department of Environmental Protection, Office of Abandoned Mine Lands and Reclamation for the Oldfield Branch (Hall) Drainage Project, located near Naugatuck, Mingo County, West Virginia. The project consisted of five mine portal closures, slip removal, and redi-rock retaining wall construction. The project also included upgrading access to the site and drainage control measures.

GAI's scope of work included providing subsurface investigations of the site to determine a mitigation plan for the landslide; laboratory testing; mine working conditions; sealing four mine portal closures; retaining wall installation; diversion channel construction; water quality testing; engineering plans, drawings, and specifications of the proposed design; engineers opinion of probable construction costs; permitting; pre-bid and pre-construction meetings; and periodic construction monitoring.

# Wheatley Branch (Luthy) Portals Project

Chapmanville, Logan County, West Virginia

# **Project Team:** GAI Consultants

Services: Records Review

Mine Portal Closures

Access Road Construction

Surveying

Drainage Control Measures

Subsurface Investigation

Laboratory Testing

Water Quality Testing

Mine Seals

Construction Drawings and Specifications

Construction Monitoring

#### Client:

West Virginia Department of Environmental Protection, Office of Abandoned Mine Lands & Reclamation

#### **Project Manager:**

Charles Straley, PE, PLS, MS GAI Consultants, Inc. 500 Lee Street East, Suite 700 Charleston, WV 26330 T. 304.541.0854 E. c.straley@gaiconsultants. com



GAI provided engineering services to the West Virginia Department of Environmental Protection, Office of Abandoned Mine Lands and Reclamation for the Wheatley Branch (Luthy) Portals Project located near Chapmanville, Logan County, West Virginia. The project consisted of 29 mine portal closures and included upgrading access to the site and drainage control measures.

GAI's scope of work involved providing preliminary engineering and planning; access road construction; 29 mine seals; providing proper drainage control measures; records review; surveying and reconnaissance; subsurface investigation and laboratory testing; water quality testing; construction drawings and specifications; permitting and miscellaneous clearances; and periodic construction monitoring.

GAI also prepared and obtained a Stormwater National Pollutant Discharge Elimination System Permit; West Virginia Department of Transportation, Division of Highways MM-109 permits; and a non-reporting nationwide United States Army Corps of Engineers 404 permit.

### Unnamed Tributary #1 of Teter Creek In-Lieu Fee (ILF) Mitigation Project

Barbour County, West Virginia



Currently in West Virginia, there is a West Virginia ILF Mitigation Program and subsequent Instrument between the USACE and West Virginia Department of Environmental Protection (WVDEP). In order to provide compensatory mitigation to offset advanced credit sales, WVDEP relies on contractors or other subsidiaries to identify possible mitigation sites, secure initial landowner interest, and prepare a Concept Plan for review by the Department before moving forward.

After proactively working with the WVDEP to identify and verify service areas that require mitigation credits to be offset by advanced credit sales, GAI financed site identification and landowner investigations to secure surface rights on five known parcels owned by one landowner. GAI prepared a Conceptual Mitigation Plan using a mitigation site in the Tygart Valley Watershed, on an Unnamed Tributary (UNT) of Teter Creek, located in Barbour County, West Virginia.

The Project is situated on approximately 500 acres and will encompass approximately 15,400 linear feet of stream proposed to be restored, enhanced, or preserved. An additional 5.4 acres of wetland will be established or enhanced, and another 35 acres of riparian vegetation buffer will be enhanced and protected.

After approval of the Concept Plan by the WVDEP committee board and receipt of a \$5,000 grant, GAI prepared a Mitigation Plan following the Compensatory Mitigation for Losses of Aquatic Resources; Final Rule ("Final Rule") 33 CFR Parts 325 and 332 (USACE) and 40 CFR Part 230 (EPA). The plan provided a summary of the Project's existing conditions and expected mitigation potential based on preliminary West Virginia Stream and Wetland Valuation Metric (SWVM) assessment and credit/debit calculations. Upon approval by the USACE and Interagency Review Team (IRT) of the Conceptual Mitigation Plan, GAI moved forward to collect the baseline data collection, conduct topographic and geomorphic surveys, and hired a subconsultant to fly the site and prepare an aerial with LiDAR and contour mapping.

As part of the scope, GAI will provide construction oversight, conduct the as-built status survey, and proceed to conduct annual monitoring following through project closure.

Key personnel included: Mary Beth Berkes - Stream Restoration Lead; Adam Scheller - H&H Analysis Support; Edward Sciulli - Lead Geologist; Shane Fisher - Civil Engineering Lead; and Alex Cook - Environmental Lead.

**Project Team:** GAI Consultants

Protection

**Client:** West Virginia Department of Environmental

**Completion Date:** Ongoing

Work Tasks: Stream and Wetland Delineations/Restoration

Watershed Analysis

Topographic Surveys

LiDAR and Contour Mapping

Geomorphic Surveys

Plan Development

Permitting

Construction Oversight

As-Built Survey

Annual Monitoring

#### **Client:**

West Virginia Department of Environmental Protection, Division of Water and Waste Management

#### **Project Manager:**

Mary Beth Berkes, PE, MS GAI Consultants, Inc. 385 East Waterfront Drive Homestead, PA 1520 T. 412.399.5321 E. m.berkes@ gaiconsultants.com

**Project Team:** GAI Consultants

Client: Confidential

**Completion Date:** 2019

#### Work Tasks:

Desktop Mitigation and Restoration Plan

Baseline Condition Assessments

H&H Analysis

Stream Design using NCD Techniques - Designed within a Constrained Environment

Federal, State, and Local Permitting

Construction Monitoring

As-Built Survey

Annual Monitoring and Reporting

Status: Monitoring

#### **Project Manager:**

Mary Beth Berkes, PE, MS GAI Consultants, Inc. 385 East Waterfront Drive Homestead, PA 1520 T. 412.399.5321 E. m.berkes@ gaiconsultants.com

#### **Unnamed Tributary of Isaacs Creek Stream Restoration Project**

North-Central West Virginia

GAI assisted in the assessment of resources and the development of compensatory mitigation plans for the impacted resources after the EPA issued a Consent Decree (Decree) to our client for multiple violations of the Clean Water Act during the construction of natural gas well drilling pads and associated facilities throughout West Virginia. Through post-construction site evaluations and forensic delineations, GAI determined that activities associated with this project resulted in impacts to 455-linear feet of perennial stream. Utilizing the West Virginia SWVM as guidance, GAI determined the total debris for the impacts at each site, as well as the required credits to provide enough off-set. Designed within a constrained environment, GAI developed a mitigation and restoration plan which provided enough SWVM credits to offset the debits, resulting in 256-feet of stream restoration. Additional mitigation was provided by the client via allotment of credits from an off-site permitteeresponsible mitigation site within the same watershed.

GAI was involved in baseline condition assessments, H&H analysis, stream design utilizing NCD approaches, and federal, state, and local permitting. During construction, GAI was on-site conducting construction monitoring and completed an as-built survey after construction completion. GAI will conduct annual monitoring and prepare monitoring reports for the next five years, documenting conditions and performance standard compliance.

Key personnel included: Mary Beth Berkes - Stream Restoration Lead; and Alex Cook - Environmental Lead.



Impacted Stream Before Construction



Impacted Stream Post Construction



Impacted Stream Year 2 Monitoring

**Project Team:** GAI Consultants, Inc. West Virginia

**Client:** WACO Oil & Gas

**Completion Date:** 2018

Work Tasks:

Project Coordination and Management

Initial Site Assessment

Baseline and Existing Conditions Analysis

Design and Mitigation Plan Permitting

Construction Documents

Monitoring Status: Ongoing

#### Project Manager:

Mary Beth Berkes, PE, MS GAI Consultants, Inc. 385 East Waterfront Drive Homestead, PA 1520 T. 412.399.5321 E. m.berkes@ gaiconsultants.com



**Unnamed Tributary of Tarkiln Run Stream Restoration Project** 

GAI developed and prepared a stream restoration plan with necessary plan sheets to fulfill the Client's obligations of restoring and monitoring approximately 450 linear feet of ephemeral and intermittent stream. Stream restoration involved reestablishment of channel in a previously filled valley. All streams will be restored to stable pattern, dimension, and profile, providing increased bedform diversity, sediment, transport, and biological lift.

GAI's involvement in the project was from the initial site assessment to providing copies of the final set of drawings and specifications in the final construction package, coordinating directly with the EPA to comply with a Consent Agreement and Final Order.

Permitting included USACE (Section 404) Nationwide Permit 27 for Stream Restoration, WVDEP State General Water Pollution Control Permit, and a Floodplain Permit. The WVDEP General Water Pollution Control Permit application included a completed Notice of Intent form; Project-Specific Erosion and Sedimentation Control Plan Drawings; Stormwater Pollution Prevention Plan, including narrative, figures, and drawings; and Public Notice Sign Figure. A Groundwater Protection Plan was also prepared. GAI managed overall construction being on-site 100 percent of the time for construction observation services. Pre-construction during construction and as-built survey will be conducted by GAI to prepare necessary construction files and asbuilt survey and conditions plan sets. GAI will then lead and conduct annual monitoring and reporting for a minimum of five years after construction.

Key personnel included: Mary Beth Berkes - Stream Restoration Lead; Shane Fisher - Civil Engineering Lead; and Alex Cook - Environmental Lead.

**Project Team:** 

September 2020 Work Tasks:

Management

Plan Permitting

Conditions Analysis

**Project Manager:** 

385 East Waterfront Drive

Homestead, PA 1520

gaiconsultants.com

T. 412.399.5321

E. m.berkes@

**Client:** Confidential

#### **Buffalo Run Culvert Enhancement Project**

West Virginia



The Buffalo Run Culvert Enhancement Project involved conducting stream enhancements within the Buffalo Run stream channel located downstream from the existing 14-foot by 5-foot concrete box culvert. The outflow of the box culvert is slightly elevated over the existing channel and has caused a scour pool and bank erosion to develop on the downstream end of the crossing. As a result, enhancements needed to be installed within the channel immediately below the existing culvert for energy dissipation, including installation of one instream structure for grade control and stream bank stabilization measures.

The Project required temporary impacts to Buffalo Run for the proposed enhancement and restoration activities and therefore required a Section 404 Nationwide Permit 27 (Aquatic Habitat Restoration, Enhancement, and Establishment Activities) with the USACE. E&SC, compost filter sock, and erosion control matting were implemented as prescribed in all obtained and applicable permits to prevent sediment from leaving the site.

Construction occurred during low flow conditions; however, a temporary stream diversion was required and was administered by installing sandbags near the culvert inlet implementing a pump around method. Installation of a large double-drop rock cross vane was then installed with downstream rootwads at the base of the vanes. As an additional habitat feature, natural snags and LWD was installed in the downstream riffle and referred to as a habitat enhancement riffle. Stream banks were then seeded, mulched, and stabilized using erosion control matting. Live stakes and plantings were then installed along the streambanks and upland areas. Additional stormwater drainages were designed and built from the adjacent hillsides and developments.

GAI's involvement in the project was from the initial site assessment to providing copies of the final set of drawings and specifications in the final construction package, coordinating directly with the client, USACE, and USEPA. GAI managed overall construction being on-site for construction observation services. Preconstruction, during construction, and as-built survey will be conducted by GAI to prepare necessary construction files and as-built survey and conditions plan sets.

Key personnel included: Mary Beth Berkes - Stream Restoration Lead; Shane Fisher - Civil Engineering Lead; and Alex Cook - Environmental Lead.

# References

The following are references of GAI clients served in recent years by one or more members of the designated Project Team.

- Jonathan Holbert Southern Region Design Engineer WVDEP, Abandoned Mine Lands & Reclamation Phone: 304.926.0499, ext. 41182 Email: jonathan.r.holbert@wv.gov
- Kristy Rodrigue In-Lieu Fee Project Coordinator WVDEP, Division of Water and Waste Management Phone: 304.574.4465 Email: Kristy.L.Rodrigue@wv.gov
- Doug Smith Assistant General Manager and Chief Engineer Morgantown Utility Board Phone: 304.292.8443 Email: dsmith@mub.org

# PROJECT MANAGEMENT PLAN, QUALITY, AND COST CONTROL

# **Project Understanding**

GAI understands that the WVDEP-DLR-AML is soliciting bids from qualified firms to provide Architectural/Engineering services for the Carbondale (Hill) Portals Phase II Project, located in Carbondale, Fayette County, West Virginia. The purpose of the Project includes providing the following design services:

- Mine portal reclamation;
- Drainage control items;
- Erosion and sediment control;
- Slope stabilization;
- Hydrologic and hydraulic analysis.

GAI understands that the successful full-service design firm is to be licensed in West Virginia and have a successful track record of designing similar projects. Aspects of the design are to include, but not be limited to: Civil, Geological, and Hydrological. We will be responsible for the following:

- Developing construction plans and technical specifications for all aspects to reclaim mine portals, drainage controls, slope stabilization, and erosion and sediment control.
- Obtain all required permits for the Project.

Preliminary design documents will be due 60 days from the issuance of the Purchase Order.

# **Project Approach and Methodology**

GAI strives to perform as an extension of our Client's staff with a service-oriented approach. Our approach is focused on regular and effective communication and to keep the WVDEP-DLR-AML informed of progress and to address Project challenges as they arise. GAI has set forth a number of communication, management, and monitoring systems to handle this Project and we look forward to implementing them on WVDEP-DLR-AML's behalf. GAI's Project Management Plan (PMP) will be used to manage and communicate the Project scope, schedule, and budget to promote successful implementation of the Project. This PMP includes: Project Team Coordination and Scheduling, Quality Assurance/Quality Control, Data Management, and Invoice Management. GAI's proposed Project Organizational Chart is presented in **Figure 1** on the following page.

### **Project Management Plan**

GAI will manage this Project out of our Charleston, West Virginia office, a 10-minute drive of WVDEP-DLR-AML's Headquarters, located in Downtown Charleston, West Virginia, and approximately 30 miles, or a 40-minute drive, from Carbondale, West Virginia. Engineering design work will be performed out of GAI's offices in Charleston, West Virginia; Bridgeport, West Virginia; Pittsburgh, Pennsylvania; and Cranberry Township, Pennsylvania, as required. GAI's office in Charleston will allow for ready access to the Project area.

Project Management will be provided by Mr. Jason Gandee who works out of GAI's Charleston Office. He will be responsible for the day-today management and performance of this Project. He is currently GAI's Project Manager for the WVDEP-DLR-AML's Belle (Sneed) Drainage Project and has previously worked on over 25 AML projects in West Virginia. Mr. Gandee will review the WVDEP-DLR-AML work directive and prepare the Scope of Work and Cost Proposal. A written Proposal, including a detailed cost estimate, (man hours and expenses associated with the Project) will then be prepared and submitted to the WVDEP-DLR-AML for review.

Upon WVDEP-DLR-AML's approval of GAI's Proposal, Mr. Gandee will arrange for the start of the work. Included will be project staffing, arrangement, and detailing of the scope of services to be provided by GAI, and review of the Project budget and schedule. He will generally supervise the work in progress and review work products at intermediate points prior to the submittal to the WVDEP-DLR-AML and will be responsible for maintaining liaison with the WVDEP-DLR-AML Project Manager, including Project status reports, as required.

Mr. Charles Straley, PE, PLS, will act as the Project Advisor, where he will provide his expertise in AML design projects and in the areas of geotechnical engineering, design of drainage conveyances, subsurface investigations, mining, soil and rock mechanics, subsidence exploration, foundation and embankment design, slope stability and landslide engineering, acid mine drainage, water feasibility studies, access for construction, and material construction specifications. Mr. Straley has managed or provided engineering design services for over 95 AML projects for the WVDEP.

GAI's large, full-service, experienced staff permits us to respond quickly, providing flexibility, and includes high level input to the Project's staff from in-house experts. GAI's method of staffing projects, as evidenced by our performance on prior projects for the WVDEP-DLR-AML, is to assign a small team with total responsibility for completion of the work to the Client's satisfaction and budget. Should it be necessary, the GAI Team can draw on the expertise available within GAI's 700+ personnel in one of our 24 office locations.

# FIGURE 1 - PROJECT ORGANIZATIONAL CHART



<u>Notes</u>

\*GAI designated discipline lead



# **Project Team Coordination and Scheduling**

#### **Project Initiation**

GAI will meet with WVDEP-DLR-AML personnel and appropriate Project stakeholders for a kick-off meeting to review the field safety and property access protocols, schedule, points of contact, and coordination and communication systems.

#### **Project Communication**

GAI will participate in routine (typically bi-weekly) conference calls with WVDEP-DLR-AML and Project stakeholders, as required. GAI's Project Manager can lead the calls if requested. GAI will provide a conference call phone number to support the conference calls, which can be conducted using Microsoft Teams, which will allow sharing of the desktop to display data for discussion. During the calls, GAI will update the WVDEP-DLR-AML regarding the status of the Project and to identify information needs or anything that may affect the Project schedule and/or cost.

#### **Project Scheduling**

GAI uses either Primavera, Microsoft Project, or Excel scheduling spreadsheets for critical method scheduling, which tracks deliverables and keeps the project on time and on budget. GAI will work with the WVDEP-DLR-AML to build a baseline schedule. The baseline schedule is then updated on a periodic basis, typically weekly or monthly, depending on the pace of the Project.

#### **Quality Assurance/Quality Control**

#### **Project Controls Group**

GAI has established a Project Controls group to monitor cost and manage reporting. This group utilizes Deltek Vision v7.6, GAI's enterprise management software, to monitor the cost of each project. Scope and budget must be agreed to prior to the task budget entry in Deltek. The Task Budget creation is the end result of the development and distribution of final scope, fee, budget, and schedule with the Project Team. The Task Budget establishes the base line to monitor and measure project progress and financial performance. Task Budget creation includes: Obtaining external scope, budget, schedule, and fee commitments; and distribution of labor, subconsultant/subcontractor fees, and direct expenses for the purposes of establishing baseline or supplemental task budgets using the Deltek Project Planning Module.

#### **Quality Management System**

GAI understands the importance of providing our clients with on-time, cost-effective, high-quality professional services. The continued success of our firm is directly related to our ability to continue to meet the cost, quality, and schedule requirements of our projects. We achieve this goal through our experienced professional staff and by utilizing our QMS. GAI's QMS is based upon a continuously improving project delivery strategy that reflects our client's needs and utilizes current technology. The Project Delivery System provides the quality assurance and quality control functions from project inception through project closeout. The Project Delivery System incorporates processes and procedures that describe how professional services are planned, executed, checked, verified, and delivered to our clients. The system is flexible so that it allows GAI to meet the needs of individual clients.

#### **Data Management**

GAI will store digital information on corporate servers, including Microsoft Office documents, GIS shape files, and PDFs of mapping. GAI will provide a means to share large files with the WVDEP-DLR-AML through the use of a password protected FX site or by providing direct links to files on the server through the use of GAI's Newforma or SharePoint System.

#### **Invoice Management**

To track and manage the Project budgets, GAI proposes to use a Cost Tracking Spreadsheet. GAI will update the Cost Tracking Spreadsheet on a weekly basis, which includes the awarded value for each task, approved change order amounts, current invoice amount, amount invoiced to date, remaining amounts approved, and physical percent complete.

To manage and document the Projects' scope, if activities are determined to be required that are not part of this scope (change orders), GAI will provide work plans to be approved. GAI will incorporate these change orders into the Cost Tracking Spreadsheet as they are approved. GAI's proposed routine conference calls will include a review of the Project budget and change orders, as needed.

# **REQUIRED SOLICITATION DOCUMENTS**

GAI has included the Solicitation Document No. CEOI 0313 DEP2200000010, dated 2022-03-22, in its entirety, signed and notarized, where applicable, as **Appendix C**, and includes the following documents:

- Addendum Acknowledgment Form
- AML Consultant Qualification Questionnaire
- AML and Related Project Experience Matrix
- AML Contractor Information Form
- Purchasing Affidavit

# SIGNED ADDENDA #1, #2, AND #3

GAI has acknowledged receiving Addenda #1 and #2, dated March 22, 2022, and Addendum #3, dated April 13, 2022. We have signed where applicable, per **Appendix D**.

# **ASSUMPTIONS AND UNDERSTANDINGS**

GAI's Scope of Services, Schedule, and Compensation as set forth in this Proposal have been prepared based on the following assumptions and understandings:

- 1. Client will give GAI prompt notice whenever it observes or otherwise becomes aware of any development that affects the scope or timing of GAI's performance.
- 2. Client will examine and provide comments and/or decisions with respect to any GAI interim or final deliverables within a period mutually agreed upon.
- 3. GAI will discuss and formalize the final schedule with the WVDEP-DLR-AML upon Authorization to Proceed.

# **HEALTH AND SAFETY**

GAI believes all employees should go home in the evening just as healthy and safe as they were when they arrived in the morning. GAI is committed to a culture of safety. At GAI, project tasks are completed in accordance with all applicable state and federal regulatory requirements including Occupational Safety and Health Administration (OSHA) standards, client-specific health and safety requirements, and GAI policies and procedures. GAI employees are routinely provided health and safety training, particularly OSHA 10-hour and 30-hour construction awareness and/or SafeLand Training. New employees are introduced to GAI Health and Safety policies during employee orientation. GAI also provides OSHA 40-hour Hazardous Waste Operations and Emergency Response (HAZWOPER) training and the eighthour HAZWOPER refresher classes as needed.

Health and Safety Plans are required to be developed and implemented whenever project staff are expected to conduct fieldwork, as well as whenever site reconnaissance activities expose employees to hazards that must be controlled. The purpose of the Health and Safety Plan is to identify, investigate, and mitigate potential hazards and unsafe conditions en route to/from and at the project site. The Health & Safety Plan defines the specific project tasks and appropriate control measures for safe completion of project tasks through the use of a Job Hazard Safety Analysis process. It also contains information about project personnel; required personal protective equipment; mandatory project staff training; and emergency response information and procedures. This procedure applies to all GAI staff as well as GAI subcontractors.

GAI's Health & Safety Director, William Gourdie, CSP, CET, with over 35 years of experience, is responsible for spearheading initiatives that help GAI comply with all applicable health, safety, and environmental regulations; client requirements; and corporate policies and procedures in order to maintain the safest possible working conditions for all employees. He embodies GAI's commitment to safety by coordinating the development, implementation, and continuous improvement of the company's Health & Safety Program to enhance its effectiveness and improve performance results.

# **COVID-19 Response Plan**

GAI's COVID-19 Committee meets regularly, monitoring conditions. Our goal is to adapt the way we work to help keep our clients, stakeholders, staff, and public safe by incorporating best practices put forth by the Centers for Disease Control (CDC) and other qualified entities. GAI has developed a COVID-19 Response Plan with actions initiated to mitigate the risk of exposure to our employees, subcontractors, and clients, with the goal of maintaining business continuity. GAI has always held safety as the most important of our core values. We are committed and focused on the health and well-being of our employees, our customers, and the communities where we do business.

# CLOSING

The GAI Team is excited about the opportunity to work with the WVDEP-DLR-AML on the Carbondale (Hill) Portals Phase II Project, and we look forward to speaking with you about our experience designing for AML projects in West Virginia. We believe that we can be a strong partner with the WVDEP-DLR-AML, working together towards the success of this and future projects.

Should you have any questions or would like to speak with us about our EOI or services, please feel free to contact Project Manager, Jason Gandee at 681.245.6484, or Project Advisor, Charles Straley, at 681.245.8866.

# **Project Contacts**

Jason Gandee Project Manager/Senior Project Engineer GAI Consultants, Inc. T. 681.245.6484 E. J.Gandee@gaiconsultants.com Charles Straley, PE, PLS, MS Project Advisor/Senior Engineering Manager GAI Consultants, Inc. T. 681.245.8866 E. C.Straley@gaiconsultants.com



# APPENDIX A - GAI ABANDONED MINE LANDS PROJECTS WEST VIRGINIA DIVISION OF ENVIRONMENTAL PROTECTION

Title: Location: Tasks:	<b>Duck Creek (Jenkins) Landslide</b> Harrison County, WV The scope of work involves the design of stabilization measures for the slide and design of seepage and stormwater drainage controls. Construction plans and technical specifications were developed.
Title: Location: Tasks:	<b>Wolfpen (McBurney) Landslide</b> Kanawha County, WV The scope of work involves stabilizing a slope, providing seals for collapsed portals, and providing controlled drainage. Construction plans and technical specifications were developed.
Title: Location: Tasks:	Latrobe (Gibson) Landslide Emergency Project Logan County, WV The scope of work involved emergency evaluation and investigation to develop alternatives to reduce slopes, eliminate instability, and provide for controlled drainage. Once an alternative was selected, construction plans and specifications were developed.
Title: Location: Tasks:	<b>Charleston (Ratcliffe) Landslide</b> Kanawha County, WV The project included subsurface investigation; research of mine mapping; and determination if the slide was due to mining.
Title: Location: Tasks:	<b>Mulberry Fork (Stover) Landslide</b> Fayette County, WV The project included subsurface investigation and design of corrective measures for a landslide.
Title: Location: Tasks:	<b>Courtright Highwall</b> Bridgeport, WV The project included a subsurface investigation to determine extent of landslide and whether mining related, field surveying to establish topographic mapping and control, and subsequent design of landslide repair alternatives. Design ultimately selected included a reinforced slope using stabilizing grid. Landslide contained 400,000 cubic yards of material.
Title: Location: Tasks:	<b>Belle (Malcolm) Landslide</b> Belle, WV Landslide stabilization including excavation of slide mass, sealing of several mine entries, and drainage controls. Project included drilling, sampling, and piezometer installation and monitoring to develop project plans and specifications.
Title: Location: Tasks:	<b>Williamson (Elias) Landslide - Emergency</b> Williamson, WV Subsurface investigation and determination of whether or not a landslide threatening one home was mining related with subsequent development of plans for a retaining wallwere conducted.
Title: Location: Tasks:	<b>Kitchen/Gibson Landslide - Emergency</b> Boone County, WV Subsurface investigation and determination of whether or not a landslide threatening four homes was mining related were conducted.



Title: Location: Tasks:	<b>Duck Creek Landslide</b> Gilmer County, WV The project included subsurface investigation, development of construction specifications and drawings, and construction monitoring for remedial work on a landslide resulting from uncompacted strip bench spoils.
Title: Location: Tasks:	<b>Ven's Run Maintenance Project</b> Harrison, County, WV The scope of work involves stabilizing the slopes and provide for controlled drainage. It is GAI's initial approach to the abatement of the landslide is to provide a proposed reclamation plan that will grade the slide in place as much as practical and not conduct a total removal of material.
Title: Location: Tasks:	<b>Oldfield Branch (Hall) Drainage</b> Mingo County, WV The scope of work involved providing mine seals or bat gates for four mine entries, landslide mitigation with a retaining wall, and providing proper drainage control measures. We also prepared and obtained a Stormwater NPDES Permit and COE 404 permit.
Title: Location: Tasks:	Laurel Point Strip Monongalia County, WV The project consisted of 2 sites. The scope of work involved regrading and soil covering refuse pile, constructing access roads, providing streambank stabilization, sealing the mine portal(s), backfilling highwalls, landslide reclamation, providing proper drainage control measures and revegetating the areas. Construction plans and technical specifications were developed. We also prepared and obtained a Stormwater NPDES Permit and WVDOH permits.
Title: Location: Tasks:	<b>Mingo County PSD Feasibility Study (ID#405)</b> Mingo County, WV The scope of work included interviewing local residents and government officials; collecting and analyzing of the previous water system' supplies; researching water quality records; designing
	and costing remedial measures; and summarizing the findings in a report
Title: Location: Tasks:	and costing remedial measures; and summarizing the findings in a report <b>Amigo Portals</b> Raleigh County, WV The scope of work involved providing closure of 19 mine portals with bat gates or mine seals, covering exposed refuse, providing stream realignment and streambank protection, and providing proper drainage control measures. We also prepared and obtained a Stormwater NPDES Permit and COE 404 permit.
Location:	Amigo Portals Raleigh County, WV The scope of work involved providing closure of 19 mine portals with bat gates or mine seals, covering exposed refuse, providing stream realignment and streambank protection, and providing proper drainage control measures. We also prepared and obtained a Stormwater NPDES Permit



Appendix A   GAI Abandoned Mine Lands Projects   WVDEP 5		
Title: Location: Tasks:	Raleigh County PSD Feasibility Study (ID#397) Raleigh County, WV The scope of work included interviewing local residents and government officials; collecting an analyzing surface and private water supply samples; researching water quality records; designin and costing remedial measures; calculating the percentage of wells that had been degraded b mining activity; and summarizing the findings in areport.	g
Title: Location: Tasks:	Wheatley Branch (Luthy) Portals Logan County, WV The scope of work involved several locations of abandoned trash piles, access road construction, 29 mine seals, and providing proper drainage control measures. We also prepared and obtained a Stormwater NPDES Permit, WVDOH MM-109 permits and a non-reporting nationwide COE 404 permit.	
Title:	Webster County Commission Diana Area Feasibility Study (ID#383)	
Location: Tasks:	Webster County, WV The scope of work included interviewing local residents and government officials; collecting an analyzing surface and private water supply samples; researching water quality records; designin- and costing remedial measures; calculating the percentage of wells that had been degraded b mining activity; and summarizing the findings in areport.	g
Title: Location: Tasks:	<b>Cherokee Complex</b> McDowell County, WV The scope of work involved providing regrading and soil covering of the refuse pile, providing natural stream restoration and streambank protection, structure demolition, and providing proper drainage control measures. We also prepared and obtained a Stormwater NPDES Permit and COE 404 permit.	r
Title: Location: Tasks:	<b>Reynoldsville Refuse</b> Harrison County, WV The project consisted of 11 sites. The scope of work involved providing regrading and soil covering refuse piles, construct access roads, provide streambank stabilization, sealing mine portal(s), bas gates, demolition of mining structures, filling of vertical shafts, regrade sink hole areas, provide proper drainage control measures, and revegetate the areas. Construction plans and technical specifications were developed. We also prepared and obtained a Stormwater NPDES Permit and WVDOH permits.	at le al
Title: Location: Tasks:	<b>Earling Refuse Pile</b> Logan County, WV The scope of work included regarding the refuse pile, provide streambank stabilization, stream restoration, seal the mine portal(s), bat gates, and provide proper drainage control measures Construction plans and technical specifications were developed. We also prepared and obtained a Stormwater NPDES Permit.	S.
Title: Location: Tasks:	<b>Erbacon CR9 Webster County WL Feasibility Study (ID#376)</b> Webster County, WV The scope of work included interviewing local residents and government officials; collecting an analyzing surface and private water supply samples; researching water quality records; designin and costing remedial measures; calculating the percentage of wells that had been degraded b mining activity; and summarizing the findings in areport.	g



## Title: Kanawha Rambling Hills Water Study

Location: Kanawha County, WV

Tasks: The scope of work included interviewing local residents and government officials; collecting and analyzing surface and private water supply samples; researching water quality records; designing and costing remedial measures; calculating the percentage of wells that had been degraded by mining activity; and summarizing the findings in areport.

## Title: Davis Creek Water Study

Location: Kanawha County, WV

Tasks: The scope of work included interviewing local residents and government officials; collecting and analyzing surface and private water supply samples; researching water quality records; designing and costing remedial measures; calculating the percentage of wells that had been degraded by mining activity; and summarizing the findings in areport.

## Title: Coalburg Water Study

Location: Kanawha County, WV

Tasks: The scope of work included interviewing local residents and government officials; collecting and analyzing surface and private water supply samples; researching water quality records; designing and costing remedial measures; calculating the percentage of wells that had been degraded by mining activity; and summarizing the findings in areport.

## Title: Wallace 353 Water Study

Location: Harrison and Wetzel Counties, WV

Tasks: The scope of work included interviewing local residents and government officials; collecting and analyzing surface and private water supply samples; researching water quality records; designing and costing remedial measures; calculating the percentage of wells that had been degraded by mining activity; and summarizing the findings in areport.

## Title: Wallace 354 Water Study

Location: Harrison County, WV

Tasks: The scope of work included interviewing local residents and government officials; collecting and analyzing surface and private water supply samples; researching water quality records; designing and costing remedial measures; calculating the percentage of wells that had been degraded by mining activity; and summarizing the findings in areport.

## Title: Greystone Mine Drainage

Location: County, WV

Tasks:

Tasks:

The scope of work involves providing seals for the collapsed portals, backfilling the highwalls, reclamation of the refuse pile, and providing proper controlled drainage including natural stream design. Construction plans and technical specifications were developed.

## Title: Route 60 Drainage

- Location: Fayette County, WV
  - The scope of work involves providing seals for the collapsed portals, design of controlled drainage, and design of a pneumatic concrete wall for a rock highwall. Construction plans and technical specifications were developed.

## Title: Lynch Run Highwall #6

Location: Gilmer County, WV

Tasks: The scope of work involves providing seals for the collapsed portals, backfilling the highwalls, reclamation of the refuse pile, and providing proper controlled drainage including natural stream design. Construction plans and technical specifications were developed.



Title: Location: Tasks:	<b>Mallory Refuse Pile</b> Logan County, WV The scope of work involves regarding the refuse pile, sealing the mine portal(s), and design of drainage control measures. Construction plans and technical specifications were developed.
Title: Location: Tasks:	<b>Heizer Creek (Lett-Zitselberger) Drainage</b> Putnam County, WV The scope of work involves stabilizing a slope, providing seals for collapsed portals, and providing controlled drainage. Construction plans and technical specifications were developed.
Title: Location: Tasks:	Hominy Creek Area Waterline Extension Feasibility Study Nicholas County, WV The scope of work included interviewing local residents and government officials; collecting and analyzing surface and private water supply samples; researching water quality records; designing and costing remedial measures; calculating the percentage of wells that had been degraded by mining activity; and summarizing the findings in areport.
Title: Location: Tasks:	<b>Logan (Marcum) Drainage Emergency Project</b> Logan County, WV The scope of work involves emergency evaluation and investigation to develop a method to collect and discharge the seepage from the coal seam and conveyance to a downstream drainage system. Construction plans and specifications were developed.
Title: Location: Tasks:	<b>Bud/Alpoca Waterline Extension Feasibility Study</b> Wyoming County, WV The scope of work included interviewing local residents and government officials; collecting and analyzing surface and private water supply samples; researching water quality records; designing and costing remedial measures; calculating the percentage of wells that had been degraded by mining activity; and summarizing the findings in areport.
Title: Location: Tasks:	Nuriva/Maben Waterline Extension Feasibility Study Wyoming County, WV The scope of work included interviewing local residents and government officials; collecting and analyzing surface and private water supply samples; researching water quality records; designing and costing remedial measures; calculating the percentage of wells that had been degraded by mining activity; and summarizing the findings in areport.
Title: Location: Tasks:	Herndon Heights Waterline Extension Feasibility Study Wyoming County, WV The scope of work included interviewing local residents and government officials; collecting and analyzing surface and private water supply samples; researching water quality records; designing and costing remedial measures; calculating the percentage of wells that had been degraded by mining activity; and summarizing the findings in a report.
Title: Location: Tasks:	Handley/Upper Creek Drainage Project Kanawha County, WV The reclamation plan included dewatering the underground impoundment(s) and creating diversion ditches to redirect the drainage around structures to the nearby stream. Regrading the areas behind the retaining wall, revegetating, and providing proper drainage for all disturbed areas is also included in the plan.



#### Title: War Waterline Extension Feasibility Study

Location: McDowell County, WV

The scope of work included interviewing local residents and government officials; collecting and Tasks: analyzing surface and private water supply samples; researching water quality records; designing and costing remedial measures; calculating the percentage of wells that had been degraded by mining activity; and summarizing the findings in areport.

#### Title: Clark's Gap Waterline Extension Feasibility Study

Location: Mercer and Wyoming Counties, WV

The scope of work included interviewing local residents and government officials; collecting and Tasks: analyzing surface and private water supply samples; researching water quality records; designing and costing remedial measures; calculating the percentage of wells that had been degraded by mining activity; and summarizing the findings in areport.

#### Title: War (Dash) Impoundment

Location: McDowell County, WV

Tasks: The scope of work included providing aerial mapping and ground survey for verification of two sites consisting of a small impoundment, several mine portals, and coal refuse disposal. In addition, stability analyses were performed on various scenarios for the elimination of the impoundment including subsurface investigation.

#### Title: Whites Run Highwall and Portal

Randolph County, WV Location:

The scope of work consist of preparing construction documents for the reclamation of 6,000 Tasks: linear feet of highwall, three deep mine portals, a coal refuse spoil area, and treatment of acid mine drainage (AMD). The treatment of the AMD will utilize passive treatment techniques. The project also includes re-establishment of a stream by natural stream techniques.

#### Title: **Helen Portals**

Location: Raleigh County, WV

The scope of work included the preparation of construction documents for four sites, consisting of abandoned mine portals, unstable refuse piles, small impoundment, and demolition of a mining related structure. The project also included re-establishing a stream by natural stream techniques.

#### Title: Ned's Branch Impoundment (Phase II)

Mingo County, WV Location:

The scope of work included this preparation of construction documents for reclamation of the failed impoundment. The scope of work included regrading of refuse, eliminating impoundment capability, sealing of mine portals, stream restoration, highway relocation and construction management services for the above activities.

#### Title: **Bearwallow Branch Refuse Pile**

Location: McDowell County, WV

Tasks:

Tasks:

Tasks:

The scope of work included the preparation of construction documents for reclamation of seven sites. The various sites consist of unstable refuse piles, abandoned mine portals, small impoundments, and miscellaneous structures.



Title: Location: Tasks:	<b>Community of Preston - State Route 72 Waterline</b> Preston County, WV The scope of work included the preparation of construction documents for a water transmission line. The total length of waterline is approximately 1.1 miles.
Title: Location: Tasks:	Anchor Road Waterpumping, Storage and Distribution Feasibility Study Logan County, WV The scope of work included interviewing local residents and government officials; collecting and analyzing surface and private water supply samples; researching water quality records; designing and costing remedial measures; calculating the percentage of wells that had been degraded by mining activity; and summarizing the findings in areport.
Title: Location: Tasks:	<b>Standard, Paint Creek, Collinsdale Waterline Extension Feasibility Study</b> Kanawha County, WV The scope of work included interviewing local residents and government officials; collecting and analyzing surface and private water supply samples; researching water quality records; designing and costing remedial measures; calculating the percentage of wells that had been degraded by mining activity; and summarizing the findings in areport.
Title: Location: Tasks:	<b>McAlpin Eroding Dump - Phase II</b> Raleigh County, WV The scope of work included the preparation of construction documents for eleven sites. The sites consisted of ten coal refuse piles (one of which is burning), numerous mine openings (both collapsed and open), old mine buildings, possible AMD, and various mine related debris.
Title: Location: Tasks:	<b>McAlpin Eroding Dump - Phase I</b> Raleigh County, WV The scope of work included the preparation of construction documents for six sites. The sites consisted of six coal refuse piles, numerous mine openings (both collapsed and open), old mine buildings, possible AMD, and various mine related debris.
Title: Location: Tasks:	<b>Kingwood 52/6 Water Supply Extension</b> Preston County, WV The scope of work included the preparation of construction documents for a water transmission line. Included in the distribution system are a 96,000 gallon water storage and a booster pump station. The total length of waterline is approximately 13 miles.
Title: Location: Tasks:	<b>Micajah Ridge - Herndon Heights/Itman Waterline Extension Feasibility Study</b> Wyoming County, WV The scope of work included interviewing local residents and government officials; collecting and analyzing surface and private water supply samples; researching water quality records; designing and costing remedial measures; calculating the percentage of wells that had been degraded by mining activity; and summarizing the findings in areport.
Title: Location:	Water Feasibility Study, Glen Rogers Study Area Wyoming County, WV
Tasks:	Work included interviewing local residents and government officials; collecting and analyzing surface and private water supply samples; researching water quality records; designing and costing remedial measures; calculating the percentage of wells that had been degraded by mining activity; and summarizing the investigation in a report.



Title:	Rt. 20 / Gould Community Waterline Extension Feasibility Study
Location: Tasks:	Upshur County, WV The scope of work included interviewing local residents and government officials; collecting and analyzing surface and private water supply samples; researching water quality records; designing and costing remedial measures; calculating the percentage of wells that had been degraded by mining activity; and summarizing the findings in areport.
Title: Location:	Water Feasibility Study, Elkins/Buckhannon Study Area Upshur County, WV
Tasks:	Work included interviewing local residents and government officials; collecting and analyzing surface and private water supply samples; researching water quality records; designing and costing remedial measures; calculating the percentage of wells that had been degraded by mining activity; and summarizing the investigation in a report.
Title:	Laurel Creek Subdivision Subsidence
Location: Tasks:	Raleigh County, WV Preparation of construction documents for the Laurel Creek Subdivision Subsidence project in Beckley, WV. Project involved subsurface investigation (including borehole camera work); sampling of mine water; injection plan layout for grouting under over 40 residences; surface water drainage structure, preparation of technical specifications, drawings, and engineer's cost estimate; and participation in pre-bid and pre-construction meetings.
Title: Location:	Superior (PocaLand) Complex McDowell County, WV
Tasks:	The assessment included a site reconnaissance, asbestos observations and sample analysis, lead-based paint observations and analysis, and limited surficial soil sample analysis. The assessment was concluded in a report to aid in evaluating the existing subsurface soil quality in the area to better understand the costs involved during reclamation efforts.
Title: Location:	Washington Heights to Jeffrey Waterline Extension
Tasks:	Boone County, WV The project involved a technical review plans and specifications presented by the WVAWC as part of the Boone County Public Service District: Regional Water Supply System. The plans included a total of seven contracts. The scope of work was to identify areas of the contracts that were within project limits set by a Phase II Water Feasibility Study conducted for the WVDEP and to determine the amount of the contract costs that were the responsibility of the WVDEP. Included were field reconnaissance, review of plans, hydraulic calculations, and cost estimating.
Title:	Water Feasibility Study, Gaymont, Edmond, and Winona Study Area
Location: Tasks:	Fayette County, WV Work included interviewing local residents and government officials; collecting and analyzing surface and private water supply samples; researching water quality records; designing and costing remedial measures; calculating the percentage of wells that had been degraded by mining activity; and summarizing the investigation in a report.
Title: Location:	Water Feasibility Study, Hominy Creek Study Area Nicholas County, WV
Tasks:	Work included interviewing local residents and government officials; collecting and analyzing surface and private water supply samples; researching water quality records; designing and costing remedial measures; calculating the percentage of wells that had been degraded by mining activity; and summarizing the investigation in a report.



Title: Location: Tasks:	<b>Elk Creek / Verner Waterline Extension Feasibility Study</b> Logan County, WV The scope of work included interviewing local residents and government officials; collecting and analyzing surface and private water supply samples; researching water quality records; designing and costing remedial measures; calculating the percentage of wells that had been degraded by mining activity; and summarizing the findings in areport.
Title: Location: Tasks:	<b>Orlando Mining Facility</b> Gilmer County, WV The scope of work included preparation of a report identifying the results from an investigation/evaluation of the facilities and equipment at the site. The investigation included determining the value, usefulness and/or condition of the facilities and equipment.
Title:	Scotch Hill / Miller Hill Water Supply Extension
Location: Tasks:	Preston County, WV The scope of work included the preparation of construction documents for a water transmission line beginning at the existing hydropneumatic booster station. Included in the distribution system is 96,000 gallon water storage. The total length of waterline is approximately 7.5 miles.
Title: Location: Tasks:	<b>Camp Run AMD</b> Barbour County, WV The scope of work included the preparation of construction documents for two sites. The sites consisted of ten to fifteen mine portals and mine drainage seep locations, one pond (to be drained), concrete tramway abutments (and debris), coal refuse, and various areas of saturated soil from mine drainage (one of which is sliding).
Title: Location: Tasks:	<b>Mahan Tipple and Refuse Maintenance</b> Fayette County, WV The scope of work included the preparation of construction documents for the repair of a sliding reclaimed coal refuse pile. The project consisted of installing a rock toe buttress and drainage channels
Title: Location: Tasks:	Johnsons Knob Fayette County, WV The scope of work included the preparation of construction documents for four sites. The sites consisted of five coal refuse piles totaling approximately twenty acres, numerous mine openings (consisting of auger hole and portals, both collapsed and open), six old mine buildings, possible AMD, and various mine related debris (including two old conveyors and a collapsed tipple).
Title: Location: Tasks:	<b>Carolina Refuse</b> Marion County, WV The project consisted of two sites. The sites consisted of a refuse pile totaling approximately three acres, various non-mine related debris, and two concrete mine shafts with some various debris.
Title: Location: Tasks:	<b>Omega Mine Complex Project</b> Monongalia County, WV The project involved writing a final report to the Electric Power Research Institute to include a comparison of the pre- and post-injection water quality data, the results of a post-construction benthic survey, and the results of an analysis of data from injection operations.



Title: Location: Tasks:	<b>Omega Mine Complex Completion</b> Monongalia County, WV The scope of work included the preparation of construction documents for a booster station upgrade as part of the Omega Mine Complex project. Hydraulic analyses were performed, new pumps were selected, and a demonstration was made that the new pumps had higher efficiencies than the old pumps. Construction documents for the booster station upgrade and pressure reducing assembly were prepared.
Title: Location: Tasks:	<b>Hutchinson Subsidence</b> Fairmont, WV Preparation of construction documents for the Hutchinson Subsidence project in Fairmont, WV. Project involved subsurface investigation (including borehole camera work); sampling of mine water; injection plan layout for grouting under three residences; preparation of technical specifications, drawings, and engineer's cost estimate; and participation in pre-bid and pre- construction meetings.
Title: Location: Tasks:	<b>Fairmont (Grandstaff) Subsidence</b> Fairmont, WV Evaluation of potential subsidence effects for the Grandstaff Subsidence project in Fairmont, WV. Project involved subsurface investigation (including borehole camera work); sampling of mine water; and preparation of a report describing the findings of the above investigations.
Title: Location: Tasks:	<b>City of Summersville (Rt. 39)</b> Nicholas County, WV The project included the review of another consultants water feasibility study report and determination if the findings of the report were accurate.
Title: Location: Tasks:	<b>Reynoldsville, Wallace, and Clarksburg Water Supply Extension Project</b> Harrison County, WV The project included a feasibility/rate analysis, design of 9,400 feet of 8-inch water line, 33,000 feet of 6-inch water line, 12,200 feet of two-inch water line, a 96,000 gallon (nominal) water storage tank, and other appurtenances, selection, surveying, and geotechnical investigation of a water storage tank site, and preparation of construction documents, regulatory permit applications, and an engineer's report.
Title: Location: Tasks:	<b>Mill Creek Regional Water Supply Extension Project</b> Logan County, WV Preparation of construction documents for the construction of water transmission lines, a water distribution system, two water storage tanks, a booster station, two hydropneumatic tanks, and a water treatment plant. The total length of water line to be constructed was approximately 34 miles.
Title: Location: Tasks:	Majesty Mine Complex Barbour County, WV Preparation of construction documents for the reclamation of the Majesty Mine Complex. The Majesty Mine Complex was an abandoned mine site which included old mine structures, open mine portals, unreclaimed refuse piles and an extensive highwall, existing wetlands and ponds, and numerous seeps producing acid mine drainage (AMD).
Title: Location: Tasks:	<b>Phase II Water Feasibility Study, Washington Heights to Jeffrey Study Area</b> Boone County, WV Phase II water feasibility study for private water supplies in the Washington Heights to Jeffrey Study Area in Boone County, WV. Work included interviewing local residents and government officials; collecting and analyzing surface and private water supply samples; researching water quality records; designing and costing remedial measures; calculating the percentage of wells that had been degraded by mining activity; and summarizing the findings in a report. Work was completed on a "fast track" schedule.



#### Title: Evaluation of Construction Documents, Gauley River Water Line Extension Location: Fayette and Nicholas Counties, WV Evaluation of construction documents for the Gauley River Water Line Extension, to be funded by Tasks: AML. Evaluation included a review of technical specifications and drawings; evaluation of hydraulics; completion of letter summarizing the evaluation; and meetings to discuss the evaluation. Title: Evaluation of Construction Documents, Heizer/Manila Creek Water Line Extension Location: Putnam County, WV Evaluation of construction documents for the Heizer/Manila Creek Water Line Extension, to be Tasks: funded by AML. Evaluation included a review of technical specifications and drawings; evaluation of hydraulics; completion of letter summarizing the evaluation; and meetings to discuss the evaluation. Title: **Owings Mine Complex** Harrison County, WV Location: Evaluation of water quality and potential passive AMD treatment system design at the Tasks: (1)Owings Mine Complex Site. Project included identification of monitoring points (streams and AMD discharges): sampling and analysis of monitoring points for a three-month period: preparation of a report summarizing the findings; and conceptual design of passive AMD treatment system including costs. (2) Preparation of construction documents including subsurface investigation; surveying; refuse processing evaluation: grading and drainage design for four refuse piles and various other refuse areas; design of seals for eighteen mine portals; and preparation of technical specifications, drawings, and engineer's cost estimate. Title: Omega Mine Complex Location: Monongalia County, WV Tasks: Preparation of construction documents for the Omega Mine Complex project in Monongalia County, WV. The project involved the injection of coal combustion byproduct grouts into mine workings to help alleviate the generation of AMD. Work included subsurface investigation; surveying; grout mix evaluation; acid-base accounting analysis of overburden and coal; and preparation of drawings, technical specifications, and engineer's cost estimate. Title: Mill Creek - Isom Community Location: Logan County, WV Design of water system to service approximately 800 residents of the Mill Creek-Isom Community Tasks: in Logan County, WV. Work included sizing of water treatment plant, four water tanks, four booster stations, one pressure reducing valve, and approximately 23 miles of water line. Construction cost was estimated at approximately \$5,500,000. Title: Phase II Water Feasibility Study, Weaver-Junior Study Area Randolph and Upshur Counties, WV Location: Phase II water feasibility study for private water supplies in the Weaver-Junior Study Area in Tasks: Randolph and Upshur Counties, WV. Work included interviewing local residents and government officials; collecting and analyzing surface and private water supply samples; researching water

quality records; designing and costing remedial measures; calculating the percentage of wells that

had been degraded by mining activity; and summarizing the investigation in a report.



Title: Location: Tasks:	Phase II Water Feasibility Study, Reynoldsville, Wallace, and Clarksburg Study Area Harrison County, WV Phase II water feasibility study for private water supplies in the Reynoldsville, Wallace, and Clarksburg Study Area in Harrison County, WV. Work included interviewing local residents and government officials; collecting and analyzing surface and private water supply samples; researching water quality records; designing and costing remedial measures; calculating the percentage of wells that had been degraded by mining activity; and summarizing the investigation in a report.
Title: Location: Tasks:	Mainella Subsidence Marion County, WV Preparation of construction documents for the Mainella Subsidence project in Fairmont, WV. Project involved subsurface investigation (including borehole camera work); sampling of mine water; injection plan layout for grouting under three residences; preparation of technical specifications, drawings, and engineer's cost estimate; and participation in pre-bid and pre- construction meetings. Approximately 15 injection holes were proposed at an estimated construction cost of approximately \$138,000.
Title: Location: Tasks:	<b>Glen Morgan Subsidence</b> Raleigh County, WV Preparation of construction documents for the Glen Morgan Subsidence project near Beckley, WV. Project included subsurface investigation (including borehole camera work); base mapping development; sampling of mine water; injection plan layout for grouting under one residence; preparation of technical specifications, drawings, and engineer's cost estimate; and participation in pre-bid and pre-construction meetings. Estimated construction cost was approximately \$164,000.
Title: Location: Tasks:	Harris AMD Harrison County, WV Preparation of construction documents for the Harris AMD site in Harrison County, WV. Project included subsurface investigation; surveying; sampling of mine discharges; design of channels, wet seals, and drain pipes; preparation of technical specifications, drawings and engineer's cost estimate; and participation in pre-bid and pre- construction meetings. Bid construction cost was approximately \$65,000.
Title: Location: Tasks:	Lefthand Fork (See) Burning Refuse Logan County, WV Preparation of construction documents for Lefthand Fork (See) Burning Refuse project. Project included subsurface investigation including temperature probe readings; surveying; refuse processing evaluation; grading and drainage design for regrading of refuse pile; delineation of burning refuse areas; design of excess material disposal site; completion of IBR for relocating existing bonded haul road; preparation of technical specifications, drawings, and engineer's cost estimate; and participation in pre-bid and pre-construction meetings. Bid construction cost was approximately \$940,000.
Title: Location: Tasks:	<b>Summerlee Refuse - Post Construction Water Quality</b> Fayette County, WV Water sample collection, analysis, and evaluation at the reclaimed Summerlee Refuse site. Findings were summarized in a report.



Title: Location: Tasks:	<b>Cow Creek - Sarah Ann Water Supply Extension Project</b> Logan County, WV Preparation of construction documents for the Cow Creek - Sarah Ann Water Supply Extension project in Logan County, WV. Project included subsurface investigation; design of three water tanks, three booster stations, one master meter assembly, and approximately 19 miles of waterline; preparation of technical specifications, drawings, and engineer's cost estimate; and participation in pre-bid and pre-construction meetings. Bid construction cost was approximately \$4,800,000.
Title: Location: Tasks:	<b>Godby Branch Water Supply Extension</b> Logan County, WV Preparation of construction documents for the Godby Branch Water Supply Extension project. Project included subsurface investigation; surveying; design of water tank, booster station, and approximately 2.5 miles of water line; preparation of technical specifications, drawings, and engineer's cost estimate; and participation in pre-bid and pre-construction meetings. Bid construction cost was approximately \$680,000.
Title: Location: Tasks:	Phase II Water Feasibility Study, New Haven Study Area Fayette County, WV Phase II water feasibility study for private water supplies in the New Haven Study Area in Fayette County, WV. Work included interviewing local residents and government officials; collecting and analyzing surface and private water supply samples; researching water quality records; designing and costing remedial measures; calculating the percentage of wells that had been degraded by mining activity; and summarizing the findings in a report. Conceptual design of water system included sizing a water treatment plant, one booster station, five water tanks, and approximately 87 miles of water line. Estimated construction cost was approximately \$13,800,000.
Title: Location: Tasks:	<b>Phase II Water Feasibility Study, Gauley River Study Area</b> Fayette and Nicholas Counties, WV Phase II water feasibility study for private water supplies in the Gauley River Study Area. Work included interviewing local residents and government officials; collecting and analyzing surface and private water supply samples; researching water quality records; designing and costing remedial measures; calculating the percentage of wells that had been degraded by mining activity; and summarizing the investigation in a report.
Title: Location: Tasks:	Phase II Water Feasibility Study, Heizer and Manila Creek Community Putnam County, WV Phase II water feasibility study for private water supplies in the Heizer and Manila Creek Community in Putnam County, WV. Work included interviewing local residents and government officials; collecting and analyzing surface and private water supply samples; researching water quality records; designing and costing remedial measures; calculating the percentage of wells that had been degraded by mining activity; and summarizing the findings in a report.
Title: Location: Tasks:	<b>Phase I Water Feasibility Study, Reynoldsville, Wallace, &amp; Clarksburg Study Area</b> Harrison County, WV Phase I water feasibility study of the Reynoldsville, Wallace, & Clarksburg Study Area in Harrison County, WV to evaluate the potential for pre-1977 mining activity to have degraded the water supplies of residents. Work included interviews, record searches, field reconnaissance, and preparation of remedial action cost estimates. A report summarizing the findings was submitted.



Title: Phase I Water Feasibility Study, Weaver-Junior Study Area

Location: Randolph and Upshur Counties, WV

Phase I water feasibility study of the Weaver-Junior Study Area in Randolph and Upshur Counties, WV to evaluate the potential for pre-1977 mining activity to have degraded the water supplies of residents. Work included interviews, record searches, field reconnaissance, and preparation of remedial action cost estimates. A report summarizing the findings was submitted.

## Title: Phase I Water Feasibility Study, Matheny Hill Study Area

Location: Harrison County, WV

Tasks:

Tasks:

Tasks:

Phase I water feasibility study of the Matheny Hill Study Area in Harrison County, WV to evaluate the potential for pre-1977 mining activity to have degraded the water supplies of residents. Work included interviews, record searches, field reconnaissance, and preparation of remedial action cost estimates. A report summarizing the findings was submitted.

## Title: Duncan Hill Subsidence No. 2

Location: Harrison County, WV

Tasks: Completed subsidence evaluation investigation at the Duncan Hill Subsidence No. 2 project site in Clarksburg, WV. Work included subsurface investigation; mapping development; surveying; records review; water sampling; and preparation of a report summarizing the findings. The report did not recommend stabilization for the structures in the project area, due to a lack of evidence that subsidence was causing problems.

## Title: Urso Subsidence

Location: Fairmont, WV

Tasks: Field reconnaissance, resident interviewers, videotape surveys of existing conditions, subsurface investigation, surveying, and subsequent evaluation to determine if mine subsidence was affecting structures within a several block area of Fairmont. Ultimately, stabilization program was limited to 5.4 acre area with approximately 28 residences and businesses. Construction documents, including drawings, technical specifications, and engineer's cost estimate were prepared. Proposed construction included approximately 140 injection holes and 18,000 cubic yards of injection material. Construction cost was estimated at approximately \$1,200,000.

## Title: Phase I Water Feasibility Studies

Location: Brooke County, along Gauley River in Fayette County & Nicholas Counties, and New Haven area (around Hico) in Fayette County, WV.

Tasks: Preliminary investigation of three separate communities to evaluate the possibility that pre-1977 mining activity degraded water supplies. The investigation included a review of mining records, existing water quality data, and conductance of resident interviews to assess possible impacts. Separate reports were prepared for each community, documenting findings and providing a cost estimate for extending public water supply systems.

## Title: Phase II Water Feasibility Study, Mill Creek Study Area

Location: Boone, Lincoln, and Logan Counties, WV

Phase II water feasibility study for private water supplies in the Boone County Community, Lincoln County Community, and Logan County Community all encompassed in the Mill Creek Study Area. Work included interviewing local residents and government officials; collecting and analyzing surface and private water supply samples; researching water quality records; designing and costing remedial measures; calculating the percentage of wells that had been degraded by mining activity; and summarizing the findings in separate reports for each community. Estimated construction cost for extending a public water supply to residents of the Mill Creek Study Area was approximately \$15,400,000 and included one water treatment plant, one booster station, seven water storage tanks, and approximately 40 miles of water line.



#### 14

## Title: Phase II Water Feasibility Study, Godby Branch Community

- Location: Logan County, WV
- Tasks: Phase II water feasibility study for private water supplies in the Godby Branch Community in Logan County, WV. Work included interviewing local residents and government officials; collecting and analyzing surface and private water supply samples; researching water quality records; designing and costing remedial measures; calculating the percentage of wells that had been degraded by mining activity; and summarizing the findings in a report.

## Title: Madison Street/Fairview Route 218 Portals

Location: Marion County, WV

- Tasks: Preparation of construction documents for the Madison Street/Fairview Route 218 Portals project. Work included subsurface investigation; surveying; design of wet mine seals and associated drains at multiple sites; preparation of technical specifications, drawings, and engineer's cost estimate; and participation in pre-bid and pre-construction meetings.
- Title: Summerlee Refuse Project

Location: Fayette County, WV

Tasks:

Tasks: Preparation of construction documents for the Summerlee Refuse pile project. Project included subsurface investigation; surveying; water quality sampling; grading and drainage design for regrading and revegetation of 60 acre refuse pile, two impoundments, and two ponds; preparation of technical specifications, drawings, and engineer's cost estimate; and participation in pre-bid and pre-construction meetings.

## Title: Putnam County Phase I Water Studies

Location: Two communities in Putnam County, WV

Tasks: Preliminary investigation of the Manila Creek and Heizer Creek areas of Putnam County to determine the possibility of pre-1977 mining activity degrading water supplies. Study included review of historical mining records, geological data, and resident interviews to assess possible impacts. Report prepared documenting findings and a cost estimate for extending public water supply system.

## Title: Boone County Phase I Water Studies

Location: Various communities in Boone County, WV

Preliminary investigation of the Greenview/Big Branch, Ramage/Six Mile Creek, Secoal/Jeffrey/Obes Branch, Hewett Creek/Missouri Fork, and Meadowfork communities of Boone County to determine the possibility of pre-1977 mining activity degrading water supplies. Study included review of historical mining records, geological data, and resident interviews to assess possible impacts. Reports prepared documenting findings and cost estimates for extending public water supply systems.

 Title:
 Duncan Hill Subsidence

 Location:
 Clarksburg, WV

 Tasks:
 Field reconnaissance, resident intervinvestigation, borehole video camera was affecting numerous homes, wat report desumenting that demages in the second second

Field reconnaissance, resident interviews, videotape surveys of existing conditions, subsurface investigation, borehole video camera surveys, and surveying to determine whether subsidence was affecting numerous homes, water tank, and YMCA over a 16 acre area. Development of report documenting that damages to water tank and YMCA were not subsidence related. Preparation of stabilization plan including plans, specifications, etc. for residential area.

## Title: Phase II Logan Water Feasibility Study

Location: Logan County, WV

Tasks: Investigation to determine the percentage of residents in the Cow Creek, Crooked Creek and Upper Rum Creek communities whose ground water supplies had been degraded by pre-1977 mining activity. Field reconnaissance, mine map and mine permit records search, interviews, water sampling and analysis, and classification via piper diagrams were conducted.



Title: Location: Tasks:	<b>Cora Mine Drainage No. II</b> Logan County, WV Mine drainage abatement project included drilling and water analysis with subsequent design of several mine seals with piping and channels to convey flow to the receiving stream. Project included boring and jacking pipeline under railroad.
Title: Location: Tasks:	<b>Covey Creek Mine</b> Logan County, WV Field reconnaissance, historical records review, and subsurface investigation to determine extent of mine fire and to develop options for remediation.
Title: Location: Tasks:	Logan Phase I Water Study Logan County, WV Preliminary investigation of the Clothier, Cow Creek, Crooked Creek, Godby Branch, Godby Heights, Upper Rum Creek, and Whitman Creek/Holden communities to determine the possibility of pre-1977 mining activity degrading the water supplies of the communities. Field reconnaissance, interviews, and mining and water quality record searches were conducted, and a remedial cost estimate was provided with reports summarizing the findings for each community.
Title: Location: Tasks:	Vivian Refuse Pile Vivian, WV Subsurface investigation, surveying, and design for reclamation of a large coal refuse pile and two mine entries. Plans, specifications, cost estimate, coal refuse reprocessing evaluation, and supporting documents for regrading over 150,000 cubic yards of refuse, surface water control, mine seals, and riprap toe protection were completed.
Title: Location: Tasks:	<b>Kimball Refuse Piles</b> Kimball, WV Subsurface investigation, surveying and design for reclamation of three coal refuse piles and six mine entries. Design included replacement of a water well and related supply piping for the town of Kimball. Completed preparation of plans, specifications, cost estimate, coal refuse reprocessing report, WV Department of Health permit for new well, and other supporting documents for reclaiming this large site with over ½ million cubic yards of regrading.
Title: Location: Tasks:	Hampden (Smith) Bridge Mingo County, WV Design of metal arch culvert to replace a bridge to allow access to a landslide repair project. Development of plans and specifications were on a fast-track schedule.
Title: Location: Tasks:	<b>Bear Run Refuse</b> Gilmer County, WV Field reconnaissance to establish project limits, develop reclamation options, and collect water quality information to design a wetlands reclamation project. Subsurface investigation, surveying, and development of aerial mapping for 160 acres were conducted. Plans, specifications, cost estimate, reprocessing evaluation and report, and permit application assistance to develop reclamation plan for 13 former coal refuse disposal ponds/impoundments and three refuse piles were completed. Plan included developing and enhancing wetlands.
Title: Location: Tasks:	<b>Beaver Creek Waterline Extension</b> Barbour and Randolph Counties, WV The project included design of a 1.5 mile, 6-inch diameter water line extension including fire hydrants, stream crossings, and service to 13 residents. Preparation of plans, specifications, cost estimate, and supporting documents were completed.



## Title: Garrison Complex

Location: Garrison, Boone County, WV

Tasks: Subsurface investigation, surveying, and design for the removal of a railroad embankment posing a water impounding hazard were conducted. Project also included several mine entries and surface water runoff control channels. Plans, specifications, cost estimate, and supporting documents were prepared.

## Title: Cassity Fork Water Supply Extension

Location: Randolph County, WV

Tasks: The project consisted of a water study to document existing water quality and impacts due to mining, subsurface investigations, surveying, and design of an eight-mile waterline extension including booster station, reservoir, pressure reducing valves, and provision for fire flow. Preparation of plans, specifications, cost estimate and supporting documents, and a review of contractor submittals during construction were conducted.

## Title: Beckley (Queen Street) Subsidence

Location: Beckley, WV

Tasks:

Tasks:

Tasks:

Tasks:

Subsurface investigation to determine if mine subsidence was responsible for damages experienced by a home was conducted. Preparation of a report documenting that subsidence was not responsible for the observed damage was completed.

## Title: Jonben (Haga) Subsidence

Location: Jonben, WV

Subsidence control on an emergency basis including sinkhole backfilling and drainage control. Project included drilling to determine the extent of mining and subsidence, field surveying to develop topographic mapping, and development of a backfilling and drainage plan.

## Title: Holden (Padgett) Subsidence

Location: Whitman Junction, WV

Tasks: The project included subsurface investigation to determine extent of mine workings, development of stabilization plan including drainage channels/pipes, and mine seals. Construction documents were prepared, and participation in pre-bid and pre-construction meetings was completed.

## Title: Minden Mine Fire

Location: Minden. WV

The project included subsurface investigation to determine source and extent of underground fire.

## Title: Doug Gray Subsidence

Location: Fairmont, WV

Subsidence control by injecting grout to fill mine voids. Project included exploratory drilling and sampling including both vertical and angle borings with the subsequent development of a grouting program to support homes and businesses in Fairmont, WV.

## Title: St. John's Road Subsidence

Location: Brooke County, WV

Tasks: Subsurface investigation and development of specifications and construction drawings for remedial work on mine subsidence affecting 30 acres and 50 homes were conducted.

## Title: High Coal Tipple

Location: Boone County, WV

Tasks:The project included development of specifications and construction drawings for remedial work on<br/>16 mine portals and an abandoned tipple and its several associated structures.




ai consultants

Title: Location: Tasks:	<b>Route 19/28 Subsidence</b> Harrison County, WV The project included subsurface investigation and development of construction specifications and drawings, and topographic mapping for remedial work on mine subsidence affecting a road.
Title: Location: Tasks:	<b>Omar Refuse Piles</b> Logan County, WV The project included subsurface investigation and development of specifications and construction drawings for remedial work on regrading five refuse piles with over 330,000 cubic yards of earthwork, and sealing six mine portals and a large vertical shaft.
Title: Location: Tasks:	<b>Mt. Hope (Sawyer) Subsidence</b> Fayette County, WV The project included subsurface investigation and development of construction specifications and drawings, and topographic mapping for remedial work on mine subsidence affecting one home.
Title: Location: Tasks:	<b>Morgantown Airport Drainage</b> Morgantown, WV The project included subsurface investigation and development of construction specifications and drawings, and some topographic mapping for remedial work on mine subsidence effecting a day care center and an airport access road, and for closure of four mine portals below the end of a runway.
Title: Location: Tasks:	<b>Logan Drainage Project</b> Logan, WV The project included subsurface investigation and development of construction specifications and drawings, and some topographic mapping for remedial work on four mine portals, a mine seep, and 400 feet of abandoned conveyor with its headhouse and loadout platform.
Title: Location: Tasks:	<b>Huffman Street Subsidence</b> Fairmont, WV The project included subsurface investigation and development of construction specifications and drawings for remedial work on mine subsidence affecting 20 homes.
Title: Location: Tasks:	Switzer/Adams/Robinson Drainage Logan County, WV The project included subsurface investigation and development of construction specifications, drawings, and topographic mapping for remedial work on three mine portals, including the design of an energy dissipater with associated piping under railroad and state highway.
Title: Location: Tasks:	<b>Follansbee (Hultsburg) Drainage</b> Brooke County, WV The project included subsurface investigation and development of construction specifications and drawings for remedial work on acid mine drainage problems.
Title: Location: Tasks:	<b>Fairmont East Subsidence</b> Fairmont, WV The project included subsurface investigation and development of construction specifications and drawings for remedial work on mine subsidence affecting 125 homes on 20 acres.
Title: Location: Tasks:	<b>Fairmont IV</b> Fairmont, WV The project included subsurface investigation to determine if subsidence of three homes was related to mining and subsequent development of construction specifications and drawings for remedial work on the subsidence.



Title: Location: Tasks:	Hawkins AMD Harrison County, WV The project included subsurface investigation and development of construction specifications, drawings and topographic mapping for remedial work on acid mine drainage emanating from mine portals following a "blow-out" and causing a large saturated area above five homes.
Title: Location: Tasks:	<b>Kistler Refuse and Mine Fire Extinguishment Program</b> Logan County, WV The project included subsurface investigation and development of construction specifications and drawings for extinguishment through grout injection, and subsequent construction monitoring.
Title: Location: Tasks:	<b>Rebrook Street Drainage</b> Clarksburg, WV The project included subsurface investigation and development of construction specifications and drawings for remedial work on acid mine drainage from two mine portals which was effecting a house and its garage, and subsequent construction monitoring.
Title: Location: Tasks:	Hurricane Fork/Five-Mile Fork Burning Coal Seams Kanawha County, WV The project included subsurface investigation and development of costs which would be associated with extinguishment.
Title: Location: Tasks:	<b>Kingmont Complex Reclamation</b> Marion County, WV The project included development of specifications and construction drawings for sealing four mine portals and demolishing a steel river truss and buildings associated with an abandoned deep-mine complex.
Title: Location: Tasks:	<b>Fairmont No. 2 Subsidence</b> Fairmont, WV The project included report with recommendations after a subsurface investigation to determine whether or not subsidence of three homes was mining related, and subsequent development of specifications and construction drawings.
Title: Location: Tasks:	<b>Green's Run Highwall and Marrara Spoil Area Reclamation Projects</b> Preston County, WV The project included subsurface investigation with test-pits and development of specifications and construction drawings for reclaiming 30 acres of strip mine with three highwalls, six refuse piles, and two access roads.







# Jason Gandee

Senior Project Engineer

#### Education

BS, Civil Engineering Technology, 2007, West Virginia University Institute of Technology

#### Skills

**Civil Engineering** 

Civil Site Design

Stormwater Management

Environmental Compliance

Hydrologic and Hydraulic Design

Drainage and Grading Plans

Erosion and Sediment Control

Floodplain Studies

#### Certifications / Training

Troxler Nuclear Density Operator, 2001

HEC-RAS Course, National Highway Institute

#### Industry Experience

GAI Consultants, Inc., 2018-Present

Potesta & Associates, Inc., 2007-2018

#### **Professional Summary**

Mr. Gandee specializes in civil engineering design for GAI's Energy Business Unit. Project responsibilities include: civil site design, hydrologic and hydraulic design, grading plans, roadway layout, and stormwater management plans. He develops engineering calculations, prepares project drawings, generates contract documents and specifications, and completes engineering reports. He also has experience with construction oversight and construction management, and site inspections.

Mr. Gandee has experience preparing West Virginia Department of Transportation, Division of Highways (WVDOH) MM-109 occupancy permits; and construction stormwater National Pollutant Discharge Elimination System (NPDES) permits and supporting documents. He has prepared Spill Prevention, Control, and Countermeasure (SPCC) Plans, and is knowledgeable of current erosion and sediment control materials and requirements. Additionally, Mr. Gandee has performed floodplain studies using HEC-RAS to estimate the changes of the floodplain due to construction; projects include: site development adjacent to streams, bridge construction, and culvert installation. Mr. Gandee also has experience with sampling and testing materials, including soils and concrete. Testing included nuclear density testing for compaction of soils, concrete/grout testing, and cylinder fabrications.

- Project Engineer for over 25 reclamation projects for the West Virginia Department of Environmental Protection (WVDEP), Office of Abandoned Mine Lands. Responsible for site reconnaissance to determine the scope of the project; monitoring subsurface exploration drilling; preliminary and final design drawings; technical specifications; engineer's cost estimate; and conducting pre-bid and pre-construction meetings with contractors. Submitted and obtained NPDES construction stormwater permits and United States Corps of Engineer regional permits for the projects.
- Project Engineer for two WVDEP, Office of Special Reclamation Bond Forfeiture Projects. Responsible for developing construction plans to eliminate highwalls; regrading refuse piles; providing hydrologic and hydraulic design to manage stormwater on the site; designing ponds for active treatment; technical specifications; engineer's cost estimate; and conducting pre-bid and preconstruction meetings with contractors.

- CCR Rule Compliance Project, Harrison County, West Virginia. Civil Engineering Support. Assisted in the visual inspection of the CCR landfills to identify signs of distress or malfunction. Assisted in the completing the inspection report that discussed changes in geometry of the structure, appearance of an actual or potential structural weakness of the CRR impoundment, and any other changes which may affect the stability or operation of the CCR landfill.
- CCR Compliance Project, Pleasants County, West Virginia. Civil Engineering Support. Assisted in the visual inspection of the CCR landfill and impoundment to identify signs of distress or malfunction. Assisted in the completing the inspection report that discussed changes in geometry of the structure, appearance of an actual or potential structural weakness of the CRR impoundment or the impoundment, and any other changes which may affect the stability or operation of the CCR landfill or the impoundment.
- CCR 7-Day Inspections, Harrison County, West Virginia. Civil Engineering Support. Assisted in the visual inspection of the CCR landfills to identify signs of distress or malfunction. Assisted in the completing the inspection report that discussed changes in geometry of the structure, appearance of an actual or potential structural weakness of the CRR impoundment, and any other changes which may affect the stability or operation of the CCR landfill.
- Calhoun County Park Improvements Project, Mid-Ohio Valley Regional Council, Grantsville, West Virginia. GAI is performing the following services for this project: preliminary design; assistance with funding applications; final design; bidding; services during construction; and construction inspection. Responsible for civil site design which includes utilities, building pad and access road layout.
- Interstate Widening Project, Huntington, West Virginia. Project Engineer. Responsible for preparing maintenance of traffic plans; geometric layout plans; construction drawings; and signing and marking plans for the project.
- Floodplain Management Projects. Project Engineer. Responsible for data gathering for the projects; estimating the hydrology at the site; performing hydraulic modeling of the watershed for existing and proposed conditions using HEC-RAS to determine the flood elevations and impacts; and report summarization.

Transforming Ideas Into Reality®



## Charles Straley, PE, PLS, MS

Senior Engineering Manager

#### Education

MS, Geotechnical Engineering, 1988, University of Akron

BS, Civil Engineering, 1986, University of Akron

#### Registrations

Professional Engineer (PE): KY, IN, OH, WV

Professional Licensed Surveyor (PLS):

#### Skills

Subsurface Exploration

Foundation & Embankment Design

Slope Stability & Landslide Engineering

Landfill Planning & Design

Water Feasibility Studies

Acid Mine Drainage

#### Certifications / Training

Leaders to Watch, GAI Consultants, Inc., 2011

Advanced Project Management Training, GAI Consultants, Inc., 2009

**Troxler Certified** 

40-hour Health and Safety Training

8-hour Supervisor Health and Safety Training

#### Industry Experience

GAI Consultants, Inc., 1988 - Present

University of Akron, Private Consulting and Testing, 1986-1987

### **Professional Summary**

Mr. Straley specializes in civil engineering with an emphasis in geotechnical engineering, including all aspects of subsurface exploration, laboratory testing, foundation and embankment design, slope stability, material and construction specifications, and construction administration, management and monitoring. He has over 30 years of experience specializing in project management and geotechnical engineering services for over 95 West Virginia Department of Environmental Protection (WVDEP) mine reclamation projects throughout West Virginia.

- Lodestar Energy Valley Fill Landslide, WVDEP, Office of Abandoned Mine Lands and Reclamation (AMLR), Raleigh County, West Virginia. Design of and preparation of construction documents for a landslide above a residence as an emergency project for the WVDEP, Office of Special Reclamation and Lodestar Energy. Activities included: site grading, subsurface investigation, hydraulics and hydrology analysis, collection of mine drainage and mine seals, preparation of drawings and technical specifications, engineering cost estimate and pre-bid meeting presentation.
- Summerlee Refuse Pile Project, WVDEP-AMLR, Fayette County, West Virginia. Designed the regrading and drainage channels for a 75-acre coal refuse pile. Developed specifications for the project that included earthwork, drainage structures and wetland plants. Design included analysis of water quality for determining potential treatment alternatives.
- Majesty Mine Complex Project, WVDEP-AMLR, Barbour County, West Virginia. Design of a reclamation plan for the Majesty Mine Complex. The project included the design of site drainage along WV Route 16/2 (including channels and culverts), reclamation of two landslide areas along WV Route 16/2, and a soldier (pile and lagging) wall to support a landslide in WV Route 16/2.
- Lefthand Fork Burning Refuse Project, WVDEP-AMLR, Logan County, West Virginia. Designed the regrading and drainage scheme for a 60-acre coal refuse. The project included the excavation and extinguishment of burning refuse and disposal of excess refuse in a valley fill. Developed specifications for the project. Prepared an application for the WV Public Land Corporation permit and USACE 404 Nationwide Permit. Prepared an Incidental Boundary Revision application to relocate a permitted haul road.

- Kimball Coal Refuse Piles Project, WVDEP-AMLR, Kimball, West Virginia. Performed stability analysis for three existing coal refuse embankments. Designed and evaluated the proposed regrading and geometric changes to the coal refuse embankments. Developed specifications for the project which included a reinforced earth wall and water well replacement. Prepared application for replacement well permit and the USACE 404 Nationwide Permit.
- Owings Mine Complex Project, WVDEP-AMLR, Harrison County, West Virginia. Design of a reclamation plan. Project included surface and subsurface drainage design (including a concrete box culvert crossing of WV County Route 12/4) and preparation of technical specifications (including traffic maintenance and other WVDOH standard specifications), drawings, engineer's cost estimate, and obtaining the USACE permit.
- Duncan Hill Subsidence Project, WVDEP-AMLR, Harrison County, West Virginia. Monitored subsurface
  exploration, designed and developed specifications for an abandoned mine subsidence project. The project
  included stabilizing the abandoned mine workings by injecting cement grout and concrete and providing
  drainage from a portion of the workings. The project included a bore and jack pipe into the mine workings.
- Cora Mine Drainage II Project, WVDEP-AMLR, Logan County, West Virginia. Designed the mine seals and drainage scheme for a series of abandoned mine entries. Developed the specifications which included the mine seals, drainage pipes and appurtenances and a bore and jack pipe.
- Latrobe (Gibson) Landslide, WVDEP-AMLR Logan County, West Virginia. Design of and preparation of construction documents for a landslide above a residence as an emergency project for the WVDEP, Office of Abandoned Mine Lands. Activities included: site grading, subsurface investigation, hydraulics and hydrology analysis, valley fill design, United States Army Corps of Engineers (USACE) permitting, preparation of drawings and technical specifications, engineering cost estimate and pre-bid meeting presentation.
- Ven's Run Landslide #2, WVDEP-AMLR, Harrison County, West Virginia. Design of and preparation of construction documents for a previously repaired landslide for the WVDEP, Office Abandoned Mine Lands. Activities included site grading, subsurface investigation, hydraulics and hydrology analysis, road re-design, preparation of drawings and technical specifications, engineering cost estimate and pre-bid meeting presentation.
- Ned's Branch Impoundment Dam, Office of Surface Mine Reclamation and Enforcement (WVDEP), Mingo County, West Virginia. Design of and preparation of construction documents for a 600,000 cubic yard failed coal slurry impoundment dam as an emergency reclamation project. Activities included site grading, subsurface investigation, hydraulics and hydrology analysis, road re-design, mine seals, preparation of drawings and technical specifications, engineering cost estimate and pre-bid meeting presentation.
- Project Manager for a stream relocation project in Grant County, West Virginia. The project involved crossing an existing stream channel over an acid mine drainage channel to a water treatment facility. The design consisted of a combination of relocated channels, spillways, and box culverts.
- South Ruffner Storm Water Management Project, Charleston, West Virginia. Project Manager. Performed a comprehensive study of the drainage system and conceptual design of improvements to the drainage system. Designed Phase I of the improvements including twin aluminized-steel culverts and a concrete box culvert.
- South Ruffner Phase I Drainage Project, City of Charleston, West Virginia. Project Manager. Evaluated storm water flows and identified problem areas. Contract plans and related documents were prepared to upgrade a portion of the drainage area.
- Tomlinson Run State Park, West Virginia Department of Natural Resources (WVDNR), Hancock County, West Virginia. Abandoned Mine Lands Design, construction monitoring, and construction administration for two lake dredging projects. Activities included subsurface investigation, regulatory approvals, construction drawings, technical specifications, construction troubleshooting, cost estimating, daily reports, and client interaction.



# Donald Splitstone, PE

**Engineering Manager** 

#### Education

BS, Civil and Environmental Engineering, 1998, University of Pittsburgh

BS, Engineering Physics, Miami University, 1996

Geotechnical Engineering, University of Pittsburgh, Graduate Studies, 1998-2002

#### Registrations

Professional Engineer (PE): WV

Skills Civil Engineering

Industry Experience

GAI Consultants, Inc., 2015-Present HDR Engineering, 2004-2015 Nicholson Construction, 2002-2004 Gannett Fleming, 1998-2002 USX, 1996-1998

## **Professional Summary**

Mr. Splitstone specializes in design and construction of geotechnical projects for transportation, transit, railroad, government, and private clients. He has over 15 years of design and construction management experience as a consulting engineer and three years of design and construction experience as an engineer for a specialty geotechnical contractor.

Mr. Splitstone's field and construction experience includes site reconnaissance and inspection for subsurface investigations (sample identification and logging), general construction inspection, forensic investigations, and specialty geotechnical construction. He has extensive experience in design and construction of specialty geotechnical foundation and retaining wall techniques including micropiles, drilled shafts, soil and rock anchors, soil nails, stone columns, vibro-compaction, jet grouting, driven piles, mechanically stabilized earth (MSE) and reinforced soil slope (RSS) walls, anchored soldier-pile and lagging (SP&L) walls, structural slurry (diaphragm) walls, as well as more traditional cast-in-place (CIP) foundation and wall systems.

- Access Road Landslide Investigation and Remediation Project, Doddridge County, West Virginia (WV). Engineering Manager. Managed analysis and design calculations to develop slope stabilization recommendations as lead geotechnical designer. Recommendations included Soldier Pile & Lagging (SP&L) walls socketed into drilled shafts, a micropile "insert" or "A-Wall" with micropiles tied together with a cap beam and a several soil nail slope and wall options. Final design included development of final analyses, specifications, plans and details of the selected soil nail wall option and associated site civil and drainage construction.
- Stonecoal Creek Dam, Lewis County, WV. Performed annual dam safety inspection as part of the team evaluating geotechnical aspects of the embankment–earth and rock fill dam, retaining the 550-acre Stonecoal Lake in Skin Creek Township, WV. The dam is a Hazard Class 1 (high) with a crest at approximately 22 feet above normal pool and a downstream embankment height of approximately 104.5 feet. Inspection was conducted in conjunction with our client and WV Department of Environmental Protection (WVDEP) representatives.

- Corridor H, Grant County, WV, WVDOH/Trumbull Corporation (Design/Build). Performed analysis and design calculations to develop roadway and structure foundation recommendations as lead geotechnical designer for the project team. Efforts included subsurface investigation program development, test boring inspection, driven pile and drilled shaft design, slope stability and settlement analysis, and MSE wall design in addition to typical design work associated with the roadway. Performed construction consultation services, including integrity inspections and analysis of cross-hole sonic (CSL) tests of drilled shaft rock sockets and assessment of proposed waste embankment area stability above an existing roadway cut.
- SR0043 Bridge Over Rubles Run, Mon-Fayette Expressway, Rubles Run, WV. On-site Project Engineer responsible for coordinating micropile load test set-up and test data collection and analysis.
- Gas Well Access Road Landslide Investigation and Remediation Project, Doddridge County, WV. Engineering Manager. Managed analysis and design calculations to develop slope stabilization recommendations as lead geotechnical designer. Recommendations included Soldier Pile & Lagging (SP&L) walls socketed into drilled shafts, a micropile "insert" or "A-Wall" with micropiles tied together with a cap beam and a several soil nail slope and wall options. Final design included development of final analyses, specifications, plans and details of the selected soil nail wall option and associated site civil and drainage construction.
- I-64/I-264 Interchange Projects, Virginia Beach, Virginia Department of Transportation. Performed analysis
  and design calculations to develop roadway and structure foundation recommendations as geotechnical
  designer for the design of four interchanges along the I-64/I-264 Corridor.
- Mint Springs Bluff Stabilization, Vicksburg National Military Park, Vicksburg, Mississippi, U.S. National Park Service. Performed detailed soil nailed slope design for chosen stabilization method of a loess slope that had exhibited recent signs of failure at this historic site.
- Blue Ridge Parkway, Pavement Condition Survey, FHWA-Eastern Federal Lands, U.S. National Park Service. Performed visual survey of 27.2 miles of the parkway mainline pavement condition, as well as condition of all adjacent paved facilities including ramps, parking areas, and overlook areas.
- Hancock Highway (SR 0191) Landslide Repairs Project, PennDOT, District 4-0, Wayne County, Pennsylvania. Engineering Manager. The sites have proposed structures or geotechnical stabilizations of varying complexity along challenging topography and various waterways. Performed analysis and design calculations to develop roadway and slope stabilization recommendations as lead geotechnical designer. Recommendations included soil nailed and reinforced soil slopes. Completed Final Geotechnical Engineering Report Submissions for Preliminary Design.
- Railroad Landslide Investigation, Confidential Client, Pennsylvania. Engineering Manager. A small slide
  occurred along the down slope side of a rail line for a Confidential Power Plant. GAI evaluated the slide and
  made a recommendation to fix the slide. The proposed work consisted of designing a retaining wall for the
  landslide area.
- Forensic Investigation of SR0070 Support of Excavation Failure, SR0070, Section 10Q, Rostraver Township, Westmoreland County, PA, PennDOT, District 12-0. Senior Geotechnical Engineer on team requested by PennDOT to perform a forensic analysis of a gabion-faced MSE wall used for temporary support of the approach embankment associated with a bridge replacement project. Responsibilities included site investigation immediately after failure and subsequent lane closure, developing recommendations for deconstruction of the failed wall system, subsequent site investigations during deconstruction of the failed wall, and review and back-analysis of design calculations and submittals.
- Northeast Extension (SR0476) Bridge Replacement and Roadway Reconstruction, Structure NB-391, Lehigh County, PA, PTC/Trumbull Corporation (Design/Build). Developed preliminary design of foundations for the replacement of this three-span, 100-foot-tall bridge over the two-lane eastbound Main Street (SR4018) and valley of Trout Creek, reinforced soil slopes, and roadway embankment for pre-bid pursuit of this project.



# Keith Schoon, PE, MS

**Project Engineer** 

#### Education

MS, Civil Engineering, 2013, University of Pittsburgh

BS, Civil Engineering, 2010, University of Pittsburgh

Registrations Professional Engineer (PE): PA

Skills

**Civil Engineering** 

Retaining Wall Systems Design

Slope Stability Analysis and Design

Foundation Analysis and Design

#### Certifications / Training

Nuclear Density Gauge Certification, 2011

Hazmat Certification, 2011

Mining Engineering, University of Pittsburgh

#### Industry Experience

GAI Consultants, Inc., 2010-Present

## **Professional Summary**

Mr. Schoon specializes in geotechnical engineering including embankment stability analyses and remediation recommendations, seepage analyses, design of deep foundations and retaining structures and geotechnical investigations. He has experience in construction engineering and inspection, plan preparation, quantity take-offs, cost estimating, and proposal and report writing.

- Embankment Landslide Project, Doddridge County, West Virginia. Senior Geotechnical Engineer. Project involved a landslide of a 400-feet long by 75-feet high embankment. Responsible for performing stability analyses and providing interim and permanent repair alternatives.
- Right-of-Way Landslide Projects, Marshall County, West Virginia. Senior Geotechnical Engineer. Numerous projects are comprised of landslides on remote transmission line rights-of-ways. Responsible for performing stability analyses and authoring geotechnical reports with repair drawings.
- White Avenue Slip Project, City of Morgantown, Morgantown, West Virginia. Senior Geotechnical Engineer. Responsible for the calculations for a pile and lagging wall and co-authored the geotechnical engineering report. The project included the remediation and design of a roadway damaged by a landslide located in Morgantown, West Virginia. The project required stabilization of the hillside, road repair, drainage upgrades, and remediation below the slip.
- West Newton Coal Logistics Refuse Embankment Stabilization Project, Pennsylvania Department of Environmental Protection (PADEP), Westmoreland County, Pennsylvania. GAI conducted subsurface exploration, including soil drilling and in-situ testing, laboratory testing program, and geotechnical engineering analyses.
- Mooney Road Distressed Crib Wall, City of Pittsburgh On-Call Geotechnical Services Contract, Pittsburgh, Pennsylvania. Senior Geotechnical Engineer. Responsible for monitoring the subsurface investigation and collecting site-specific geotechnical data to characterize and verify the subsurface conditions for the design of a replacement wall and repair of the roadway. Prepared the geotechnical site investigation recommendations and report.

- Amusement Park Landslide Analysis and Design Project, Confidential Client, Allegheny County, Pennsylvania. Senior Geotechnical Engineer. GAI developed conceptual construction alternatives to mitigate landslide movements south of an access road. GAI's scope included conducting a reconnaissance of the site; updating landslide features shown on the topographic map; identify available alternatives that could be considered for mitigation of the landslide condition; and evaluating the probable effectiveness and order of magnitude construction cost of each alternative.
- Schenley Park Landslides, Upper and Lower Panther Hollow Trail, City of Pittsburgh On-Call Geotechnical Services Contract, Pittsburgh, Pennsylvania. Senior Geotechnical Engineer. The project involved two landslides along the Upper and Lower Panther Hollow Trail. GAI's scope of work included a subsurface investigation, with drilling and monitoring two borings at each landslide; performing laboratory testing of samples; and providing the City of Pittsburgh with recommendations for remediation, including design for slope stabilization.
- Housing Development Landslide Project, Confidential Client, Butler County, Pennsylvania. Senior Geotechnical Engineer. Project involved a landslide on a 70-foot-high embankment and structural damage of two existing dwellings. Responsible for reviewing all reports and depositions and providing professional option of cause. Additionally, stability analyses was performed and geotechnical report was developed.
- Gas Pipeline Right-of-Way Landslides, Confidential Clients, Greene County, Pennsylvania. Senior Geotechnical Engineer. Numerous projects are comprised of landslides on remote pipeline rights-of-ways with slope ratios up to 1.5H:1V. Responsible for managing site reconnaissance, subsurface explorations, performing stability analyses and authoring geotechnical reports with repair drawings.
- Confidential Dam, Beaver County, Pennsylvania. Project Engineering Associate. The 420-foot high by 3,000-foot long dam impounds the coal combustion waste from a coal-fired Power Station, making it one of the largest facilities of its kind in the U.S. Provided engineering services to assess the physical properties of the impounded coal combustion waste through numerous drilling and waste sampling and testing programs; designed facility upgrades to improve impoundment operations; installed instrumentation in the dam embankment to monitor performance; and assisted our client in planning for long-term coal combustion waste management.
- Homewood Suites Expansion, Canonsburg, PA. Geotechnical investigation for building addition, retaining wall, new parking area, and new dumpster pads. Responsible for monitoring subsurface investigation and collecting site specific geotechnical data to characterize and verify subsurface conditions.
- Mingo Creek Bridge Replacement Project, located in Mingo County, Pennsylvania. The project involved the replacement of a 42-foot span bridge. Responsible for summarizing the results of the site reconnaissance, subsurface investigation, laboratory testing, and reviewing available geologic information. Also, aided in writing the Foundation Design Guidance Report, which provided recommendations for future subsurface investigations for final design of alternative foundation types and roadway improvements for a Design-Built Contract.
- SR 88/51 Bridge Replacements and Intersection Improvements Project, located in Allegheny County, Pennsylvania. The project involved replacement of six bridges and construction of a jug handle. Responsible for processing information obtained during the subsurface investigation and laboratory testing, calculating scour depth, bearing and settlement, providing parameters for temporary shoring, providing foundation recommendations and bottom of footing elevations and co-authored geotechnical engineering reports.

Transforming Ideas Into Reality®



# A. Edward Sciulli, PG, PMP

Senior Hydrogeology Manager

#### Education

BS, Geosciences, 1986, The Pennsylvania State University

#### Registrations

Professional Geologist (PG): PA-1994, NY-2018

Project Management Professional (PMP), Project Management Institute, 2009

#### Skills

Geophysical Investigations

Hydrogeology

**Feasibility Studies** 

Environmental Risk Assessments

Groundwater Investigations and Remediation

Watershed Evaluation and Management

Soil Analysis

Hazardous and Industrial Waste Management

Solid Waste Management

Brownfield Development - Site Recycling

#### Certifications / Training

OSHA 40-Hour Hazardous Waste Operations and Emergency Response

OSHA Hazardous Waste Site Supervisor

OSHA 10-Hour Confined Space Entry and Rescue

#### Basic First Aid and CPR

#### Industry Experience

GAI Consultants, Inc., 2012-Present

L. Robert Kimball & Associates, Inc., 1994-2012

Earth Technology Corporation, 1986-1993

### **Professional Summary**

Mr. Sciulli has more than 30 years of environmental due diligence experience conducting Phase I and Phase II Environmental Site Assessments (ESAs) related to the transportation industry, oil and gas industry, commercial / industrial facilities, municipal facilities, and brownfields. He specializes in managing small and large-scale remedial and site investigations, feasibility studies, and geophysical surveys. He has been instrumental in designing and implementing site investigations to guide former industrial sites through state Voluntary Remediation Programs. His diverse skill set includes experience in soil and groundwater evaluation, remediation, aquifer testing, contaminant fate and transport evaluations, hazardous and solid waste regulation, and environmental health and safety.

- UNT #1 of Teter Creek In-Lieu-Fee (ILF) Project, located in Barbour County, West Virginia for the West Virginia Department of Environmental Protection (WVDEP). Task Manger responsible for management of a Phase I Environmental Assessment (EA) of the proposed ILF Mitigation Site. The Phase I ESA was conducted in accordance with ASTM Standard E 1527-13 and consisted of approximately 84 acres of mitigation area. Activities included a review of environmental databases, historical mapping, and a site reconnaissance. Generated the Phase I ESA report documenting the ESA findings and opinions regarding RECs at the site.
- West Virginia University Evansdale Crossing Site, Limited Phase II Environmental Site Assessment (ESA) Project, located in Morgantown, West Virginia. The Limited Phase II was conducted to evaluate potential site impacts related to a reported glycol release and the existing in-ground hydraulic lift.
- Shamokin Creek Watershed for the Northumberland County Planning Commission in Northumberland, PA. Project Manager for an assessment and prioritization of Acid Mine Drainage (AMD) impacts within the Shamokin Creek Watershed.
- Blacklick Creek Watershed for the Blacklick Creek Watershed Association in Indiana County, Pennsylvania. Project Manager for an assessment and prioritization of AMD impacts within the Blacklick Creek Watershed. Work included the development of a user-friendly relational database / GIS used to manage collected data and physical and chemical data analysis. The system was used to prioritize sites for future restoration.

- Lead Hydrogeologist responsible for the design of a groundwater extraction system at a power generating station to mitigate metals impacts to the adjoining river. Completed supplemental characterization of the facility geologic and hydrogeologic setting. Designed and conducted 72-hour pumping tests to evaluate aquifer characteristics, determine optimal well spacing, and calculate potential capture zones. Designed the installation of six groundwater extraction wells. Developed a Performance Test Plan and evaluated data to demonstrate capture of impacted groundwater.
- Oakwood Road Improvements Project, located in Charleston, Kanawha County, West Virginia, for the West Virginia Department of Transportation, Division of Highways (WVDOH). Task Manger responsible for management of a Phase I ESA within the project limits of MacCorkle Avenue South and Davis Creek Interchange in Charleston. The Phase I ESA was conducted in accordance with ASTM Standard E 1527-13. Activities included a review of environmental databases, historical mapping, and a site reconnaissance. Generated the Phase I ESA report documenting the findings and opinions regarding recognized environmental conditions (RECs).
- South Sandy Creek Watershed for the Venango Conservation District in Venango County, Pennsylvania. Project Manager for an assessment and prioritization of AMD impacts within the South Sandy Creek Watershed. Work included the development of a user-friendly relational database / GIS used to manage collected data and physical and chemical data analysis. The system was used to prioritize sites for future restoration.
- Upper and Little Schuylkill River for Schuylkill County Conservation District in PA. Received Governor's Award for Watershed Stewardship. Project Manager for an assessment and prioritization of AMD impacts within the Schuylkill River Watershed. Developed a combined Relational Database / GIS that was used to manage collected data, provide a means for physical and chemical data analysis as it pertains to water quality, provided spatial analysis of water quality between individual discharges and sub-watersheds, identified gaps in data collection, and served as a depository for data gathered in the future.
- Fourth Street Arch Bridge Replacement Project for the WVDOH, Weston, Lewis County, West Virginia. Task Manger responsible for management of an Environmental due diligence evaluation associated with two alternatives for the bridge replacement project. Evaluations included a review of environmental databases, historical mapping, and other historical environmental data. Coordinated a site reconnaissance and managed the development of the due diligence report and recommendations.
- JC Cruikshank Memorial Bridge Project, located in Ivydale, Clay County, West Virginia, for the WVDOH. Task Manger responsible for management of an Environmental/Hazardous Waste due diligence evaluation associated with the bridge replacement project. Evaluations included a review of environmental databases, historical mapping, and other historical environmental data. Coordinated a site reconnaissance and managed the development of the due diligence report and recommendations.
- Dingess Street Bridge Replacement Project for the WVDOH, Logan County, West Virginia. Task Manger responsible for management of a Phase I Environmental Assessment (ESA) of the existing bridge location. The Phase I ESA was conducted in accordance with ASTM Standard E 1527-13. Activities included a review of environmental databases, historical mapping, and a site reconnaissance. Generated the Phase I ESA report documenting the ESA findings and opinions regarding RECs at the site.
- West Virginia University Evansdale Campus PRT Zone Station, located in Morgantown, West Virginia. GAI
  provided concept and site planning that will include restaurant, retail, and student facilities at the Evansdale
  Campus. Performed a Phase I ESA.
- Mt. Gay Deck Arch Bridge and the North Whites Addition Bridge Replacement Project, Logan County, WV, WVDOH, Task Manger responsible for management of an Environmental/Hazardous Waste due diligence evaluation associated with two alternatives for the bridge replacement project. Evaluations included a review of readily available environmental databases, historical mapping, and other historical environmental data. Coordinated a site reconnaissance and managed the development of the due diligence report and recommendations.

Transforming Ideas Into Reality®



# **Richard Ruffolo, PG, MS**

**Geological Manager** 

#### Education

MS, Geology, 2005, Kent State University

BS, Environmental Geology, 2001, University of Pittsburgh

#### Registrations

Professional Geologist (PG):



#### Skills

Subsurface Exploration and Investigations

Landslide Investigation and Remediation

Foundation and Slope Stability Analysis and Design

#### Certifications / Training

Advanced Project Management Training, GAI Consultants, Inc., 2009

ASFE Fundamentals of Professional Practice, 2005

### Industry Experience

GAI Consultants, Inc., 2002-Present

Pennsylvania Department of Transportation, 2000-2001 (summer internship)

U.S. Marine Corps, 1993-1997, Sergeant, Honorable Discharge

## **Professional Summary**

Mr. Ruffolo specializes in site characterization, subsurface investigations for foundations, landslides, and mine subsidence; analysis of slope stability; foundation design; and geotechnical report writing. He is a registered Professional Geologist in Pennsylvania (PA), North Carolina (NC), and Kentucky (KY) with over 15 years of geological experience. Mr. Ruffolo has experience in rock strength studies; drilling and micropile installation monitoring; foundation construction monitoring; and monitoring core logging.

- Romney Bridge (US 50) Replacement Project over the Potomac River in Hampshire County, West Virginia for the West Virginia Department of Transportation, Division of Highways (WVDOH). Responsible for subsurface investigations and a geotechnical report for the bridge replacement.
- Gateway Connector at East Marion County Park in Fairmont, West Virginia for the WVDOH. Impact assessment project to address impacts to the park resulting from construction of the one-mile expressway from Interstate 79 to the City of Fairmont. Assisted with subsurface investigation.
- Mine Subsidence / Collapse Study, Confidential Client. Responsibilities included researching a potential projects site's past mining and providing recommendations and conclusions for the potential of subsidence. Duties included obtaining historic mining maps, researching the sites past mining methods, performing a site reconnaissance to observe subsidence features.
- Old Clairton Road Subsidence, Pleasant Hills, Pennsylvania, Office of Surface Mining. Responsibilities involved the investigation of a subsidence event that damaged four commercial buildings. Duties included subsurface exploration, site characterization, installation and data analysis of monitoring tilt plates, transit survey and analysis of building tilt due to mine subsidence.
- Landslide Stabilization Project, Willow Island, West Virginia. The 300'-wide and 500'-long landslide affected a power station's ash disposal area haul road. Responsible for monitoring drilling and auger cast pile column installation.

- Dolph Refuse/Abandon Mine Fire, Olyphant, Pennsylvania, Office of Surface Mining. Responsibilities included abandon mine fire characterization, developing a fire monitoring program, and to develop fire controlling recommendations for abandoned anthracite coal refuse/mine fire. Duties included, site characterization, subsurface investigation, geologic mapping, aerial photograph interpretation, mine map research and interpretation, installation and data analysis of downhole temperature recorders, development of fire monitoring program and database, established limits of possible fire migration, report preparation.
- Wyoming Street Wall Grouting, City of Pittsburgh, Pennsylvania. Responsibilities involved the subsurface investigation of an abandoned coal mine and development of subsidence mitigation design. Duties included subsurface exploration, site characterization, preparation of plans and specifications.
- SR 0048, Section 19, in Allegheny County, Pennsylvania. Conducted a landslide investigation and field instrumentation for landslide remediation.
- Municipal Authority of Westmoreland County, Greensburg, Pennsylvania. Responsibilities involved the subsurface investigation of an abandoned coal mine and development of subsidence mitigation design. Duties included subsurface exploration, site characterization, preparation of plans and specifications.
- Ninevah Mine in Seward, Pennsylvania, for the CTC Foundation in Washington, DC to evaluate the
  possibility of injecting alkaline coal ash into the 537-acre Valley No. 2 Mine to mitigate acid mine drainage
  polluting the Conemaugh River and Big Spring Run. Assisted with subsurface investigation and monitored
  drilling to identify abandoned deep coal mine conditions for acid mine pollution abatement project.
- Abandoned Mine Hydrogeology Site Characterization, Virginia. Responsibilities included performing a subsurface investigation to characterize the condition of multiple abandoned coal mines along with a hydrogeological study. Duties included subsurface investigation, geologic mapping, well installation, and testing.
- SR 0048 in Allegheny County, PA. Responsible for slope stability analysis and design for roadway widening along an existing section of the state route.
- PennDOT, District 11-0, Open-End Contract. Assisted with various projects in Allegheny, Beaver, and Lawrence Counties, Pennsylvania for an open-end contract comprising over 80 work orders. Responsible for preparing soil, geologic, and hydrologic setting reports, and conducting surface mine inspections.
- Interstate 79, Section A12, Reconstruction for the PennDOT, District 11-0. Conducted subsurface investigations and prepared geotechnical reports for 5.8 miles of interstate highway reconstruction, including three interchanges, 22 bridges, two retaining walls, four culverts, and 14 sign structures. Responsible for geotechnical investigations and report for the Kirwin Heights Bridge in Bridgeville.
- Tamarack Lake Dam A and Dam B in Crawford County, Pennsylvania for the Pennsylvania Department of General Services (PADGS), Bureau of Engineering and Architecture. Assistant Geological Manager. GAI redesigned two high-hazard dams associated with Tamarack Lake, a 1,000-acre flood control. GAI completed a significant geotechnical investigation that involved a drilling program, lab testing, ground penetrating radar, in-situ testing, stability analyses, and settlement calculations. A hydrologic and hydraulic study of the two dams utilizing HEC-RAS and HEC-HMS for a five-square-mile drainage area was also completed.
- Indian Lake Dam in Somerset County, PA for Indian Lake Borough. Geological Specialist. GAI assessed the condition of Indian Lake Dam and to develop subsurface and soil testing investigations. The acquired information and technical data was used to rehabilitate and update the 45-year-old facility. Maintenance work included a new Outlet Works pipe; a downstream embankment buttress to control seepage and improve stability; and an enlarged emergency spillway discharge capacity to comply with new regulatory standards.

Transforming Ideas Into Reality®



# Shane Fisher, PE Assistant Engineering Manager

#### Education

BS, Civil Engineering Technology, Fairmont State University, 2005

#### Registrations

Professional Engineer (PE): WV VA ; NC ; MD

Skills

Civil Engineering

Drainage System Engineering and Design

Bridge Analysis and Design

Erosion and Sediment Control Permitting

Stormwater Management Permitting

#### Industry Experience

GAI Consultants, Inc., 2014-Present

West Virginia Department of Transportation, Division of Highways, 2008-2014

Potesta and Associates, 2005-2008

Glassworks WV, 2000-2002

Golden Bear Construction, 1996-1999

Teal Group Construction, 1992-1996

### **Professional Summary**

Mr. Fisher specializes in civil engineering with experience in environmental permitting, the design and analysis of bridge structures, roadways, drainage systems, and sanitary and industrial water and wastewater systems. His experience meeting Federal Emergency Management Act (FEMA) requirements includes flood mapping, floodplain compliance, and construction monitoring for disaster-related funds. He has most recently been managing erosion and sediment (E&S) control, construction stormwater and roadway permitting duties for projects in both natural gas and overhead electric transmission lines in the Mid-Atlantic United States.

Mr. Fisher is skilled in MicroStation and InRoads for bridge and roadway design, and AutoCAD Civil 3D for preparing construction plans, grading, and civil site design. Early in his career, he was a construction superintendent and foreman responsible for coordinating laborers and carpenters, preparing as-built drawings for residential and commercial projects, and overseeing framing, painting, roofing, and electrical construction jobs.

#### **Professional Experience**

- UNT #1 of Teter Creek In-Lieu-Fee (ILF) Project, West Virginia Department of Environmental Protection (WVDEP), Barbour County, West Virginia. Assistant Engineering Manager responsible for E&S oversight and environmental permitting for the implementation of Phase I (Site Acquisition) and Phase II (Pre-Construction Design) of the approved ILF Mitigation Site. GAI is responsible for land acquisition, easement, preparation/ recording, survey, environmental baseline assessments, mitigation plan and design, permitting, and bidding document preparation.
- On- and Off-Site Restoration and Mitigation Plan, West Virginia. GAI is responsible for collecting physical, chemical, and biological data necessary for calculation of Ohio Stream and Wetland Valuation Metric and preparation of the Conceptual Mitigation Plan.
- McMillan Marsh ILF Mitigation Project, Marathon County, Wisconsin, for the Wisconsin Department of Natural Resources. Project Engineer. Responsible for E&S oversight and environmental permitting. The project permanently restored and protected approximately 48 acres of wetland resources. GAI led efforts through all phases of site development.

gaiconsultants.com

- Heinze Big Slough ILF Mitigation Project, Columbia County, Wisconsin, for the Wisconsin Department of Natural Resources. Responsible for E&S oversight and environmental permitting. The project permanently restored and protected approximately 45 acres of wetland resources. GAI led all efforts through all phases of stie development.
- Responsible for design of water systems, including collection system design/rehabilitation and pumps stations. Conducted environmental permitting, hydrologic and hydraulic (H&H) analyses, and quality assurance/quality control monitoring. Developed Erosion and Sediment (E&S) Control Plans, Stormwater Pollution Prevention Plans (SWPPP), and Best Management Practice plans. Responsible for design and cost estimating for abandoned mine lands projects and industrial wastewater projects. FEMA work including Letter of Map Amendment (LOMA), flood mapping, floodplain management, and DFIRM database. Visualized and designed rain gardens, infiltration systems, and detention/retention ponds.
- Less Than 20' Bridge Program, WVDOH, District Seven, West Virginia. Highway Engineer Associate responsible for the design and analysis of bridge structures, two summer co-op employees' inspections, all correspondence with external permitting agencies, and coordination of construction activities with the District's Heavy Maintenance Crew for bridge repairs and replacements. Performed civil site design using MicroStation and InRoads, stream hydrologic analysis using TR-55, HEC-RAS, and hydraulic analysis for bridge replacements. FEMA work included flood mapping, floodplain compliance, estimates, correspondence with FEMA, and construction monitoring for disaster related funds.
- Design and analysis of roadway drainage systems and grading plans, including roadway design projects and numerous new subdivisions. Civil site design using AutoCAD Civil 3D, including grading design, stormwater management plans, utilities, and erosion control plans. Geotechnical engineering, including subsurface explorations, slope stability analysis, and design. Surface and subsurface H&H evaluations, including stormwater runoff, peak discharge evaluations, stormwater detention analysis, and structure design.
- Numerous site-specific E&S control plans and SWPPP preparation in Pennsylvania, West Virginia, and Ohio. Task Manager for the development of and completing E&S Plans and SWPPP submission to the WVDEP for approval by the agency.
- Confidential Pipeline Project, Upshur and Barbour Counties, West Virginia. Task Manager for roadway
  permitting, submitted to the West Virginia Department of Transportation, Division of Highways (WVDOH),
  and SWPPP preparation and submission to the WVDEP.
- Site-Specific E&S Control Plans and SWPPP Projects, West Virginia, Pennsylvania, and Ohio. Task Manager for the development of and completing E&S Plans and SWPPP submission to the WVDEP for approval by the agency.
- Two 138kV Transmission Line Projects, West Virginia. Task Manager for two new 138kV transmission line projects. Scope of work included roadway permitting, SWPPP development, site registration, and WVDEP submission.
- 25-Acre Compression Station Project, Davidson County, North Carolina. Assistant Project Manager for E&S and stormwater management (SWM) analysis and design. Responsible for E&S and SWM analysis and design, which included channel design, pond design and outfall design.
- Environmental Permitting lead for 17-mile and 4-mile pipelines in Pennsylvania. Duties included E&S
  design as well as stormwater management design, which included both during construction and postconstruction analysis and design. Analysis design includes channel, infiltration berm and outfall design at
  proposed compressor station.
- Confidential Pipeline Project, Virginia and North Carolina. Assistant Project Manager for E&S control and land development permitting for 40-acre pipe yards for this pipeline project crossing multiple states. Duties included: development of E&S plans, Virginia Stormwater Permitting (VSMP), land development permitting, and floodplain analysis submitted to agencies for approval.

Transforming Ideas Into Reality®



# Mary Beth Berkes, PE, MS

Assistant Civil Technical Leader

#### Education

MS, Civil Engineering, Concentration in Coastal and Ocean Engineering, 2010, Oregon State University

BS, Civil Engineering, 2008, University of Pittsburgh

#### Registrations

Professional Engineer (PE): IN, KY, OH, PA, WV, WI

Rosgen I: Applied Fluvial Geomorphology, MT, 2016

Rosgen II: River Morphology and Applications, NC, 2017

Rosgen III: River Assessment and Monitoring, WV, 2018

Rosgen IV: River Restoration and Natural Channel Design, CO, 2019

#### Skills

Hydrology and Hydraulics

Dam Design and Hydraulic Analysis

Stream and Wetland Mitigation Design

Coastal and Ocean Engineering

#### Awards

2018 Young Professional of the Year – Society of American Military Engineers (SAME)

#### Industry Experience

GAI Consultants, Inc., 2010-Present

Oregon State University, Civil Engineering Department, 2008-2010

University of Pittsburgh, 2008

University of Notre Dame, 2007

#### **Professional Summary**

Ms. Berkes specializes in hydraulic design for stream restoration, wetland mitigation, and streambank stabilization projects. She also has extensive experience conducting hydrologic and hydraulic (H&H) analyses for bridge and culvert replacements, inundation studies and investigations, and design of hydraulic structures. She has completed formal training on Natural Channel (Rosgen Levels I through IV) and completed a multi-dimensional modeling for stream restoration training through North Carolina State University. Her training resume also includes H&H permitting and procedures and advanced HEC-RAS and scour analyses. She is proficient in HEC-RAS, HY-8, HEC-HMS, Hydraflow Hydrographs, DamSites, PondPack, StormCAD, and AutoCAD.

Ms. Berkes' interest in inundation and flooding began as an undergraduate researcher through conducting field reconnaissance in Thailand following the 2004 Indian Ocean Tsunami. This experience was further developed as a graduate student where she managed a large-scale experiment on wave forces and structural failures under tsunami inundation. She also has experience related to coastal engineering design and wave force assessments.

### **Professional Experience**

- Stream Restoration Design for nine on-site permittee responsible mitigation (PRM) projects across West Virginia (WV). Solutions for stream restoration or stabilization were designed to offset alleged impacts from previous development. Stream restoration design included use of natural channel design and fluvial geomorphology based methodologies as practical considering site constraints due to surrounding roadways and/or steep topography. Deliverables included hydraulic modeling to assess shear stress and sediment transport, design of structures for grade control and bank stabilization, and preparation of design reports and drawings. Work at two sites included leading of on-site pre-bid and preconstruction meetings, coordinating construction observation efforts and as-built surveys, and conducting annual monitoring.
- Stabilization Design to Protect Utilities from Bank Erosion. Extensive experience (10+ projects) involving pipeline protection through the use of erosion matting in Pennsylvania (PA). Significant experience (5+ projects) utilizing bank stabilization on large rivers and small streams through bio-engineering methods (geolift with woody toe), hard armoring (sloped riprap), or a hybrid approach. Design was conducted in conjunction with hydraulic modeling to assess impacts on flood elevations as appropriate.

- UNT #1 of Teter Creek In-Lieu-Fee (ILF) Project, located in Barbour County, West Virginia (WV) for the West Virginia Department of Environmental Protection (WVDEP). Civil Engineer for the implementation of Phase I (Site Acquisition) and Phase II (Pre-Construction Design) of the approved ILF Mitigation Site. Deliverables included design and hydraulic modeling for over 5,700 linear feet of Level 1 Restoration or Establishment, 4,900 linear feet of Level 3 Restoration, and 2,500 linear feet of enhancement. Design drawing package of 56 sheets included plan, profile, and cross section views for 29 streams along with design tables, a site planting plan and details, and details for in-stream structures, culvert replacements, and ford crossings. Co-led an on-site pre-bid meeting, responded to contractor questions, and assisted WVDEP with review of contractor bids.
- J.C. Cruikshank Memorial Bridge Project, located in Ivydale, Clay County, West Virginia (WV), for the WVDOH. GAI is conducting a PIE Study, which consists of the preparation of feasibility reports/studies and construction estimates for various alternatives, along with any subsequent surveying, mapping, and geotechnical engineering work that is necessary to develop a design study, contract plans and right-of-way acquisition plans. In addition, this work is anticipated to consist of an EA/FONSI environmental document in compliance with NEPA. Ms. Berkes was a technical advisor for this project. She also assisted with hydraulic modeling.
- McMillan Marsh ILF Mitigation Project, Marathon County, Wisconsin, for the Wisconsin Department of Natural Resources. Project Engineer responsible for creation of grading, planting, and mitigation plan drawings and details. Hydrologic design for the site utilized two-dimensional hydraulic modeling to assess existing flow patterns which were driven by agriculture and irrigation and proposed flow patterns after fill of ditches and excavation of high areas. GAI was also responsible for land acquisition, easement, preparation/recording, survey, environmental baseline assessments, permitting, bidding document preparation, construction observation, and site maintenance and monitoring.
- Heinze Mitigation Project, Columbia County, Wisconsin, for the Wisconsin Department of Natural Resources. Project Engineer responsible for creation of grading, planting, and mitigation plan drawings and details. Hydrologic design for the site utilized two-dimensional hydraulic modeling to assess existing flow patterns which were driven by agriculture, irrigation, and drainage tiles and proposed flow patterns after fill of ditches and limited bank excavation. Site design also required one-dimensional hydraulic modeling to demonstrate that the proposed site would not cause an increase in base flood elevation due it's location in a FEMA Special Flood Hazard Area (SFHA). Responsibilities at the Heinze site also included leading an on-site pre-bid meeting, evaluating contractor questions and bids, contractor selection, and leading preparation of as-built drawings. GAI was also responsible for land acquisition, easement, preparation/recording, survey, environmental baseline assessments, permitting, bidding document preparation, construction observation, and site maintenance and monitoring.
- H&H evaluation for culvert extensions along the Pennsylvania (PA) Turnpike in Bedford County, PA. Five culverts crossing the PA Turnpike will be extended due to proposed widening of the roadway. The extensions were designed to meet Federal Emergency Management Agency (FEMA), PA Department of Environmental Protection (PaDEP), and PA Department of Transportation (PennDOT) design criteria, and several culverts were proposed to slip-lined due to their deteriorating interior. The upstream and downstream extensions were modeled in HY-8 to evaluate headwater and velocity, and the entire culvert system was modeled using HEC-22 methodology to evaluate losses of the manholes connecting the culvert system.
- Natural Stream Design for PA Turnpike Commission in Bedford County, PA. Due to proposed widening of the PA Turnpike the outlet of a culvert was shifted, and stream relocation was required to connect the proposed culvert to the existing downstream channel. Stream segments were design as natural channels using Rosgen based Methodology. The relocated channel was evaluated for shear stresses and was designed so that water surfaces elevations for the 100-year storm would not be increased from existing conditions.



# Kerry Frech, PE, MEng

Civil Technical Leader

#### Education

MEng, Environmental Engineering, 1978, Cornell University

BS, Civil Engineering, 1977, Cornell University

Registrations

Professional Engineer (PE): PA - 1983,

, WV

#### Skills

Hydrology and Hydraulics

Stormwater Management

Water Quality Analyses

Industry Experience

GAI Consultants, 1978-Present

### **Professional Summary**

Mr. Frech specializes in applying hydrologic and hydraulic principles to the development of water and land related resources. He has prepared numerous state and federal permit applications for public and governmental entities and for private industry. His project experience ranges from planning and feasibility-level studies to design and the preparation of construction documents. His experience with hydrologic and hydraulic modeling includes HEC-RAS, HEC-HMS, HEC 1, HEC 2, DAMBRK, PSRM, SCS TR 20 and TR 55, RIVER2, WSPRO, and the Water Resources Council's Bulletin 17B.

- Romney Bridge Replacement (US 50) over the Potomac River, West Virginia Department of Transportation, Division of Highways (WVDOH), Hampshire County, West Virginia. Principal Engineer. Responsible for hydrologic and hydraulic (H&H) analyses for the proposed bridge replacement.
- Duhring Street Bridge Project, WVDOH, Mercer County West Virginia. Project Engineer. Responsible for reviewing the hydrologic and hydraulic (H&H) analyses for the Final Hydraulic Design Report.
- Moorefield Community on the Potomac River Project, USACE, Baltmore, District, Moorefield, West Virginia. Project Engineer. Reconnaissance studies at the confluence of the South Branch and the South Fork of the South Branch of the Potomac River for a community that incurred \$23M in damages in a 400-year flood. Responsible for reconnaissance and feasibility level flood protection studies including field reconnaissance, survey, two-river system HEC 2 modeling, interior drainage, cost estimates, and reports. Development of an economically feasible and implementable flood protection plan.
- Lake Lynn Dam, Allegheny Power Service Corporation, Monongalia County, West Virginia. Project Engineer. Dam analysis project to perform downstream routing procedures using HEC-1 and DAMBRK models. Responsible for H&H analyses and inundation studies performed as part of the FERC safety evaluations. Preparation of technical analyses and inundation mapping for the emergency action plan. Calibration of hydrologic and hydraulic analyses based on the November 1985 flood.

- SR 0048, Sections A11 and A16, Mosside Boulevard, PennDOT, District 11-0. Allegheny County, Pennsylvania. Bridge and roadway designs to replace two bridges and approach roadway over Turtle Creek, Norfolk Southern Railroad, and a local service road, including designs for relocation of 1,000 feet of natural stream channel. Project engineer responsible for H&H analyses, stormwater management, and assistance with stream restoration using geomorphological principles. Preparation of Conditional Letter of Map Revision (CLOMR) and Letter of Map Revision (LOMR) to FEMA.
- Mon-Fayette Expressway (Section 52J), Pennsylvania Turnpike Commission (PTC), Washington and Allegheny Counties, Pennsylvania. Highway and roadway design project for 1.7 miles of four-lane limited access expressway, and 1.2 miles of local road with a multi-use trail. Project Engineer. Responsible for H&H analyses and reports, and preparation of a CLOMR to FEMA, for mainline and Peters Creek Road Ext. Awarded: 2002 Engineers' Society of Western Pennsylvania Awards Distinction for Transportation Category Project of the Year, 2002 American Society of Highway Engineers Outstanding Highway Engineering Award, and 2003 PTC PA Partnership Award in the Highway Quality Project Recognition Category.
- PennDOT SR 0051 and SR 0088 Intersection Improvements Project, SAI Consultants, Inc., PennDOT, District 11-0, Allegheny County, Pennsylvania. Project Manager responsible for H&H analyses and design for the replacement and construction of multiple structures over Saw Mill Run and Weyman Run. Portions of the project were in a detailed Federal Emergency Management Agency (FEMA) study area.
- Petersburg Community on the South Branch of the Potomac River, USACE, Baltimore District, Grant County, West Virginia. Project Engineer. Reconnaissance study project requiring engineering analysis for flood protection for local community that incurred \$18M in damages in a 400-year flood event.
- David L. Lawrence Convention Center Expansion Project, Sports and Exhibition Authority of Pittsburgh and Allegheny County, Pittsburgh, Pennsylvania. Project engineer for permitting for the new convention center. Project engineer responsible for hydraulic river modeling and environmental permitting for the David L. Lawrence Convention Center Riverfront Park.
- Fishing Creek Restoration and Maude Mine Reclamation Project, South Fayette Conservation Group and Pennsylvania Department of Environmental Protection (PaDEP), Bureau of Abandoned Mine Reclamation. Project Engineer Responsible for the design and preparation of construction documents for the reclamation of a mining site. The site included several highwalls, a stream channel that discharged to an open mine portal, and abandoned coal processing structures. Restoration included diversion and restoration of stream channels, mine portal sealing, highwall elimination, and general site cleanup, drainage improvements, and restoration. The project was awarded the 2008 Appalachian Region AMR award.
- Webster Mine Ecosystem, U.S. Army Corps of Engineers (USACE), Pittsburgh District, Nanty Glo, Pennsylvania. Ecosystem restoration project to treat acid mine discharge from the mine to improve overall water quality in the Blacklick Creek drainage basin. Project engineer for final design and preparation of construction documents.
- SR 0048, Sections A11 and A16, Mosside Boulevard PennDOT, District 11-0. Allegheny County, Pennsylvania. Bridge and roadway designs to replace two bridges and approach roadway over Turtle Creek, Norfolk Southern Railroad, and a local service road, including designs for relocation of 1,000 feet of natural stream channel. Project engineer responsible for H&H analyses, stormwater management, and assistance with stream restoration using geomorphological principles.
- Northshore Riverfront Park, EDAW, Inc., Pittsburgh, Pennsylvania. Project Engineer. Responsible for H&H river modeling with permit submission.
- Tamarack Lake Dams A and B, Pennsylvania Department of General Services (Pennsylvania Fish and Boat Commission), Crawford County, Pennsylvania. Principal Engineer. Responsible for H&H analyses and design for replacement of Tamarack Lake Dams A and B. Responsibilities included dam safety storm classification, flood analyses, spillway re-designs, design of dam overtopping protection using articulated concrete block, and preparation of design drawings for both dams.

Transforming Ideas Into Reality®



## Adam Scheller, PE, MS, MBA

**Engineering Manager** 

### Education

MBA, Point Park University

MS, Civil and Environmental Engineering, 2007, University of Pittsburgh

BS, Civil and Environmental Engineering,2005, University of Pittsburgh

#### Registrations

Professional Engineer (PE): PA - 2015

### Skills

Civil and Environmental Engineering

Dam Design and Hydraulic Analysis

Dam Bream Analysis

**Environmental Permitting** 

Hydrologic and Hydraulic Design

Stormwater Management

Erosion and Sedimentation Control

#### Certifications / Training

ASCE Pumping System Design for Civil Engineers, 2012

ASCE Dam Breach Analysis Using HEC-RAS, 2010

PennDOT H&H and Permitting Procedures, NTM Engineering, 2009

OSHA 10-Hour Safety

Contech Erosion Control Design Short Course, 2008

ASCE/EWRI-GIS/GPS Applications for Combined and Sanitary Sewer Systems, 2007

#### Industry Experience

GAI Consultants, Inc., 2007-Present

University of Pittsburgh, 2005-2007

## **Professional Summary**

Mr. Scheller specializes in hydrology and hydraulics, stormwater management (SWM), and erosion and sediment control (E&SC), as well as general civil engineering. He provides hydrologic and hydraulic (H&H) design and analysis for bridges, culverts, channels, ponds, dams, stream encroachments, impoundments and wetlands. Mr. Scheller utilizes the latest computer models to analyze pumping systems, gravity flow (conduit and open channel), storage facilities, and hypothetical dam breach events.

Mr. Scheller assists with Commonwealth of Pennsylvania and United States Army Corps of Engineers Joint Permit application preparation, including dam, culvert, and general permits, and develops E&SC Plans for construction activities. He also prepares Water Quality Management Permits

Mr. Scheller's experience with hydrologic/hydraulic computer models includes: HEC-RAS, HEC-HMS, FLO-2D, Storm CAD, SCS TR-20, SCS TR-55, HEC-1, HEC-2, DAMBRK, PondPack, Hydraflow, and HY-8.

### Select Professional Experience

- Final Hydraulic Design Report for the Yon Peraldo Memorial Bridge and the Duhring Street Bridge for the West Virginia Department of Transportation in Mercer County, West Virginia. Project Engineer responsible for reviewing the H&H analyses prepared by LA Gates Company for consistency with GAI structure design and permitting requirements
- Logan County Flood Assessments & FEMA Flood Reconstruction Projects, located in Logan County, West Virginia for the Logan County Commission. H&H Technical Lead. GAI provided engineering services to support several flood mitigation related projects planned to be funded by the FEMA Hazard Mitigation Grant Program. Services included HEC-RAS Modeling, Flood Protection, Stormwater Management, Construction Engineering and Inspection, Foundation Studies, Civil/Site Engineering, and Surveying.
- SR 0228 / SR 0079 Interchange Project for PennDOT, District 10-0, in Butler County, Pennsylvania. Project engineer responsible for the H&H analysis and report submittal for modification of three culverts at the interchange as well as a wetland construction and stream relocation.

- Jonathan Run Acid Water Treatment Plant Design for the University of Pittsburgh in Centre County, Pennsylvania. Assisted in design of an active treatment system for the project, including design recommendations, calculations, and writing of a specification package.
- SR 885 Culvert Replacements over Unnamed Tributaries to Streets Run for the Pennsylvania Department of Transportation (PennDOT), District 11-0, in Allegheny County, PA. Project Engineer responsible for H&H analyses for the replacement of four structures along a single stream network. Analyses included development of a continuous HEC-RAS hydraulic model to analyze the entire reach and design of a 1,200-foot long open channel to replace an existing culvert. A single H&H Report was submitted and the project was granted the required permits.
- Solid Waste Management Facility, Wise County, Virginia. Engineering analysis for stabilization of underground coal mines beneath proposed waste management facility. Prepared a certification report for the mine stabilization program.
- Culvert for the proposed relocation of Valley Church Road over Rush Run in Morris Township, Greene County, Pennsylvania. Project Engineer responsible for H&H analysis of a new 92-foot long culvert and other associated features of a roadway modification project. The H&H Report was submitted with the Joint Permit Application.
- Twilight Compressor Station Culvert for a proposed access road over a tributary to Pike Run in West Pike Run Township, Washington County, Pennsylvania. Project Engineer responsible for H&H analysis of the replacement structure and submission of the H&H Report. The proposed structure is to replace a previously permitted temporary crossing.
- Culvert for a proposed access road over Pierce Brook for Trans-Allegheny Interstate Line Company in Keating Township, McKean County, Pennsylvania. Project Engineer responsible for H&H analysis of a new 95-foot-long box culvert carrying a proposed access road to the Pierce Brook Substation. The project was located in a FEMA approximate study area. The H&H Report was submitted with the Joint Permit Application.
- SR 0019 Sections B05 and B06 Bridge Replacements for PennDOT, District 1-0, in Mercer County, Pennsylvania. Project Engineer responsible for H&H analysis of the replacement of B06 and review of the analysis conducted for the replacement of B05. H&H Reports were submitted for each structure. Analysis of B06 included a multiple opening model in HEC-RAS. Permits have been granted for both projects and construction for B05 has begun.
- SR 4009 Section A10 over Girty's Run, Babcock Boulevard Bridge Replacement for PennDOT, District 11-0, in Allegheny County, Pennsylvania. Project Engineer responsible for H&H analysis of the replacement structure, which was in a detailed FEMA study zone and required construction of a temporary pedestrian bridge.
- S.R. 0051 and S.R. 0088 Intersection Improvements Project, PennDOT, District 11-0, in Allegheny County, Pennsylvania. Intersection improvements project requiring environmental, traffic, geotechnical, and hydrologic studies. Project Engineer responsible for H&H analyses for the replacement and construction of multiple structures over Saw Mill Run and Weyman Run. Portions of the project were in a detailed FEMA study area.
- SR 0119 Bridge Replacement over Big Run for PennDOT, District 10-0, in Jefferson County, Pennsylvania. Project Engineer responsible for H&H analysis of the replacement structure, and submission of an H&H Report.
- Flue Gas Desulphurization (FGD) and Gypsum Area Sump at a Generating Station in New Florence, Pennsylvania. Project Engineer responsible for H&H Design of a 1.5-million-gallon concrete storage sump to replace an existing stormwater pond. Design was included in the Water Quality Management Permit for the facility as well as the construction package and included detailed analysis of the water balance associated with the FGD system and Ash Handling system.

Transforming Ideas Into Reality®



## Joseph States, PE, MS Assistant Engineering Manager

#### Education

MS, Structural Engineering, 2011, Lehigh University

BS, Civil and Environmental Engineering,2009, Carnegie Mellon University

#### Registrations

Professional Engineer (PE): PA, OH, WV

#### Skills

Structural Engineering Design and Analysis

Foundations Engineering Analysis and Design

Retaining Wall System Design

#### Industry Experience

GAI Consultants, Inc., 2011-Present

Paul C. Rizzo Associates, Inc., 2009

Geo-Solutions, 2008

#### **Professional Summary**

Mr. States specializes in structural engineering and design of steel and concrete structures, structural assessments, and structural rehabilitation. His experience includes complex steel framing systems, mechanical and electrical equipment support, concrete mat foundations, clarifiers and other environmental concrete structures, parking garage assessment and rehabilitation projects, transmission line and substation structures. He is proficient in MathCAD, AutoCAD, and RISA and has worked with He is proficient in MathCAD, AutoCAD, and RISA and has worked with REVIT, Microstation, PLS-CADD, STAAD Pro, and GT Strudl.

### **Professional Experience**

- Dent's Run Substation Expansion Foundation Design in Marion County, West Virginia (WV). Designed pile and mat foundations for substation equipment with a leveling system to accommodate settlement due to anticipated long-wall mining.
- Acid Mine Drainage (AMD) Water Treatment Facility Structure Design in Cresson, Pennsylvania (PA) for the PA Department of Environmental Protection (PADEP). Designed structural elements of an acid mine drainage treatment plant including a concrete clarifier, steel mezzanine and pipe bridge, and concrete foundations for various tanks and pieces of equipment.
- Effluent Limitations Guidelines (ELG) compliance support at two WV coal fired generation stations. Engineer responsible for tank evaluation and structural design support relating primarily to tank repairs and foundations. GAI provided the clients with 30% design packages for storage and treatment of the flue gas desulfurization (FGD) wastewater to comply with the National Pollutant Discharge Elimination System (NPDES) permits that became effective in 2018 at the stations. The scope of the project included biological treatment vendor coordination, pump selection, existing tank evaluations, pipeline routing and design, and engineering estimates of probable costs.
- Stewart and Stalnaker Hall Structural Condition Assessment, West Virginia University, Morgantown, WV. Structural Engineer. GAI prepared the Structural Condition Assessment and Report for Stewart Hall, a three-story stone building which included a full basement constructed in 1902, and Stalnaker Hall, originally a girl's dormitory and constructed around 1916.

- Engineering services to assist in providing power for condensate systems in Marshall and Wetzel Counties, WV. Prepared site maps and cost estimates to provide three-phase power to more than 30 gas pipeline and pump station locations.
- Conveyor and Mine Belt Changing Platform Design Project. Designed structural steel conveyor bents and a steel platform to support conveyor operations.
- University Avenue Parking Garage, Morgantown Parking Authority, Morgantown, West Virginia. Structural Engineer. Performed a condition assessment of the four-story post tensioned, cast-in-place concrete parking garage. The condition assessment included performing a visual and sounding survey on the top and underside of the garage slabs, beams, columns and slab on grade. GAI also observed the condition of the elevator, the stair towers and existing garage drainage. Prepared a condition assessment report which included repair recommendations and classified each repair as immediate, short-term. (within one year) or long-term repair (one to five years). GAI prepared an Engineers Opinion of Probable Construction costs for the proposed repairs. GAI also prepared repair construction drawings and specifications.
- Wet Weather Equalization Facility Condition Assessment, Penn Hills, PA for the Allegheny County Sanitary Authority (ALCOSAN). Structural engineer responsible for a structural inspection of sites including above ground and underground tanks, and site buildings. Prepared a condition assessment report which included repair recommendations and classified each repair as immediate, or non-essential repair. GAI prepared an Engineers Opinion of Probable Construction costs for the proposed repairs.
- Bradford Dam Rehabilitation for the Bradford City Water Authority, City of Bradford, PA. Provided structural design and assembled structural drawings for rehabilitation and extension of stilling basin.
- Cross Creek Dam Sluice Gate Repair in Washington County, PA for the Washington County Planning Commission. Designed sluice gate replacement including the development of specifications and drawings.
- Landfill Culvert Bridge Structure Design in Ghent, Kentucky. Prepared calculations for the design of a 30-foot composite steel beam and concrete slab bridge.
- Full-Service Facilities Engineering Program, located at U.S. Government Facilities in the United States. Structural Engineer for over 25 projects, providing conceptual and final design packages for structural and architectural systems. Projects range from programing and design services for individual buildings and campus wide systems, with respect to facility expansion, modification, and demolition projects. Type of buildings include high bay testing laboratories, manufacturing facilities, office buildings, maintenance facilities, and emergency response/security facilities. Design work included REVIT models and RISA analysis models.
- Structural evaluation of a 90-year-old decommissioned Buzzard Pt. power plant building to be modified to contain Gas-Insulated Substation equipment, located in Washington, DC. Responsible for performing condition assessment and field verification of the existing framing system, conceptual design of three concepts to remove existing columns and framing to provide adequate space for the proposed equipment, and preparation of a summary report with recommendations and opinions of estimated construction cost. GAI performed a 3-dimenstional point cloud survey of the power plant interior and the data was utilized for our RISA analysis of the existing framing system. The data is proposed to be used as the basis of our REVIT model in the upcoming final design phase of the project.
- Fender Design for 500kV transmission line structures in the James River in Newport News and James City Counties, and the Rappahannock River, located in Virginia (VA). Designed fiber reinforced polymer fender structures to protect transmission towers from vessel impact.
- Structural Behavior Laboratory Teaching Assistant (TA), Lehigh University, Bethlehem, PA. Acting as TA, designed five components that were tested to failure, oversaw construction, and testing. Labs included reinforced concrete beams, concrete columns, steel tension connections, continuous steel beam, and reinforced concrete slab.

Transforming Ideas Into Reality®



## Charles A. Cook (Alex)

Senior Project Environmental Specialist

#### Education

BS, Biology, 2006, West Virginia State University

#### Skills

Environmental Investigation, Sampling, Analysis

Wetland Delineation

**Environmental Permitting** 

Threatened and Endangered Species Surveys

#### Certifications / Training

Approved Surveyor for Running Buffalo Clover, West Virginia Division of Natural Resources

Wetland Delineation Training, North Carolina State University, 2008

NEPA and Transportation Decision Making, National Highway Institute (USDOT/ FHWA), 2009

Ohio EPA QHEI Training, Ohio EPA, 2008

24-hour MSHA Training

#### Industry Experience

GAI Consultants, Inc., 2014-Present

Michael Baker, 2007-2014

## **Professional Summary**

Mr. Cook specializes in environmental and biological surveys and field assessments for private and public clients, including wetland delineations, jurisdictional stream determinations, vegetation surveys, benthic and water quality sampling, fish and herpetology studies, and threatened and endangered species surveys. He is familiar with current West Virginia (WV) and federal regulations, including the Section 401 and 404 permitting process [Clean Water Act (CWA)] and Section 7 consultation [Endangered Species Act (ESA)].

He demonstrates a strong knowledge of current federal, state, and local regulations pertaining to permitting and agency coordination for environmental and natural resource concerns relating to surface waters and navigable rivers, floodplains, national forests, and threatened and endangered species, among other subjects.

Over his career, Mr. Cook has helped develop, plan, permit, and monitor several large stream and wetland mitigation projects for both public and private clients inside and outside of West Virginia. To support project needs, including permitting and mitigation, Mr. Cook also has experience planning and conducting a variety of environmental and biological support surveys such as wetland delineations, jurisdictional stream determinations, vegetation surveys, benthic and water quality sampling, hydrogeomorphic assessments, habitat assessments, fish and herpetology studies, and threatened and endangered species surveys.

### **Professional Experience**

 UNT #1 of Teter Creek, Phase I (Site Acquisition) and Phase II (Pre-Construction Design) In-Lieu-Fee (ILF) Stream and Wetland Mitigation Program, West Virginia Department of Environmental Protection (WVDEP), Barbour County, West Virginia.
 Environmental Lead: Responsible for environmental tasks including stream and wetland delineations, stream assessments (for habitat, hydrogeomorphology, water quality, and benthic macroinvertebrates), environmental permitting (U.S. Army Corps of Engineers (USACE)/404 permit, WVDEP 401 certification, U.S. Fish and Wildlife Service (USFWS) Section 7 coordination, etc.), and mitigation calculations using West Virginia Stream and Wetland Valuation Metric to determine mitigation debits from impacts and mitigation credits for proposed restoration activities.

- City of Nitro Streambank Restoration Project, City of Nitro, Nitro, West Virginia. Environmental Permitting Lead: Responsible for supplemental stream and wetland delineations, stream assessments (for habitat, hydrogeomorphology, water quality, and benthic macroinvertebrates), mitigation calculations using WV SWVM to determine mitigation debits (for impacts), and environmental permitting including the U.S. Army Corps of Engineers (USACE)/404 authorization and WVDEP/401 certification. The project involved land acquisition, easement, preparation/recording, survey, environmental baseline assessments, mitigation plan and design, permitting, and bidder document preparation.
- Coalfields Expressway West Helen to Allen Creek and Allen Creek to Big Ridge Mitigation Analysis and Summary, WVDOH, McDowell County, West Virginia. Environmental Associate. Mr. Cook along with representatives from West Virginia Department of Environmental Protection (WVDEP) conducted stream assessments, including benthic macroinvertebrate sampling and analysis, water quality, and habitat for stream impacts associated with a constructed road grade for the Coalfields Expressway between West Allen and Big Ridge in McDowell County, WV. Data collected was used to for analysis with the SWVM to fulfill mitigation commitments.
- On- and Off-Site Restoration and Mitigation Plan, West Virginia. Environmental Lead: Responsible for environmental tasks including stream and wetland delineations, stream assessments (for habitat, hydrogeomorphology, water quality, and benthic macroinvertebrates), environmental permitting (Army Corps/404 permit, WVDEP 401 certification, USFWS Section 7 coordination, etc.), and mitigation calculations using WV SWVM to determine mitigation debits from impacts and mitigation credits for proposed restoration activities.
- West Virginia Route 14 Mineral Wells to Pettyville EA, WVDOH Wood County, West Virginia. Environmental Associate. Conducted environmental evaluations and field assessments to study alternatives for the upgrade of a portion of WV 14 in Wood County between Mineral Wells and Pettyville. Responsibilities involved conducting surface water delineations, stream assessments, structural inventories, hazardous waste analysis, socioeconomic impacts analysis, and Section 7 coordination to support and prepare the associated EA documentation.
- Appalachian Corridor H, Davis-to-Bismarck Section 404 Permit Modification, WVDOH, Tucker and Grant Counties, West Virginia. Environmental Associate responsible for revising existing Section 404 Permit for stream and wetland impacts following design changes to the previously authorized alignment. Modification included delineation of potentially jurisdictional resources along the 16.5-mile revised alignment between Davis and Bismarck, WV. The delineation consisted of approximately 135 acres of high elevation bog wetland along Beaver Creek for inclusion in the Cheat River Watershed Mitigation and Preservation Plan developed to offset impacts of the multiple sections of Appalachian Corridor H as part of the Davis-to-Bismarck 404 Modification.
- Appalachian Corridor H, Kerens-to-Parsons Categorical Exclusion (CE) for Core Boring Activities, WVDOH, Randolph and Tucker Counties, West Virginia. Environmental Associate. Assisted in development of two (2) CE documents for core boring activities proposed to support geotechnical analysis along two segments of the Kerens-to-Parsons Section of Appalachian Corridor H. Specifically, Mr. Cook coordinated and conducted analyses for threatened and endangered species, including mist net surveys for bat species, botanical surveys for running buffalo clover and small whorled pogonia, and consultation for the West Virginia northern flying squirrel and Cheat Mountain salamander. Additionally, a habitat analysis was prepared for species listed on the regional forester's sensitive species list and coordinated with the United States Forest Service for authorization of those activities proposed within the Monongahela National Forest.
- Coonskin Park Access EA, WVDOH, Kanawha County, West Virginia. Environmental Associate. Contributed to the preparation of an EA to study alternatives for the relocation of an alternative access route to Coonskin Park, including a bridge over the Elk River in Kanawha County, WV, which is known to contain sensitive threatened and endangered species. Mr. Cook helped facilitate State and federal agency coordination for threatened and endangered species and performed research to support archaeological resource studies and socioeconomic impacts, including environmental justice analysis.



## Terry Queen Lead Construction Technician

#### Education

Drafting and Design, 1992, West Virginia Institute of Technology

Math & Physical Education, 1986, West Virginia Northern Community College

#### Skills

**Construction Monitoring** 

**Civil Engineering** 

Subsurface Sampling and Testing

Certifications / Training

Troxler Nuclear Densometer Certified

ACI Certified

WVDOH Portland Cement Concrete Inspector

40-Hour HAZWOPER Health and Safety Training

10-Hour OSHA Construction Safety Trained

OSHA 30-Hour Hazard Recognition Training

Certified CQA Geosynthetic Materials and Compacted Clay Liner Inspector

Virginia Responsible Land Disturber Trained

WVDOH Compaction Inspector

#### Industry Experience

GAI Consultants, Inc., 1995-Present

Ultrasonic Specialists, Inc., 1994-1995

Dan Hill Construction Company, 1989-1992

D.E. Leonard & Associates, 1987-1988

WACO, 1986-1987

### **Professional Summary**

Mr. Queen specializes in construction monitoring for impoundment, site closure, infrastructure, and municipal projects. He provides drafting for site planning, earthwork detailing, and pre-mining and pre-blast surveys. Mr. Queen develops preliminary and final designs for mine reclamation sites and mining permits, and site development, and prepares construction drawings for highway and bridge projects. He compiles engineering data from a variety of sources; processes data using well-defined methods and presents data in prescribed formats.

### Select Professional Experience

- Abandoned Mine Lands (AML) Projects, Southern West Virginia, West Virginia Department of Environmental Protection (WVDEP), Office of Abandoned Mine Lands. Assisted with preparation of hydraulic/hydrology calculations, supporting documentation for engineering construction cost estimate, U.S. Army Corps of Engineers (USACE) 404 applications, and grading of regarding of exposed refuse spoil piles for three projects.
- Participated in the preliminary and final site planning design of AML sites for the WVDEP. Surveying, design drafting, site grading, haul roads, and drainage design.
- Laurel Point Stripe Geotechnical investigation for WVDEP, Office of Abandoned Mine Lands, Laurel Point, West Virginia. Duties include monitoring of drilling activities, daily bore logs, soil and coal refuse sampling and rock core sampling.
- Greystone Mine Drainage Project, WVDEP, Office of Abandoned Mine Lands, Morgantown, West Virginia. Geotechnical investigation for this AML Project. Duties include monitoring of drilling activities, daily bore logs, soil and coal refuse sampling and rock core sampling.
- Owings Mine Complex, Harrison County, West Virginia. Evaluated water quality and potential passive Acid Mine Drainage (AMD) treatment system design at the mine complex site. Project included identifying monitoring points (streams and AMD discharges), sampling monitoring points for three months and drafting conceptual design of passive AMD treatment system.
- Owings Mine Complex, Harrison County, West Virginia. Subsurface investigation, grading and drainage design for four refuse piles and various other refuse areas, design of seals for 18 mine portals.

- Latrobe (Gibson) Landslide II Project, WVDEP, Office of Abandoned Mine Lands, Latrobe, West Virginia.
   Engineering work required to initiate an abatement plan to stabilize the hillside and abate the hazards associated with the land movement for the landslide.
- Omega Mine Complex, WVDEP, Office of Abandoned Mine Lands, Monongalia County, West Virginia. Prepared construction documents for the project. The project involved the injection of coal combustion byproduct grouts into mine workings to help alleviate the generation of AMD. Work included preparation of drawings.
- Harris AMD Project, WVDEP, Office of Abandoned Mine Lands, Harrison County, West Virginia. Prepared construction documents for the Harris AMD site. Project included designing channels, wet seals, drain pipes, and preparing drawings.
- Monitored construction of 600,000 cubic yard rock buttress for a failed coal slurry impoundment. Work
  included monitoring of activities, troubleshooting, preparing daily logs and construction administration
  coordination for the WVDEP.
- Construction monitoring for closure of municipal solid waste landfills. Work included monitoring construction activities, preparing daily reports and trouble shooting in Fayette, Kanawha, Mingo, and Braxton Counties for the WVDEP, Office of Waste Management. Closure activities included waste regrading, leachate collection, and soil caps.
- Water supply inventories and water sample collection for the Phase II water feasibility study for the Weaver-Junior Study Area in Barbour and Randolph Counties, West Virginia for the WVDEP.
- Construction monitoring for reclamation of a failed coal slurry impoundment. Construction included earthwork, rock buttress, and drainage channels.
- Construction oversight for a landslide reclamation project of a valley fill in Fayette County, West Virginia. Construction included collecting drainage in rock drains, rock buttress, earthwork, and drainage channels.
- Well Pad Project, Marshall and Wetzel Counties, West Virginia. Lead construction monitor inspector. Work
  included monitoring slope stabilization for failed well pads, erosion and sediment control best management
  practices associated with development of well pads, and the Blake Fork stream restoration.
- Duhring Street Pony Truss Bridge Replacement Project, West Virginia Department of Transportation, Division of Highways (WVDOH), Town of Bramwell, Mercer County, West Virginia. Performed geotechnical investigation services for the project. Construction was completed in 2016.
- Willowwood Bridge Replacement Project, WVDOH, Summers County, West Virginia. Performed geotechnical investigation services for the project. Duties include monitoring of drilling activities and daily bore logs, soil sampling, and rock core sampling.
- Shotcrete Soil/Rock Nail South Wall and North Wall Complex Project, Power Plant Flue-gas Desulfurization (FGD) Landfill. Performed construction monitoring services for the project. Project included two soil nail shotcrete wall up to 70 feet in height, sedimentation pond, leachate holding basin, leachate and electrical pipeline and conduit to connect to the South Pond Complex, and installation of a 72-inch diameter clean water diversion culvert.
- Assisted with preparing National Pollutant Discharge Elimination System (NPDES) Stormwater construction
  permits and erosion and sediment control plans for three natural gas transmission pipeline projects in West
  Virginia and Pennsylvania.
- Prepared construction documents for a subsidence project in Fairmont, West Virginia. Project involved drafting of layout of injection plan for grouting under three residences; and preparing drawings.
- Geotechnical investigation for the WVDOT Summersville Regional DMV Office in Nicholas County, West Virginia. Duties include monitoring of drilling activities, daily bore logs, soil and coal refuse sampling and rock core sampling.

Transforming Ideas Into Reality®



## **Jeremy Slodowick**

Senior Lead Designer

#### Education

AST, Computer Drafting and Design

#### Skills

Computer Aided Design and Drafting (CADD)

Construction Administration

Project Planning and Coordination

**Quality Assurance** 

Staff Training and Development

#### Certifications / Training

ACI Certification of Concrete Field Testing Technician—Grade I

Troxler Nuclear Gauge Safety Certification

#### Industry Experience

GAI Consultants, Inc., 2010-Present

WK Dickson & Company, Inc. 2008-2010

Edward Pinckney Associates, LTD, 2005-2008

Marshall, Tyler, Rausch, LLC, 2003-2005

### **Professional Summary**

Mr. Slodowick specializes in grading design and developing construction documents, as-built drawings, master plans, surveys and permit applications, including creating and refining conceptual and construction details. He has in-depth knowledge of AutoCAD Civil3D, as well as AutoTURN, Bluebeam PDF Revu, Adobe Photoshop, MicroStation, and Acrobat. Mr. Slodowick uses CAD software to create surveys, design site layout and grading, and create construction plans, sections, and details. He also develops cost estimates, specifications, construction phasing and schedules, interprets municipality and regulatory codes. Mr. Slodowick has also performed construction administration services including project scheduling and quality control for earthwork construction and erosion and sedimentation control.

### Select Professional Experience

- Assists Civil Engineers to develop site grading and drainage, roadway design, erosion control, site phasing, and construction details.
- Assists Structural Engineers to create construction plans, details, schedules, and as-built drawings.
- Assists Mechanical Engineers to develop as-built drawings for piping and electrical projects.
- Coordinates with Surveyors, Field Technicians, and GIS Specialists to develop surveys and as-built drawings.
- Performed construction monitoring on multiple gas compressor station grading projects and a Federal Aviation Administration paving project.
- Coordinates work schedules between multiple projects, offices, and staff to manage deadlines and budgets.
- Reviews project deliverables for accuracy, code compliance, and adherence to company or client standards.
- Mentors and trains new staff members.
- Project experience includes power plant landfills, disposal piping, waste facility ponds and dams, natural gas pipeline routing and well pads, haul and access roadways, wind farm layout, nuclear power plant auxiliary facilities, crane structures, pipeline and electrical routing, municipal waterlines, retail development, and residential development





Department of Administration Purchasing Division 2019 Washington Street East Post Office Box 50130 Charleston, WV 25305-0130

## State of West Virginia Centralized Expression of Interest Architect/Engr

			-
Proc Folder:	1015139		Reason for Modification:
Doc Description:	AML/EOI Carbondale (Hill) Portals Phase II		
Proc Type:	Central Purchase Order		
Date Issued	Solicitation Closes	Solicitation No	Version
2022-03-22	2022-04-14 13:30	CEOI 0313 DEP2200000010	1

BID RECEIVING LOCATION	
BID CLERK	
DEPARTMENT OF ADMINISTRATION	
PURCHASING DIVISION	
2019 WASHINGTON ST E	
CHARLESTON WV 25305	
US	
VENDOR	

Vendor Customer Code: 000000160372			
Vendor Name : GAI Consultants, Inc.			
Address : Charleston Office			
Street: 500 Lee Street, Suite 700			
City : Charleston			
State: West Virginia	Country : United States	<b>Zip</b> : 25301	
Principal Contact : Charles Straley, PE, PLS, MS			
Vendor Contact Phone: 304.541.0854	Extension:		

## FOR INFORMATION CONTACT THE BUYER Joseph E Hager III (304) 558-2306

joseph.e.hageriii@wv.gov

Vendor Signature X

FEIN# 25-1260999

**DATE** April 13, 2022

## All offers subject to all terms and conditions contained in this solicitation

## ADDITIONAL INFORMATION

The Acquisitions and Contract Administration Section of the Purchasing Division ("Purchasing Division") is soliciting Expression(s) of Interest ("EOI" or "Bids") for West Virginia Department of Environmental Protection, Division of Land Restoration, Office of Abandoned Mine Lands and Reclamation (WVDEP-DLR-AML) per the specifications and terms and conditions.

The mission or purpose of the project for which bids are being solicited is to provide the following design services for the Carbondale (Hill) Portals Phase II project ("Project").

.Mine portal reclamation .Drainage control items .Erosion and sediment control .Slope stabilization .Hydrologic and hydraulic analysis

INVOICE TO		SHIP TO	
ENVIRONMENTAL PR	OTECTION	ENVIRONMENTAL PROT	ECTION
OFFICE OF AML&R		OFFICE OF AML&R	
601 57TH ST SE		601 57TH ST SE	
CHARLESTON	WV 25304	CHARLESTON	WV 25304
US		US	
Line Co	mm Ln Desc	Qty	Unit Issue
1 EO	I Engineering Design Services		

Comm Code	Manufacturer	Specification	Model #	
81100000				

## Extended Description:

**EOI Engineering Design Services** 

### SCHEDULE OF EVENTS

<u>Line</u>

<u>Event</u>

Event Date

## **EXPRESSION OF INTEREST** Carbondale (Hill) Portals Phase II CRQS: DEP22\*42

Disclaimer: Effective July 1, 2020, the Purchasing Division will accept electronic proposals for Expressions of Interest via the Vendor Self-Service portal within wvOASIS. Paper submissions after this date are still acceptable.

## TABLE OF CONTENTS:

- 1. Table of Contents
- 2. Section One: General Information
- 3. Section Two: Instructions to Vendors Submitting Bids
- 4. Section Three: Project Specifications
- 5. Section Four: Vendor Proposal, Evaluation, and Award
- 6. Section Five: Terms and Conditions
- 7. Certification and Signature Page

## SECTION ONE: GENERAL INFORMATION

- 1. **PURPOSE:** The Acquisitions and Contract Administration Section of the Purchasing Division ("Purchasing Division") is soliciting Expression(s) of Interest ("EOI" or "Bids") for West Virginia Department of Environmental Protection, Division of Land Restoration, Office of Abandoned Mine Lands and Reclamation (WVDEP-DLR-AML) ("Agency"), from qualified firms to provide architectural/engineering services ("Vendors") as defined herein.
- 2. **PROJECT:** The mission or purpose of the project for which bids are being solicited is to provide the following design services for the Carbondale (Hill) Portals Phase II project ("Project").
  - Mine portal reclamation
  - Drainage control items
  - Erosion and sediment control
  - Slope stabilization
  - Hydrologic and hydraulic analysis

## **EXPRESSION OF INTEREST**

Carbondale (Hill) Portals Phase II CRQS: DEP22\*42

## 3. SCHEDULE OF EVENTS:

Release of the EOI	3/22/2022
Written Questions Submission Deadline04	4/07/2022
Addendum Issued	TBD
Expressions of Interest Opening Date04	4/14/2022
Evaluation Committee List of Three Highest Qualified Firms Provided	TBD
Estimated Date for Interviews of Three Firms	TBD
Price Negotiations Commence with Highest Ranked Firm	TBD

## **EXPRESSION OF INTEREST**

Carbondale (Hill) Portals Phase II CRQS: DEP22\*42

## SECTION TWO: INSTRUCTIONS TO VENDORS SUBMITTING BIDS

Instructions begin on the next page.

## INSTRUCTIONS TO VENDORS SUBMITTING BIDS

**1. REVIEW DOCUMENTS THOROUGHLY:** The attached documents contain a solicitation for bids. Please read these instructions and all documents attached in their entirety. These instructions provide critical information about requirements that if overlooked could lead to disqualification of a Vendor's bid. All bids must be submitted in accordance with the provisions contained in these instructions and the Solicitation. Failure to do so may result in disqualification of Vendor's bid.

**2. MANDATORY TERMS:** The Solicitation may contain mandatory provisions identified by the use of the words "must," "will," and "shall." Failure to comply with a mandatory term in the Solicitation will result in bid disqualification.

3. PREBID MEETING: The item identified below shall apply to this Solicitation.

[] A pre-bid meeting will not be held prior to bid opening

[] A **MANDATORY PRE-BID** meeting will be held at the following place and time:

All Vendors submitting a bid must attend the mandatory pre-bid meeting. Failure to attend the mandatory pre-bid meeting shall result in disqualification of the Vendor's bid. No one individual is permitted to represent more than one vendor at the pre-bid meeting. Any individual that does attempt to represent two or more vendors will be required to select one vendor to which the individual's attendance will be attributed. The vendors not selected will be deemed to have not attended the pre-bid meeting unless another individual attended on their behalf.

An attendance sheet provided at the pre-bid meeting shall serve as the official document verifying attendance. Any person attending the pre-bid meeting on behalf of a Vendor must list on the attendance sheet his or her name and the name of the Vendor he or she is representing.

Additionally, the person attending the pre-bid meeting should include the Vendor's E-Mail address, phone number, and Fax number on the attendance sheet. It is the Vendor's responsibility to locate the attendance sheet and provide the required information. Failure to complete the attendance sheet as required may result in disqualification of Vendor's bid.

All Vendors should arrive prior to the starting time for the pre-bid. Vendors who arrive after the starting time but prior to the end of the pre-bid will be permitted to sign in but are charged with knowing all matters discussed at the pre-bid.

Questions submitted at least five business days prior to a scheduled pre-bid will be discussed at the pre-bid meeting if possible. Any discussions or answers to questions at the pre-bid meeting Revised 02/08/2022

are preliminary in nature and are non-binding. Official and binding answers to questions will be published in a written addendum to the Solicitation prior to bid opening.

**4. VENDOR QUESTION DEADLINE:** Vendors may submit questions relating to this Solicitation to the Purchasing Division. Questions must be submitted in writing. All questions must be submitted on or before the date listed below and to the address listed below to be considered. A written response will be published in a Solicitation addendum if a response is possible and appropriate. Non-written discussions, conversations, or questions and answers regarding this Solicitation are preliminary in nature and are nonbinding.

Submitted e-mails should have solicitation number in the subject line.

**Question Submission Deadline:** 

Submit Questions to: 2019 Washington Street, East Charleston, WV 25305 Fax: (304) 558-3970 Email:

**5. VERBAL COMMUNICATION:** Any verbal communication between the Vendor and any State personnel is not binding, including verbal communication at the mandatory pre-bid conference. Only information issued in writing and added to the Solicitation by an official written addendum by the Purchasing Division is binding.

**6. BID SUBMISSION:** All bids must be submitted electronically through wvOASIS or signed and delivered by the Vendor to the Purchasing Division at the address listed below on or before the date and time of the bid opening. Any bid received by the Purchasing Division staff is considered to be in the possession of the Purchasing Division and will not be returned for any reason. The Purchasing Division will not accept bids, modification of bids, or addendum acknowledgment forms via e-mail. Acceptable delivery methods include electronic submission via wvOASIS, hand delivery, delivery by courier, or facsimile.

The bid delivery address is: Department of Administration, Purchasing Division 2019 Washington Street East Charleston, WV 25305-0130

A bid that is not submitted electronically through wvOASIS should contain the information listed below on the face of the envelope or the bid may be rejected by the Purchasing Division.:

SEALED BID: BUYER: SOLICITATION NO.: BID OPENING DATE: BID OPENING TIME: FAX NUMBER:

Revised 02/08/2022

The Purchasing Division may prohibit the submission of bids electronically through wvOASIS at its sole discretion. Such a prohibition will be contained and communicated in the wvOASIS system resulting in the Vendor's inability to submit bids through wvOASIS. Submission of a response to a Request for Proposal is not permitted in wvOASIS.

**For Request For Proposal ("RFP") Responses Only:** In the event that Vendor is responding to a request for proposal, the Vendor shall submit one original technical and one original cost proposal prior to the bid opening date and time identified in Section 7 below, plus \_\_\_\_\_\_\_ convenience copies of each to the Purchasing Division at the address shown above. Additionally, the Vendor should clearly identify and segregate the cost proposal from the technical proposal in a separately sealed envelope.

**7. BID OPENING:** Bids submitted in response to this Solicitation will be opened at the location identified below on the date and time listed below. Delivery of a bid after the bid opening date and time will result in bid disqualification. For purposes of this Solicitation, a bid is considered delivered when confirmation of delivery is provided by wvOASIS (in the case of electronic submission) or when the bid is time stamped by the official Purchasing Division time clock (in the case of hand delivery).

Bid Opening Date and Time:

Bid Opening Location: Department of Administration, Purchasing Division 2019 Washington Street East Charleston, WV 25305-0130

**8. ADDENDUM ACKNOWLEDGEMENT:** Changes or revisions to this Solicitation will be made by an official written addendum issued by the Purchasing Division. Vendor should acknowledge receipt of all addenda issued with this Solicitation by completing an Addendum Acknowledgment Form, a copy of which is included herewith. Failure to acknowledge addenda may result in bid disqualification. The addendum acknowledgement should be submitted with the bid to expedite document processing.

**9. BID FORMATTING:** Vendor should type or electronically enter the information onto its bid to prevent errors in the evaluation. Failure to type or electronically enter the information may result in bid disqualification.

**10. ALTERNATE MODEL OR BRAND:** Unless the box below is checked, any model, brand, or specification listed in this Solicitation establishes the acceptable level of quality only and is not intended to reflect a preference for, or in any way favor, a particular brand or vendor. Vendors may bid alternates to a listed model or brand provided that the alternate is at least equal to the model or brand and complies with the required specifications. The equality of any alternate being bid shall be determined by the State at its sole discretion. Any Vendor bidding an alternate model or brand should clearly identify the alternate items in its bid and should include manufacturer's specifications, industry literature, and/or any other relevant documentation demonstrating the equality of the alternate items. Failure to provide information for alternate items may be grounds for rejection of a Vendor's bid.

[] This Solicitation is based upon a standardized commodity established under W. Va. Code § 5A-3-61. Vendors are expected to bid the standardized commodity identified. Failure to bid the standardized commodity will result in your firm's bid being rejected.

**11. EXCEPTIONS AND CLARIFICATIONS:** The Solicitation contains the specifications that shall form the basis of a contractual agreement. Vendor shall clearly mark any exceptions, clarifications, or other proposed modifications in its bid. Exceptions to, clarifications of, or modifications of a requirement or term and condition of the Solicitation may result in bid disqualification.

**12. COMMUNICATION LIMITATIONS:** In accordance with West Virginia Code of State Rules §148-1-6.6, communication with the State of West Virginia or any of its employees regarding this Solicitation during the solicitation, bid, evaluation or award periods, except through the Purchasing Division, is strictly prohibited without prior Purchasing Division approval. Purchasing Division approval for such communication is implied for all agency delegated and exempt purchases.

**13. REGISTRATION:** Prior to Contract award, the apparent successful Vendor must be properly registered with the West Virginia Purchasing Division and must have paid the \$125 fee, if applicable.

14. UNIT PRICE: Unit prices shall prevail in cases of a discrepancy in the Vendor's bid.

**15. PREFERENCE:** Vendor Preference may be requested in purchases of motor vehicles or construction and maintenance equipment and machinery used in highway and other infrastructure projects. Any request for preference must be submitted in writing with the bid, must specifically identify the preference requested with reference to the applicable subsection of West Virginia Code § 5A-3-37, and must include with the bid any information necessary to evaluate and confirm the applicability of the requested preference. A request form to help facilitate the request can be found at:

http://www.state.wv.us/admin/purchase/vrc/Venpref.pdf.

**15A. RECIPROCAL PREFERENCE:** The State of West Virginia applies a reciprocal preference to all solicitations for commodities and printing in accordance with W. Va. Code § 5A-3-37(b). In effect, non-resident vendors receiving a preference in their home states, will see that same preference granted to West Virginia resident vendors bidding against them in West Virginia. Any request for reciprocal preference must include with the bid any information necessary to evaluate and confirm the applicability of the preference. A request form to help facilitate the request can be found at: <a href="http://www.state.wv.us/admin/purchase/vrc/Venpref.pdf">http://www.state.wv.us/admin/purchase/vrc/Venpref.pdf</a>.

## 16. SMALL, WOMEN-OWNED, OR MINORITY-OWNED BUSINESSES: For any

solicitations publicly advertised for bid, in accordance with West Virginia Code §5A-3-37(a)(7) and W. Va. CSR § 148-22-9, any non-resident vendor certified as a small, womenowned, or minority-owned business under W. Va. CSR § 148-22-9 shall be provided the same preference made available to any resident vendor. Any non-resident small, women-owned, or minority-owned business must identify itself as such in writing, must submit that writing to the Purchasing Division with its bid, and must be properly certified under W. Va. CSR § 148-22-9 prior to contract award to receive the preferences made available to resident vendors. Preference for a non-resident small, women-owned, or minority owned business shall be applied in accordance with W. Va. CSR § 148-22-9.

**17. WAIVER OF MINOR IRREGULARITIES:** The Director reserves the right to waive minor irregularities in bids or specifications in accordance with West Virginia Code of State Rules § 148-1-4.6.

**18. ELECTRONIC FILE ACCESS RESTRICTIONS:** Vendor must ensure that its submission in wvOASIS can be accessed and viewed by the Purchasing Division staff immediately upon bid opening. The Purchasing Division will consider any file that cannot be immediately accessed and viewed at the time of the bid opening (such as, encrypted files, password protected files, or incompatible files) to be blank or incomplete as context requires and are therefore unacceptable. A vendor will not be permitted to unencrypt files, remove password protections, or resubmit documents after bid opening to make a file viewable if those documents are required with the bid. A Vendor may be required to provide document passwords or remove access restrictions to allow the Purchasing Division to print or electronically save documents provided that those documents are viewable by the Purchasing Division prior to obtaining the password or removing the access restriction.

**19. NON-RESPONSIBLE:** The Purchasing Division Director reserves the right to reject the bid of any vendor as Non-Responsible in accordance with W. Va. Code of State Rules § 148-1-5.3, when the Director determines that the vendor submitting the bid does not have the capability to fully perform or lacks the integrity and reliability to assure good-faith performance."

**20. ACCEPTANCE/REJECTION:** The State may accept or reject any bid in whole, or in part in accordance with W. Va. Code of State Rules § 148-1-4.5. and § 148-1-6.4.b."

**21. YOUR SUBMISSION IS A PUBLIC DOCUMENT:** Vendor's entire response to the Solicitation and the resulting Contract are public documents. As public documents, they will be disclosed to the public following the bid/proposal opening or award of the contract, as required by the competitive bidding laws of West Virginia Code §§ 5A-3-1 et seq., 5-22-1 et seq., and 5G-1-1 et seq. and the Freedom of Information Act West Virginia Code §§ 29B-1-1 et seq.

# DO NOT SUBMIT MATERIAL YOU CONSIDER TO BE CONFIDENTIAL, A TRADE SECRET, OR OTHERWISE NOT SUBJECT TO PUBLIC DISCLOSURE.

Submission of any bid, proposal, or other document to the Purchasing Division constitutes your explicit consent to the subsequent public disclosure of the bid, proposal, or document. The Purchasing Division will disclose any document labeled "confidential," "proprietary," "trade secret," "private," or labeled with any other claim against public disclosure of the documents, to include any "trade secrets" as defined by West Virginia Code § 47-22-1 et seq. All submissions are subject to public disclosure without notice.

**22. INTERESTED PARTY DISCLOSURE:** West Virginia Code § 6D-1-2 requires that the vendor submit to the Purchasing Division a disclosure of interested parties to the contract for all contracts with an actual or estimated value of at least \$1 million. That disclosure must occur on the form prescribed and approved by the WV Ethics Commission prior to contract award.

A copy of that form is included with this solicitation or can be obtained from the WV Ethics Commission. This requirement does not apply to publicly traded companies listed on a national or international stock exchange. A more detailed definition of interested parties can be obtained from the form referenced above.

**23. WITH THE BID REQUIREMENTS:** In instances where these specifications require documentation or other information with the bid, and a vendor fails to provide it with the bid, the Director of the Purchasing Division reserves the right to request those items after bid opening and prior to contract award pursuant to the authority to waive minor irregularities in bids or specifications under W. Va. CSR § 148-1-4.6. This authority does not apply to instances where state law mandates receipt with the bid.

**24. EMAIL NOTIFICATION OF AWARD:** The Purchasing Division will attempt to provide bidders with e-mail notification of contract award when a solicitation that the bidder participated in has been awarded. For notification purposes, bidders must provide the Purchasing Division with a valid email address in the bid response. Bidders may also monitor wvOASIS or the Purchasing Division's website to determine when a contract has been awarded.

## **EXPRESSION OF INTEREST**

Carbondale (Hill) Portals Phase II CRQS: DEP22\*42

## SECTION THREE: PROJECT SPECIFICATIONS

**1. Background:** Firms are to be licensed Architectural/Engineering Firms (A/E) in the State of West Virginia and should be familiar with and have successful track record of design of similar projects. The anticipated contract will be for "full service" A/E design. Aspects of the design are to include, but not be limited to; Civil, Geological and Hydrological.

The successful A/E Firm will be responsible for design of the following:

- Mine portal reclamation
- Drainage control items
- Erosion and sediment control
- Slope stabilization
- Hydrologic and hydraulic analyses

Preliminary design documents will be due 60 days from the issuance of the Purchase Order.

A site visit will be performed with the highest scoring Vendor during the negotiation phase of this solicitation.

- 2. **Project and Goals:** The project goals and objectives are listed below. Vendors should discuss any anticipated concepts and proposed methods of approach for achieving each of the listed goals and objectives:
  - 2.1. Develop construction plans and technical specifications for all aspects to reclaim mine portals, drainage control, slope stabilization, and erosion and sediment control.
  - 2.2. Obtain all required permits.
- **3. Qualifications, Experience, and Past Performance:** Vendors should provide information regarding its employees, such as staff qualifications and experience in completing similar projects; references; copies of any staff certifications or degrees applicable to this project; proposed staffing plan; descriptions of past projects completed entailing the location of the project, project manager name and contact information, type of project, and the project goals and objectives and how they were met.

The response should be presented in concise format which defines the corporation history and the experience, qualifications, and performance data of the firm's staff as requested by the AML Consultant Qualification Questionnaire (CQQ), Attachment "A" and the AML and Related Project Experience Matrix (RPEM), Attachment "B".

## **EXPRESSION OF INTEREST** Carbondale (Hill) Portals Phase II CRQS: DEP22\*42

AML Consultant Qualification Questionnaire (CQQ) should be completed and submitted with Vendor's submitted response to be eligible (See Attachment "A"). AML and Related Project Experience Matrix (RPEM) should also be completed and submitted with Vendor's submitted response to be eligible (See Attachment "B").

- **4. Oral Presentations/Interviews:** The Agency will conduct individual interviews with the three vendors that are determined to be the most qualified to provide the required service. During oral presentations/interviews, vendors may not alter or add to their submitted proposal, but only clarify information already submitted. A description of the materials and information to be presented is provided below:
  - **4.1.** Materials and Information Required at Oral Presentation/Interviews:

An Oral Presentation will be conducted with the three firms selected as the most qualified by the WVDEP Selection Committee. The Committee will schedule the interviews. The format for the interviews will be a 15–30-minute PowerPoint presentation consisting, at a minimum, of the following:

- Corporate/personnel experience as it relates to the project or projects
- Proposed project management plan
- Key personnel available for the proposed work
- Proposed subcontractors (mapping, geotechnical, etc.)
- Product quality control
- Project cost control
- Project Schedule

## **EXPRESSION OF INTEREST**

Carbondale (Hill) Portals Phase II CRQS: DEP22\*42

## SECTION FOUR: VENDOR PROPOSAL, EVALUATION, & AWARD

- 1. Economy of Preparation: EOIs should be prepared simply and economically, providing a straight-forward, concise description of the firm's abilities to satisfy the requirements and goals and objectives of the EOI. Emphasis should be placed on completeness and clarity of content. The response sections should be labeled for ease of evaluation.
- 2. BIDS MUST NOT CONTAIN PRICE INFORMATION: The State shall select the best value solution according to W. Va. Code §5G-1-3. In accordance with Code requirements, no "price" or "fee" information is permitted in the Vendor's EOI response.
- **3. Evaluation and Award Process:** Expressions of Interest for projects estimated to cost \$250,000 or more will be evaluated and awarded in accordance with W.Va. Code §5G-1-3. That Code section requires the following related to evaluation and award:
  - 3.1. Selection Committee Evaluation and Negotiation: A committee comprised of three to five representatives of the agency initiating the request shall:
    - 3.1.1. evaluate the statements of qualifications and performance data and other material submitted by the interested firms and select three firms which in their opinion are the best qualified to perform the desired service.
    - 3.1.2. conduct interviews with each of the three firms selected.
    - 3.1.3. rank the three selected firms in order of preference
    - 3.1.4. commence scope of service and price negotiations with the highest qualified professional firm.

If negotiations are successful, the contract documents will be forwarded to the WV Purchasing Division for review and approval, and then to the WV Attorney General's office for review and approval as to form. Once approved, a formal contract will be issued to the Vendor.

Should the agency be unable to negotiate a satisfactory contract with the professional firm considered to be the most qualified at a fee determined to be fair and reasonable, the agency will then commence negotiations with the second most qualified firm, and so on, until an agreement is reached, or the solicitation is cancelled.

## **EXPRESSION OF INTEREST** Carbondale (Hill) Portals Phase II CRQS: DEP22\*42

3.2. **Three Firm Evaluation Rankings:** The Agency will evaluate the three firms that have been determined most qualified to perform the desired service. The evaluation criteria are defined in the Procurement Specifications section and based on a 100-point total score. Points shall be assigned based upon the Vendor's response to the evaluation criteria as follows:

		Total	100
•	Oral Interview	(35) Points Po	ossible
•	Goals and Objectives: – Anticipated Concepts and Methods of Approach	(30) Points Po	ossible
•	Qualifications, Experience, and Past Performance	(35) Points Po	ossible

3.3 **Contractor Information Form (AVS):** Vendor must complete an AVS (Applicant Violator System) form to request an eligibility evaluation from the Office of Surface Mining Reclamation and Enforcement. This requirement applies to contractors and their sub-contractors and is found under OSMRE's regulations at 30 CFR 874.16. Vendor must sign and date it. Form must be completed within 30 days of award to be considered for award. The completion of the form will be requested by the Agency after evaluation and prior to award of the purchase order.

## **EXPRESSION OF INTEREST**

Carbondale (Hill) Portals Phase II CRQS: DEP22\*42

## SECTION FIVE: TERMS AND CONDITIONS

Terms and conditions begin on the next page.

## GENERAL TERMS AND CONDITIONS:

**1. CONTRACTUAL AGREEMENT:** Issuance of an Award Document signed by the Purchasing Division Director, or his designee, and approved as to form by the Attorney General's office constitutes acceptance by the State of this Contract made by and between the State of West Virginia and the Vendor. Vendor's signature on its bid, or on the Contract if the Contract is not the result of a bid solicitation, signifies Vendor's agreement to be bound by and accept the terms and conditions contained in this Contract.

**2. DEFINITIONS:** As used in this Solicitation/Contract, the following terms shall have the meanings attributed to them below. Additional definitions may be found in the specifications included with this Solicitation/Contract.

**2.1. "Agency"** or **"Agencies"** means the agency, board, commission, or other entity of the State of West Virginia that is identified on the first page of the Solicitation or any other public entity seeking to procure goods or services under this Contract.

2.2. "Bid" or "Proposal" means the vendors submitted response to this solicitation.

**2.3. "Contract"** means the binding agreement that is entered into between the State and the Vendor to provide the goods or services requested in the Solicitation.

**2.4. "Director"** means the Director of the West Virginia Department of Administration, Purchasing Division.

**2.5. "Purchasing Division"** means the West Virginia Department of Administration, Purchasing Division.

**2.6. "Award Document"** means the document signed by the Agency and the Purchasing Division, and approved as to form by the Attorney General, that identifies the Vendor as the contract holder.

**2.7. "Solicitation"** means the official notice of an opportunity to supply the State with goods or services that is published by the Purchasing Division.

**2.8. "State"** means the State of West Virginia and/or any of its agencies, commissions, boards, etc. as context requires.

**2.9. "Vendor"** or "**Vendors**" means any entity submitting a bid in response to the Solicitation, the entity that has been selected as the lowest responsible bidder, or the entity that has been awarded the Contract as context requires.

**3. CONTRACT TERM; RENEWAL; EXTENSION:** The term of this Contract shall be determined in accordance with the category that has been identified as applicable to this Contract below:

## [] Term Contract

Initial Contract Term: The Initial Contract Term will be for a period of \_\_\_\_\_\_\_\_. The Initial Contract Term becomes effective on the effective start date listed on the first page of this Contract and the Initial Contract Term ends on the effective end date also shown on the first page of this Contract.

**Renewal Term:** This Contract may be renewed upon the mutual written consent of the Agency, and the Vendor, with approval of the Purchasing Division and the Attorney General's office (Attorney General approval is as to form only). Any request for renewal should be delivered to the Agency and then submitted to the Purchasing Division thirty (30) days prior to the expiration date of the initial contract term or appropriate renewal term. A Contract renewal shall be in accordance with the terms and conditions of the original contract. Unless otherwise specified below, renewal of this Contract is limited to \_\_\_\_\_\_\_\_ successive one (1) year periods or multiple renewal periods of less than one year, provided that the multiple renewal periods do not exceed the total number of months available in all renewal years combined. Automatic renewal of this Contract is prohibited. Renewals must be approved by the Vendor, Agency, Purchasing Division and Attorney General's office (Attorney General approval is as to form only)

**Delivery Order Limitations:** In the event that this contract permits delivery orders, a delivery order may only be issued during the time this Contract is in effect. Any delivery order issued within one year of the expiration of this Contract shall be effective for one year from the date the delivery order is issued. No delivery order may be extended beyond one year after this Contract has expired.

[] **Fixed Period Contract with Renewals:** This Contract becomes effective upon Vendor's receipt of the notice to proceed and part of the Contract more fully described in the attached specifications must be completed within \_\_\_\_\_\_ days. Upon completion of the work covered by the preceding sentence, the vendor agrees that maintenance, monitoring, or warranty services will be provided for \_\_\_\_\_\_ year(s) thereafter.

[] **One-Time Purchase:** The term of this Contract shall run from the issuance of the Award Document until all of the goods contracted for have been delivered, but in no event will this Contract extend for more than one fiscal year.

**4. AUTHORITY TO PROCEED:** Vendor is authorized to begin performance of this contract on the date of encumbrance listed on the front page of the Award Document unless either the box for "Fixed Period Contract" or "Fixed Period Contract with Renewals" has been checked in Section 3 above. If either "Fixed Period Contract" or "Fixed Period Contract with Renewals" has been checked, Vendor must not begin work until it receives a separate notice to proceed from the State. The notice to proceed will then be incorporated into the Contract via change order to memorialize the official date that work commenced.

**5. QUANTITIES:** The quantities required under this Contract shall be determined in accordance with the category that has been identified as applicable to this Contract below.

[] **Open End Contract:** Quantities listed in this Solicitation/Award Document are approximations only, based on estimates supplied by the Agency. It is understood and agreed that the Contract shall cover the quantities actually ordered for delivery during the term of the Contract, whether more or less than the quantities shown.

[] **Service:** The scope of the service to be provided will be more clearly defined in the specifications included herewith.

[] **Combined Service and Goods:** The scope of the service and deliverable goods to be provided will be more clearly defined in the specifications included herewith.

[] **One Time Purchase:** This Contract is for the purchase of a set quantity of goods that are identified in the specifications included herewith. Once those items have been delivered, no additional goods may be procured under this Contract without an appropriate change order approved by the Vendor, Agency, Purchasing Division, and Attorney General's office.

**6. EMERGENCY PURCHASES:** The Purchasing Division Director may authorize the Agency to purchase goods or services in the open market that Vendor would otherwise provide under this Contract if those goods or services are for immediate or expedited delivery in an emergency. Emergencies shall include, but are not limited to, delays in transportation or an unanticipated increase in the volume of work. An emergency purchase in the open market, approved by the Purchasing Division Director, shall not constitute of breach of this Contract and shall not entitle the Vendor to any form of compensation or damages. This provision does not excuse the State from fulfilling its obligations under a One Time Purchase contract.

**7. REQUIRED DOCUMENTS:** All of the items checked in this section must be provided to the Purchasing Division by the Vendor as specified:

[] **BID BOND (Construction Only):** Pursuant to the requirements contained in W. Va. Code § 5-22-1(c), All Vendors submitting a bid on a construction project shall furnish a valid bid bond in the amount of five percent (5%) of the total amount of the bid protecting the State of West Virginia. The bid bond must be submitted with the bid.

[] **PERFORMANCE BOND:** The apparent successful Vendor shall provide a performance bond in the amount of 100% of the contract. The performance bond must be received by the Purchasing Division prior to Contract award.

[] **LABOR/MATERIAL PAYMENT BOND:** The apparent successful Vendor shall provide a labor/material payment bond in the amount of 100% of the Contract value. The labor/material payment bond must be delivered to the Purchasing Division prior to Contract award.

In lieu of the Bid Bond, Performance Bond, and Labor/Material Payment Bond, the Vendor may provide certified checks, cashier's checks, or irrevocable letters of credit. Any certified check, cashier's check, or irrevocable letter of credit provided in lieu of a bond must be of the same amount and delivered on the same schedule as the bond it replaces. A letter of credit submitted in lieu of a performance and labor/material payment bond will only be allowed for projects under \$100,000. Personal or business checks are not acceptable. Notwithstanding the foregoing, West Virginia Code § 5-22-1 (d) mandates that a vendor provide a performance and labor/material payment bond for construction projects. Accordingly, substitutions for the performance and labor/material payment bonds for construction projects is not permitted.

[] **MAINTENANCE BOND:** The apparent successful Vendor shall provide a two (2) year maintenance bond covering the roofing system. The maintenance bond must be issued and delivered to the Purchasing Division prior to Contract award.

[] LICENSE(S) / CERTIFICATIONS / PERMITS: In addition to anything required under the Section of the General Terms and Conditions entitled Licensing, the apparent successful Vendor shall furnish proof of the following licenses, certifications, and/or permits upon request and in a form acceptable to the State. The request may be prior to or after contract award at the State's sole discretion.

[]

[]

[]

[]

The apparent successful Vendor shall also furnish proof of any additional licenses or certifications contained in the specifications regardless of whether or not that requirement is listed above.

**8. INSURANCE:** The apparent successful Vendor shall furnish proof of the insurance identified by a checkmark below and must include the State as an additional insured on each policy prior to Contract award. The insurance coverages identified below must be maintained throughout the life of this contract. Thirty (30) days prior to the expiration of the insurance policies, Vendor shall provide the Agency with proof that the insurance mandated herein has been continued. Vendor must also provide Agency with immediate notice of any changes in its insurance policies, including but not limited to, policy cancelation, policy reduction, or change in insurers. The apparent successful Vendor shall also furnish proof of any additional insurance requirements contained in the specifications prior to Contract award regardless of whether that insurance requirement is listed in this section.

Vendor must maintain:

[] <b>Commercial General Liability Insurance</b> in at least an amount of: occurrence.	per			
[] Automobile Liability Insurance in at least an amount of:	_per occurrence.			
[] <b>Professional/Malpractice/Errors and Omission Insurance</b> in at least an amount of: per occurrence. Notwithstanding the forgoing, Vendor's are not required to list the State as an additional insured for this type of policy.				
[] <b>Commercial Crime and Third Party Fidelity Insurance</b> in an amount of: per occurrence.				
[] Cyber Liability Insurance in an amount of:	per occurrence.			
[] Builders Risk Insurance in an amount equal to 100% of the amount of the Contract.				
[] <b>Pollution Insurance</b> in an amount of: per occurrence.				
[] Aircraft Liability in an amount of: per occurrence.				
[]				

[]

[]

## []

Notwithstanding anything contained in this section to the contrary, the Director of the Purchasing Division reserves the right to waive the requirement that the State be named as an additional insured on one or more of the Vendor's insurance policies if the Director finds that doing so is in the State's best interest.

**9. WORKERS' COMPENSATION INSURANCE:** Vendor shall comply with laws relating to workers compensation, shall maintain workers' compensation insurance when required, and shall furnish proof of workers' compensation insurance upon request.

## 10. [Reserved]

**11. LIQUIDATED DAMAGES:** This clause shall in no way be considered exclusive and shall not limit the State or Agency's right to pursue any other available remedy. Vendor shall pay liquidated damages in the amount specified below or as described in the specifications:

[]\_\_\_\_\_for\_\_\_\_\_.

[] Liquidated Damages Contained in the Specifications.

[] Liquidated Damages Are Not Included in this Contract.

**12. ACCEPTANCE:** Vendor's signature on its bid, or on the certification and signature page, constitutes an offer to the State that cannot be unilaterally withdrawn, signifies that the product or service proposed by vendor meets the mandatory requirements contained in the Solicitation for that product or service, unless otherwise indicated, and signifies acceptance of the terms and conditions contained in the Solicitation unless otherwise indicated.

**13. PRICING:** The pricing set forth herein is firm for the life of the Contract, unless specified elsewhere within this Solicitation/Contract by the State. A Vendor's inclusion of price adjustment provisions in its bid, without an express authorization from the State in the Solicitation to do so, may result in bid disqualification. Notwithstanding the foregoing, Vendor must extend any publicly advertised sale price to the State and invoice at the lower of the contract price or the publicly advertised sale price.

**14. PAYMENT IN ARREARS:** Payments for goods/services will be made in arrears only upon receipt of a proper invoice, detailing the goods/services provided or receipt of the goods/services, whichever is later. Notwithstanding the foregoing, payments for software maintenance, licenses, or subscriptions may be paid annually in advance.

**15. PAYMENT METHODS:** Vendor must accept payment by electronic funds transfer and P-Card. (The State of West Virginia's Purchasing Card program, administered under contract by a banking institution, processes payment for goods and services through state designated credit cards.)

**16. TAXES:** The Vendor shall pay any applicable sales, use, personal property or any other taxes arising out of this Contract and the transactions contemplated thereby. The State of West Virginia is exempt from federal and state taxes and will not pay or reimburse such taxes.

**17. ADDITIONAL FEES:** Vendor is not permitted to charge additional fees or assess additional charges that were not either expressly provided for in the solicitation published by the State of West Virginia, included in the Contract, or included in the unit price or lump sum bid amount that Vendor is required by the solicitation to provide. Including such fees or charges as notes to the solicitation may result in rejection of vendor's bid. Requesting such fees or charges be paid after the contract has been awarded may result in cancellation of the contract.

**18. FUNDING:** This Contract shall continue for the term stated herein, contingent upon funds being appropriated by the Legislature or otherwise being made available. In the event funds are not appropriated or otherwise made available, this Contract becomes void and of no effect beginning on July 1 of the fiscal year for which funding has not been appropriated or otherwise made available. If that occurs, the State may notify the Vendor that an alternative source of funding has been obtained and thereby avoid the automatic termination. Non-appropriation or non-funding shall not be considered an event of default.

**19. CANCELLATION:** The Purchasing Division Director reserves the right to cancel this Contract immediately upon written notice to the vendor if the materials or workmanship supplied do not conform to the specifications contained in the Contract. The Purchasing Division Director may also cancel any purchase or Contract upon 30 days written notice to the Vendor in accordance with West Virginia Code of State Rules § 148-1-5.2.b.

**20. TIME:** Time is of the essence regarding all matters of time and performance in this Contract.

**21. APPLICABLE LAW:** This Contract is governed by and interpreted under West Virginia law without giving effect to its choice of law principles. Any information provided in specification manuals, or any other source, verbal or written, which contradicts or violates the West Virginia Constitution, West Virginia Code, or West Virginia Code of State Rules is void and of no effect.

**22. COMPLIANCE WITH LAWS:** Vendor shall comply with all applicable federal, state, and local laws, regulations and ordinances. By submitting a bid, Vendor acknowledges that it has reviewed, understands, and will comply with all applicable laws, regulations, and ordinances.

**SUBCONTRACTOR COMPLIANCE:** Vendor shall notify all subcontractors providing commodities or services related to this Contract that as subcontractors, they too are required to comply with all applicable laws, regulations, and ordinances. Notification under this provision must occur prior to the performance of any work under the contract by the subcontractor.

**23. ARBITRATION:** Any references made to arbitration contained in this Contract, Vendor's bid, or in any American Institute of Architects documents pertaining to this Contract are hereby deleted, void, and of no effect.

**24. MODIFICATIONS:** This writing is the parties' final expression of intent. Notwithstanding anything contained in this Contract to the contrary no modification of this Contract shall be binding without mutual written consent of the Agency, and the Vendor, with approval of the Purchasing Division and the Attorney General's office (Attorney General approval is as to form only). Any change to existing contracts that adds work or changes contract cost, and were not included in the original contract, must be approved by the Purchasing Division and the Attorney General's Office (as to form) prior to the implementation of the change or commencement of work affected by the change.

**25. WAIVER:** The failure of either party to insist upon a strict performance of any of the terms or provision of this Contract, or to exercise any option, right, or remedy herein contained, shall not be construed as a waiver or a relinquishment for the future of such term, provision, option, right, or remedy, but the same shall continue in full force and effect. Any waiver must be expressly stated in writing and signed by the waiving party.

**26. SUBSEQUENT FORMS:** The terms and conditions contained in this Contract shall supersede any and all subsequent terms and conditions which may appear on any form documents submitted by Vendor to the Agency or Purchasing Division such as price lists, order forms, invoices, sales agreements, or maintenance agreements, and includes internet websites or other electronic documents. Acceptance or use of Vendor's forms does not constitute acceptance of the terms and conditions contained thereon.

**27. ASSIGNMENT:** Neither this Contract nor any monies due, or to become due hereunder, may be assigned by the Vendor without the express written consent of the Agency, the Purchasing Division, the Attorney General's office (as to form only), and any other government agency or office that may be required to approve such assignments.

**28. WARRANTY:** The Vendor expressly warrants that the goods and/or services covered by this Contract will: (a) conform to the specifications, drawings, samples, or other description furnished or specified by the Agency; (b) be merchantable and fit for the purpose intended; and (c) be free from defect in material and workmanship.

**29. STATE EMPLOYEES:** State employees are not permitted to utilize this Contract for personal use and the Vendor is prohibited from permitting or facilitating the same.

**30. PRIVACY, SECURITY, AND CONFIDENTIALITY:** The Vendor agrees that it will not disclose to anyone, directly or indirectly, any such personally identifiable information or other confidential information gained from the Agency, unless the individual who is the subject of the information consents to the disclosure in writing or the disclosure is made pursuant to the Agency's policies, procedures, and rules. Vendor further agrees to comply with the Confidentiality Policies and Information Security Accountability Requirements, set forth in <a href="http://www.state.wv.us/admin/purchase/privacy/default.html">http://www.state.wv.us/admin/purchase/privacy/default.html</a>.

**31. YOUR SUBMISSION IS A PUBLIC DOCUMENT:** Vendor's entire response to the Solicitation and the resulting Contract are public documents. As public documents, they will be disclosed to the public following the bid/proposal opening or award of the contract, as required by the competitive bidding laws of West Virginia Code §§ 5A-3-1 et seq., 5-22-1 et seq., and 5G-1-1 et seq. and the Freedom of Information Act West Virginia Code §§ 29B-1-1 et seq.

# DO NOT SUBMIT MATERIAL YOU CONSIDER TO BE CONFIDENTIAL, A TRADE SECRET, OR OTHERWISE NOT SUBJECT TO PUBLIC DISCLOSURE.

Submission of any bid, proposal, or other document to the Purchasing Division constitutes your explicit consent to the subsequent public disclosure of the bid, proposal, or document. The Purchasing Division will disclose any document labeled "confidential," "proprietary," "trade secret," "private," or labeled with any other claim against public disclosure of the documents, to include any "trade secrets" as defined by West Virginia Code § 47-22-1 et seq. All submissions are subject to public disclosure without notice.

**32. LICENSING:** In accordance with West Virginia Code of State Rules § 148-1-6.1.e, Vendor must be licensed and in good standing in accordance with any and all state and local laws and requirements by any state or local agency of West Virginia, including, but not limited to, the West Virginia Secretary of State's Office, the West Virginia Tax Department, West Virginia Insurance Commission, or any other state agency or political subdivision. Obligations related to political subdivisions may include, but are not limited to, business licensing, business and occupation taxes, inspection compliance, permitting, etc. Upon request, the Vendor must provide all necessary releases to obtain information to enable the Purchasing Division Director or the Agency to verify that the Vendor is licensed and in good standing with the above entities.

**SUBCONTRACTOR COMPLIANCE:** Vendor shall notify all subcontractors providing commodities or services related to this Contract that as subcontractors, they too are required to be licensed, in good standing, and up-to-date on all state and local obligations as described in this section. Obligations related to political subdivisions may include, but are not limited to, business licensing, business and occupation taxes, inspection compliance, permitting, etc. Notification under this provision must occur prior to the performance of any work under the contract by the subcontractor.

**33. ANTITRUST:** In submitting a bid to, signing a contract with, or accepting a Award Document from any agency of the State of West Virginia, the Vendor agrees to convey, sell, assign, or transfer to the State of West Virginia all rights, title, and interest in and to all causes of action it may now or hereafter acquire under the antitrust laws of the United States and the State of West Virginia for price fixing and/or unreasonable restraints of trade relating to the particular commodities or services purchased or acquired by the State of West Virginia. Such assignment shall be made and become effective at the time the purchasing agency tenders the initial payment to Vendor.

**34. VENDOR CERTIFICATIONS:** By signing its bid or entering into this Contract, Vendor certifies (1) that its bid or offer was made without prior understanding, agreement, or connection with any corporation, firm, limited liability company, partnership, person or entity submitting a bid or offer for the same material, supplies, equipment or services; (2) that its bid or offer is in all respects fair and without collusion or fraud; (3) that this Contract is accepted or entered into without any prior understanding, agreement, or connection to any other entity that could be considered a violation of law; and (4) that it has reviewed this Solicitation in its entirety; understands the requirements, terms and conditions, and other information contained herein.

Vendor's signature on its bid or offer also affirms that neither it nor its representatives have any interest, nor shall acquire any interest, direct or indirect, which would compromise the performance of its services hereunder. Any such interests shall be promptly presented in detail to the Agency. The individual signing this bid or offer on behalf of Vendor certifies that he or she is authorized by the Vendor to execute this bid or offer or any documents related thereto on Vendor's behalf; that he or she is authorized to bind the Vendor in a contractual relationship; and that, to the best of his or her knowledge, the Vendor has properly registered with any State agency that may require registration.

**35. VENDOR RELATIONSHIP:** The relationship of the Vendor to the State shall be that of an independent contractor and no principal-agent relationship or employer-employee relationship is contemplated or created by this Contract. The Vendor as an independent contractor is solely liable for the acts and omissions of its employees and agents. Vendor shall be responsible for selecting, supervising, and compensating any and all individuals employed pursuant to the terms of this Solicitation and resulting contract. Neither the Vendor, nor any employees or subcontractors of the Vendor, shall be deemed to be employees of the State for any purpose whatsoever. Vendor shall be exclusively responsible for payment of employees and contractors for all wages and salaries, taxes, withholding payments, penalties, fees, fringe benefits, professional liability insurance premiums, contributions to insurance and pension, or other deferred compensation plans, including but not limited to, Workers' Compensation and Social Security obligations, licensing fees, etc. and the filing of all necessary documents, forms, and returns pertinent to all of the foregoing.

Vendor shall hold harmless the State, and shall provide the State and Agency with a defense against any and all claims including, but not limited to, the foregoing payments, withholdings, contributions, taxes, Social Security taxes, and employer income tax returns.

**36. INDEMNIFICATION:** The Vendor agrees to indemnify, defend, and hold harmless the State and the Agency, their officers, and employees from and against: (1) Any claims or losses for services rendered by any subcontractor, person, or firm performing or supplying services, materials, or supplies in connection with the performance of the Contract; (2) Any claims or losses resulting to any person or entity injured or damaged by the Vendor, its officers, employees, or subcontractors by the publication, translation, reproduction, delivery, performance, use, or disposition of any data used under the Contract in a manner not authorized by the Contract, or by Federal or State statutes or regulations; and (3) Any failure of the Vendor, its officers, employees, or subcontractors to observe State and Federal laws including, but not limited to, labor and wage and hour laws.

**37. PURCHASING AFFIDAVIT:** In accordance with West Virginia Code §§ 5A-3-10a and 5-22-1(i), the State is prohibited from awarding a contract to any bidder that owes a debt to the State or a political subdivision of the State, Vendors are required to sign, notarize, and submit the Purchasing Affidavit to the Purchasing Division affirming under oath that it is not in default on any monetary obligation owed to the state or a political subdivision of the state.

**38. CONFLICT OF INTEREST:** Vendor, its officers or members or employees, shall not presently have or acquire an interest, direct or indirect, which would conflict with or compromise the performance of its obligations hereunder. Vendor shall periodically inquire of its officers, members and employees to ensure that a conflict of interest does not arise. Any conflict of interest discovered shall be promptly presented in detail to the Agency.

**39. REPORTS:** Vendor shall provide the Agency and/or the Purchasing Division with the following reports identified by a checked box below:

[] Such reports as the Agency and/or the Purchasing Division may request. Requested reports may include, but are not limited to, quantities purchased, agencies utilizing the contract, total contract expenditures by agency, etc.

[] Quarterly reports detailing the total quantity of purchases in units and dollars, along with a listing of purchases by agency. Quarterly reports should be delivered to the Purchasing Division via email at <u>purchasing.division@wv.gov.</u>

**40. BACKGROUND CHECK:** In accordance with W. Va. Code § 15-2D-3, the State reserves the right to prohibit a service provider's employees from accessing sensitive or critical information or to be present at the Capitol complex based upon results addressed from a criminal background check. Service providers should contact the West Virginia Division of Protective Services by phone at (304) 558-9911 for more information.

**41. PREFERENCE FOR USE OF DOMESTIC STEEL PRODUCTS:** Except when authorized by the Director of the Purchasing Division pursuant to W. Va. Code § 5A-3-56, no contractor may use or supply steel products for a State Contract Project other than those steel products made in the United States. A contractor who uses steel products in violation of this section may be subject to civil penalties pursuant to W. Va. Code § 5A-3-56. As used in this section:

- a. "State Contract Project" means any erection or construction of, or any addition to, alteration of or other improvement to any building or structure, including, but not limited to, roads or highways, or the installation of any heating or cooling or ventilating plants or other equipment, or the supply of and materials for such projects, pursuant to a contract with the State of West Virginia for which bids were solicited on or after June 6, 2001.
- b. "Steel Products" means products rolled, formed, shaped, drawn, extruded, forged, cast, fabricated or otherwise similarly processed, or processed by a combination of two or more or such operations, from steel made by the open heath, basic oxygen, electric furnace, Bessemer or other steel making process.
- c. The Purchasing Division Director may, in writing, authorize the use of foreign steel products if:

- The cost for each contract item used does not exceed one tenth of one percent (.1%) of the total contract cost or two thousand five hundred dollars (\$2,500.00), whichever is greater. For the purposes of this section, the cost is the value of the steel product as delivered to the project; or
- 2. The Director of the Purchasing Division determines that specified steel materials are not produced in the United States in sufficient quantity or otherwise are not reasonably available to meet contract requirements.

# 42. PREFERENCE FOR USE OF DOMESTIC ALUMINUM, GLASS, AND STEEL: In

Accordance with W. Va. Code § 5-19-1 et seq., and W. Va. CSR § 148-10-1 et seq., for every contract or subcontract, subject to the limitations contained herein, for the construction, reconstruction, alteration, repair, improvement or maintenance of public works or for the purchase of any item of machinery or equipment to be used at sites of public works, only domestic aluminum, glass or steel products shall be supplied unless the spending officer determines, in writing, after the receipt of offers or bids, (1) that the cost of domestic aluminum, glass or steel products is unreasonable or inconsistent with the public interest of the State of West Virginia, (2) that domestic aluminum, glass or steel products are not produced in sufficient quantities to meet the contract requirements, or (3) the available domestic aluminum, glass, or steel do not meet the contract specifications. This provision only applies to public works contracts that require more than ten thousand pounds of steel products.

The cost of domestic aluminum, glass, or steel products may be unreasonable if the cost is more than twenty percent (20%) of the bid or offered price for foreign made aluminum, glass, or steel products. If the domestic aluminum, glass or steel products to be supplied or produced in a "substantial labor surplus area", as defined by the United States Department of Labor, the cost of domestic aluminum, glass, or steel products may be unreasonable if the cost is more than thirty percent (30%) of the bid or offered price for foreign made aluminum, glass, or steel products. This preference shall be applied to an item of machinery or equipment, as indicated above, when the item is a single unit of equipment or machinery manufactured primarily of aluminum, glass or steel, is part of a public works contract and has the sole purpose or of being a permanent part of a single public works project. This provision does not apply to equipment or machinery purchased by a spending unit for use by that spending unit and not as part of a single public works project.

All bids and offers including domestic aluminum, glass or steel products that exceed bid or offer prices including foreign aluminum, glass or steel products after application of the preferences provided in this provision may be reduced to a price equal to or lower than the lowest bid or offer price for foreign aluminum, glass or steel products plus the applicable preference. If the reduced bid or offer prices are made in writing and supersede the prior bid or offer prices, all bids or offers, including the reduced bid or offer prices, will be reevaluated in accordance with this rule.

**43. INTERESTED PARTY SUPPLEMENTAL DISCLOSURE:** W. Va. Code § 6D-1-2 requires that for contracts with an actual or estimated value of at least \$1 million, the vendor must submit to the Agency a supplemental disclosure of interested parties reflecting any new or differing interested parties to the contract, which were not included in the original pre-award interested party disclosure, within 30 days following the completion or termination of the contract. A copy of that form is included with this solicitation or can be obtained from the WV Ethics Commission. This requirement does not apply to publicly traded companies listed on a national or international stock exchange. A more detailed definition of interested parties can be obtained from the form referenced above.

**44. PROHIBITION AGAINST USED OR REFURBISHED:** Unless expressly permitted in the solicitation published by the State, Vendor must provide new, unused commodities, and is prohibited from supplying used or refurbished commodities, in fulfilling its responsibilities under this Contract.

**45. VOID CONTRACT CLAUSES** – This Contract is subject to the provisions of West Virginia Code § 5A-3-62, which automatically voids certain contract clauses that violate State law.

## ADDITIONAL TERMS AND CONDITIONS (Architectural and Engineering Contracts Only)

**1. PLAN AND DRAWING DISTRIBUTION:** All plans and drawings must be completed and available for distribution at least five business days prior to a scheduled pre-bid meeting for the construction or other work related to the plans and drawings.

2. PROJECT ADDENDA REQUIREMENTS: The Architect/Engineer and/or Agency shall be required to abide by the following schedule in issuing construction project addenda. The Architect/Engineer shall prepare any addendum materials for which it is responsible, and a list of all vendors that have obtained drawings and specifications for the project. The Architect/Engineer shall then send a copy of the addendum materials and the list of vendors to the State Agency for which the contract is issued to allow the Agency to make any necessary modifications. The addendum and list shall then be forwarded to the Purchasing Division buyer by the Agency. The Purchasing Division buyer shall send the addendum to all interested vendors and, if necessary, extend the bid opening date. Any addendum should be received by the Purchasing Division at least fourteen (14) days prior to the bid opening date.

**3. PRE-BID MEETING RESPONSIBILITIES:** The Architect/Engineer shall be available to attend any pre-bid meeting for the construction or other work resulting from the plans, drawings, or specifications prepared by the Architect/Engineer.

**4. AIA DOCUMENTS:** All construction contracts that will be completed in conjunction with architectural services procured under Chapter 5G of the West Virginia Code will be governed by the attached AIA documents, as amended by the Supplementary Conditions for the State of West Virginia, in addition to the terms and conditions contained herein. The terms and conditions of this document shall prevail over anything contained in the AIA Documents or the Supplementary Conditions.

**5. GREEN BUILDINGS MINIMUM ENERGY STANDARDS:** In accordance with West Virginia Code § 22-29-4, all new building construction projects of public agencies that have not entered the schematic design phase prior to July 1, 2012, or any building construction project receiving state grant funds and appropriations, including public schools, that have not entered the schematic design phase prior to July1, 2012, shall be designed and constructed complying with the ICC International Energy Conservation Code, adopted by the State Fire Commission, and the ANSI/ASHRAE/IESNA Standard 90.1-2007: Provided, That if any construction project has a commitment of federal funds to pay for a portion of such project, this provision shall only apply to the extent such standards are consistent with the federal standards.

**DESIGNATED CONTACT:** Vendor appoints the individual identified in this Section as the Contract Administrator and the initial point of contact for matters relating to this Contract.

(Name, Title)

(Printed Name and Title)

(Address)

(Phone Number) / (Fax Number)

(email address)

**CERTIFICATION AND SIGNATURE:** By signing below, or submitting documentation through wvOASIS, I certify that: I have reviewed this Solicitation in its entirety; that I understand the requirements, terms and conditions, and other information contained herein; that this bid, offer or proposal constitutes an offer to the State that cannot be unilaterally withdrawn; that the product or service proposed meets the mandatory requirements contained in the Solicitation for that product or service, unless otherwise stated herein; that the Vendor accepts the terms and conditions contained in the Solicitation, unless otherwise stated herein; that I am submitting this bid, offer or proposal for review and consideration; that I am authorized by the vendor to execute and submit this bid, offer, or proposal, or any documents related thereto on vendor's behalf; that I am authorized to bind the vendor in a contractual relationship; and that to the best of my knowledge, the vendor has properly registered with any State agency that may require registration.

By signing below, I further certify that I understand this Contract is subject to the provisions of West Virginia Code § 5A-3-62, which automatically voids certain contract clauses that violate State law.

(Company)

(Authorized Signature) (Representative Name, Title)

(Printed Name and Title of Authorized Representative)

(Date)

(Phone Number) (Fax Number)

# ADDENDUM ACKNOWLEDGEMENT FORM SOLICITATION NO.:

Instructions: Please acknowledge receipt of all addenda issued with this solicitation by completing this addendum acknowledgment form. Check the box next to each addendum received and sign below. Failure to acknowledge addenda may result in bid disqualification.

Acknowledgment: I hereby acknowledge receipt of the following addenda and have made the necessary revisions to my proposal, plans and/or specification, etc.

Addendum Numbers Received: (Check the box next to each addendum received)

[] Addendum No. 1	[] Addendum No. 6
[] Addendum No. 2	[] Addendum No. 7
[] Addendum No. 3	[] Addendum No. 8
[] Addendum No. 4	[] Addendum No. 9
[] Addendum No. 5	[] Addendum No. 10

I understand that failure to confirm the receipt of addenda may be cause for rejection of this bid. I further understand that any verbal representation made or assumed to be made during any oral discussion held between Vendor's representatives and any state personnel is not binding. Only the information issued in writing and added to the specifications by an official addendum is binding.

Company

Authorized Signature

Date

NOTE: This addendum acknowledgement should be submitted with the bid to expedite document processing.

PROJECT NAME Carbondale (Hill) Portals Pha	se II	DATE (DAY, MONT 4/14/2022		60999
1. FIRM NAME GAI Consultants, Inc.		2. HOME OFFICE 385 E. Water Homestead, P.	front Drive Ge	RMER FIRM NAME eneral Analytics, Inc.
4. HOME OFFICE TELEPHONE 412.476.2000	5. ESTABI 1958	ISHED (YEAR)	5. TYPE OWNERSHIP Individual <u>X</u> Corporation Partnership Joint-Venture	
500 Lee Street, Suite 700; Charleston, WV: 10; Bridge . NAMES OF PRINCIPAL OFFICER	Charlesto eport, WV: S OR MEMBE	on, West Virginia 10; Pittsburgh, RS OF FIRM	8a. NAME, TITLE, & TELEPHONE	RSONNEL EACH OFFICE Gandee NUMBER - OTHER PRINCIPALS
Anthony Morrocco, Presiden Gary DeJidas, CEO: 321.319 D. PERSONNEL BY DISCIPLINE		.5197	Stephen Gould, Executive VP/A Karl Palvisak, Sr. VP / Treas	Asst Secretary: 412.399.5192 surer / Secretary: 321.319.3021
<ul> <li>ADMINISTRATIVE</li> <li>ARCHITECTS</li> <li>BIOLOGIST</li> <li>CADD OPERATORS</li> <li>CHEMICAL ENGINEERS</li> <li>CONSTRUCTION INSPECTORS</li> <li>DESIGNERS DRAFTSMEN</li> </ul>	44 ENVIRO 5 ESTIMA 11 GEOLOG	ISTS IICAL ENGINEERS NMENTALISTS TORS GISTS IANS	<ul> <li>13 LANDSCAPE ARCHITECTS</li> <li>8 MECHANICAL ENGINEERS</li> <li>2 MINING ENGINEERS</li> <li>0 PHOTOGRAMMETRISTS</li> <li>14 PLANNERS: URBAN/REGION</li> <li>0 SANITARY ENGINEERS</li> <li>10 SOILS ENGINEERS</li> <li>5 SPEC WRITERS</li> </ul>	17 STRUCTURAL ENGINEERS 10 SURVEYORS 18 TRAFFIC ENGINEERS 227 OTHER NAL 716 TOTAL PERSONNEL
TOTAL NUMBER OF WV REGI *RPEs other than Civil supervise and perform t Since 1984, GAI has complete Straley, out of our Charlest	and Mining his type c d more tha on Office,	must provide su f work. n 140 projects f has worked on 9	ERS IN PRIMARY OFFICE: <u>4</u> pporting documentation that qu or the WVDEP-AML&R. GAI's prop 6 of these projects, and has m	oosed Project Advisor, Charles
has worked on over 25 reclam monitoring subsurface explor	ation proj ation dril onstructio	ects for the WVD ling, and final n meetings with	EP-DLR-AML, where he was respo design drawings, technical spe	ensible for site reconnaissance, accifications, cost estimates, and erently the Project Manager for t

11. OUTSIDE KEY CONSULTANTS/SUB	-CONSULTANTS ANTICIPATED TO BE USED. Attach "	AML Consultant Qualification Questionnaire".
NAME AND ADDRESS: NONE	SPECIALTY:	WORKED WITH BEFORE
		Yes
		No
NAME AND ADDRESS:	SPECIALTY:	WORKED WITH BEFORE
		Yes
		No
NAME AND ADDRESS:	SPECIALTY:	WORKED WITH BEFORE
		Yes
		No
NAME AND ADDRESS:	SPECIALTY:	WORKED WITH BEFORE
		Yes
		No
NAME AND ADDRESS:	SPECIALTY:	WORKED WITH BEFORE
		Yes
		No
NAME AND ADDRESS:	SPECIALTY:	WORKED WITH BEFORE
		Yes
		No
NAME AND ADDRESS:	SPECIALTY:	WORKED WITH BEFORE
		Yes
		No
NAME AND ADDRESS:	SPECIALTY:	WORKED WITH BEFORE
		Yes
		No
NAME AND ADDRESS:	SPECIALTY:	WORKED WITH BEFORE
		Yes
		No

- 12. A. Is your firm's personnel experienced in Abandoned Mine Lands Remediation/Mine Reclamation Engineering?
  - YES Description and Number of Projects: GAI has completed 144 projects for the WVDEP-AML&R over the past 37 years. GAI has completed over 175 projects for all AML Programs (WV, PA, VA, MD, and Office of Surface Mining). These projects include remediation design of abandoned refuse piles, landslides, abandoned portals, demolition of facilities, design of drainage control structures, mine fires, subsidence issues, highwalls, acid mine drainage, and revegetation plans.
  - B. Is your firm experienced in Soil Analysis?
  - YES Description and Number of Projects: GAI has completed over 250 projects that required soil analysis for revegetation plans, acid base counts, foundation stability analysis, engineering properties, etc. Most of the 140+ WVDEP-AML&R projects required some type of soil analysis. GAI has completed analysis both inhouse and with subconsultants, depending on requirements.
  - C. Is your firm experienced in hydrology and hydraulics?
  - YES Description and Number of Projects: GAI has completed over 300 projects which involve hydrology and hydraulics, including projects that were mining related. Most of the 140+ WVDEP-AML&R projects required hydrologic and hydraulic evaluations and design for drainage control structures, mine hydraulic level, mainstream event, water transmission, and sediment control. GAI is also experienced and trained in natural stream restoration and wetland mitigation
  - YES Description and Number of Projects: GAI has produced contour mapping on most of our 175+ projects completed for AML Programs. We subcontract our aerial photography, if it is not already available.
  - E. Is your firm experienced in domestic waterline design? (Include any experience your firm has in evaluation of aquifer degradation as a result of mining.)
  - YES Description and Number of Projects: GAI has completed over 100 projects involving domestic waterline design, of which, 44 were for the WVDEP-AML&R program. This has included aquifer degradation evaluation and waterline design, Public Service District interaction, PSC requirements, and Health Department permits, to include field surveys, field inspection, and public hearings and meetings. Aquifer degradation and waterline design were the primary components of these projects.
  - F. Is your firm experienced in Acid Mine Drainage Evaluation and Abatement Design?
  - YES Description and Number of Projects: GAI has completed approximately 130 Acid Mine Drainage (AMD) evaluations and abatement designs, of which 27 were for the WVDEP-AML&R program. Additionally, AMD was a consideration on most of the 140+ WVDEP-AML&R projects that GAI has worked on, which have included grouting programs, SAP installations, and innovative abatement design.

<ol> <li>PERSONAL HISTORY STATEMENT OF PR data but keep to essentials)</li> </ol>	INCIPALS AND ASSOCIATES <b>RESPO</b>	NSIBLE FOR AML PROJECT DESIGN	(Furnish complete	
NAME & TITLE (Last, First, Middle Int.)		YEARS OF EXPERIENCE		
Gandee, Jason, G. Project Manager	YEARS OF AML DESIGN EXPERIENCE: 11	YEARS OF AML RELATED DESIGN EXPERIENCE: 14	YEARS OF DOMESTIC WATERLINE DESIGN EXPERIENCE: 3	
Brief Explanation of Responsibilitie Mr. Gandee is GAI's proposed Project Charleston, WV Office, and will be r His main activities will include dev activities are completed on budget a completion; providing guidance and c Mr. Gandee has experience working or	Manager for the Blue Knob Co responsible for day-to-day pro relopment of detailed stop-by- and on time; reviewing work pr direction to Project staff; as	ject activities and guidance step Project work plans to en oduct at intermediate points well as assisting with engin	of the GAI Project Team. sure that Project and at Project	
EDUCATION (Degree, Year, Specializat BS, 2007, Civil Engineering Technolo		f Technology		
MEMBERSHIP IN PROFESSIONAL ORGANIZAT American Society of Civil Engineers Geo-Institute		REGISTRATION (Type, Year, St	ate)	
<ol> <li>PERSONAL HISTORY STATEMENT OF PR data but keep to essentials)</li> </ol>	INCIPALS AND ASSOCIATES <b>RESPO</b>	NSIBLE FOR AML PROJECT DESIGN	(Furnish complete	
NAME & TITLE (Last, First, Middle Int.)		YEARS OF EXPERIENCE		
Straley, Charles, F. Project Advisor	YEARS OF AML DESIGN EXPERIENCE: 35	YEARS OF AML RELATED DESIGN EXPERIENCE: 37	YEARS OF DOMESTIC WATERLINE DESIGN EXPERIENCE: 37	
Brief Explanation of Responsibilitie	25			
Mr. Straley is GAI's proposed Project services for over 95 AML projects for geotechnical engineering, subsurface foundation and embankment design, sl studies, and material construction s	or the WVDEP-AML&R. Mr. Strale e investigation, mining, soil op stability and landslide en	y will provide his expertise and rock mechanics, subsidenc	in the areas of e exploration,	
EDUCATION (Degree, Year, Specializat MS, 1988, Geotechnical Engineering, BS, 1986, Civil Engineering, Univers	University of Akron			
MEMBERSHIP IN PROFESSIONAL ORGANIZAT Contractor's Association of West Vir		REGISTRATION (Type, Year, St Professional Engineer (PE): 1996-KY; 2007-IN Professional Land Surveyor (	1993-WV; 1995-OH;	

<ol> <li>PERSONAL HISTORY STATEMENT OF PR data but keep to essentials)</li> </ol>	INCIPALS AND ASSOCIATES <b>RESPO</b>	NSIBLE FOR AML PROJECT DESIGN	(Furnish complete
NAME & TITLE (Last, First, Middle Int.)		YEARS OF EXPERIENCE	
Splitstone, Donald, E. Lead Geotechnical Engineer	YEARS OF AML DESIGN EXPERIENCE: 23	YEARS OF AML RELATED DESIGN EXPERIENCE: 16	YEARS OF DOMESTIC WATERLINE DESIGN EXPERIENCE: 0
Brief Explanation of Responsibilitie Mr. Splitstone is GAI's proposed Lea area. He is an Engineering Manager i of geotechnical projects for transpo of engineering experience developing specifications for various design pr preparation for a multitude of proje retaining walls and support of excav pavement.	d Geotechnical Engineer for t n GAI's Geotechnical Engineer rtation, transit, railroad, g geotechnical investigations, ojects. Mr. Splitstone has be cts including shallow and dee ation (SOE), embankment and c	ing Group who specializes in overnment, and private client treatment schemes, details, en involved in analysis, desi p (driven and drilled) founda	design and construction s. He has over 23 years plans, and gn, and report tions, various types of
EDUCATION (Degree, Year, Specializat Graduate Studies, Geotechnical Engin BS, 1998, Civil and Environmental En BS, 1996, Engineering Physics, Miami	eering, 1998-2002, University gineering, University of Pitt		
MEMBERSHIP IN PROFESSIONAL ORGANIZAT American Society of Civil Engineers Geo-Institute		REGISTRATION (Type, Year, Sta Professional Engineer (PE): 2 2015-OH; 2020-FL	
<ol> <li>PERSONAL HISTORY STATEMENT OF PR data but keep to essentials)</li> </ol>	INCIPALS AND ASSOCIATES <b>RESPO</b>	NSIBLE FOR AML PROJECT DESIGN	(Furnish complete
NAME & TITLE (Last, First, Middle Int.)		YEARS OF EXPERIENCE	
Fisher, Shane, A. Lead Civil Engineer	YEARS OF AML DESIGN EXPERIENCE: 1	YEARS OF AML RELATED DESIGN EXPERIENCE: 16	YEARS OF DOMESTIC WATERLINE DESIGN EXPERIENCE: 3
Brief Explanation of Responsibilitie	S		
Mr. Fisher is GAI's proposed Lead Ci oversee the civil engineering aspect drawings, technical specifications, roadways, drainage systems, sanitary also manages erosion and sediment co	s of this Project and will be calculations, and cost estima and industrial water and was	responsible for the preparat tes. Mr. Fisher specializes i tewater systems, and environm	ion of construction n civil engineering,
EDUCATION (Degree, Year, Specializat BS, 2005, Civil Engineering Technolo			
MEMBERSHIP IN PROFESSIONAL ORGANIZAT American Society of Civil Engineers President; American Society of Highw	(ASCE), WV Northern Branch -	REGISTRATION (Type, Year, Sta Professional Engineer (PE): 2 2017- NC; 2018-MD	

<ol> <li>PERSONAL HISTORY STATEMENT OF PR data but keep to essentials)</li> </ol>	INCIPALS AND ASSOCIATES <b>RESPO</b>	NSIBLE FOR AML PROJECT DESIGN	(Furnish complete
NAME & TITLE (Last, First, Middle Int.)		YEARS OF EXPERIENCE	
Sciulli, A., Edward Lead Geologist	YEARS OF AML DESIGN EXPERIENCE: 35	YEARS OF AML RELATED DESIGN EXPERIENCE: 16	YEARS OF DOMESTIC WATERLINE DESIGN EXPERIENCE: 0
Brief Explanation of Responsibilitie	S		
Mr. Sciulli is GAI's proposed Lead G Senior Hydrogeology Manager with GAI scale remedial and site investigatio experience in conducting watershed a restoration planning. He is highly e testing, contaminant fate and transp safety. Mr. Sciulli also conducts Ph implementing site investigations.	who has over 35 years of expons, feasibility studies, and essessments related to former experienced conducting soil and port valuations, hazardous and	erience specializing in manage geophysical surveys. His dive mining activities and abandon d groundwater evaluation, rem solid waste regulation, and	ging small and large- erse skill set includes ned mine land/watershed mediation, aquifer environmental health and
EDUCATION (Degree, Year, Specializat BS, 1996, Geosciences, Pennsylvania			
MEMBERSHIP IN PROFESSIONAL ORGANIZAT National Groundwater Association Environmental and Engineering Geophy		REGISTRATION (Type, Year, St Professional Geologist (PG): Project Management Professio	1994-PA; 2018-NY
13. PERSONAL HISTORY STATEMENT OF PR data but keep to essentials)	INCIPALS AND ASSOCIATES RESPO	NSIBLE FOR AML PROJECT DESIGN	(Furnish complete
NAME & TITLE (Last, First, Middle Int.)		YEARS OF EXPERIENCE	
Berkes, Mary Beth Stream Restoration Design Lead/Civil Engineering Support	YEARS OF AML DESIGN EXPERIENCE: 0	YEARS OF AML RELATED DESIGN EXPERIENCE: 13	YEARS OF DOMESTIC WATERLINE DESIGN EXPERIENCE: 0
Brief Explanation of Responsibilitie	S		
Ms. Berkes is GAI's proposed Stream area. She is an Assistant Civil Tech restoration design, hydrologic and h design of hydraulic structures. She and hydraulic permitting and procedu HMS, Hydraflow Hydrographs, DamSites the Year by the Society of American	nical Leader with GAI and has ydraulic analyses, inundation has completed training on Nat res, and advanced HEC-RAS sco , PondPack, StormCAD, and Aut	over 14 years of experience studies and investigations, ural Channel (Rosgen Levels I ur analyses. She is proficier	specializing in stream coastal engineering, and through IV), hydrologic t in HEC-RAS, HY-8, HEC-
EDUCATION (Degree, Year, Specializat MS, 2010, Civil Engineering, Oregon BS, 2008, Civil Engineering, Univers	State University		
MEMBERSHIP IN PROFESSIONAL ORGANIZAT Society of American Military Enginee Women's Energy Network (WEN)		REGISTRATION (Type, Year, St Professional Engineer (PE): 2019-KY; 2019-OH; 2014-PA; 2	2015-WV; 2021-IN;

13. PERSONAL HISTORY STATEMENT OF PR data but keep to essentials)	INCIPALS AND ASSOCIATES RESPO	NSIBLE FOR AML PROJECT DESIGN	(Furnish complete
NAME & TITLE (Last, First, Middle Int.)		YEARS OF EXPERIENCE	
Frech, Kerry, L. Lead Hydrologic and Hydraulic Engineer	YEARS OF AML DESIGN EXPERIENCE: 18	YEARS OF AML RELATED DESIGN EXPERIENCE: 42	YEARS OF DOMESTIC WATERLINE DESIGN EXPERIENCE: 3
Brief Explanation of Responsibilitie	S		•
Mr. Frech is GAI's proposed Lead Hyd this area, including but not limited systems. He specializes in applying Frech's experience ranges from plann documents. He has also prepared nume	to stormwater management, wa hydraulic principles to the d ing and feasibility-level stu	ter quality analyses, and mod evelopment of water and land- dies to design and the prepar	eling of drainage related resources. Mr. ation of construction
EDUCATION (Degree, Year, Specializat MEng, 1978, Environmental Engineerin BS, 1977, Civil Engineering, Cornell	g, Cornell University		
MEMBERSHIP IN PROFESSIONAL ORGANIZAT	IONS	REGISTRATION (Type, Year, St	ate)
American Society of Civil Engineers		Professional Engineer (PE),	
13. PERSONAL HISTORY STATEMENT OF PR data but keep to essentials)	INCIPALS AND ASSOCIATES <b>RESPO</b>	NSIBLE FOR AML PROJECT DESIGN	(Furnish complete
NAME & TITLE (Last, First, Middle Int.)		YEARS OF EXPERIENCE	
States, Joseph, C. Lead Structural Engineer	YEARS OF AML DESIGN EXPERIENCE: 4	YEARS OF AML RELATED DESIGN EXPERIENCE: 12	YEARS OF DOMESTIC WATERLINE DESIGN EXPERIENCE: 0
Brief Explanation of Responsibilitie	S		
Mr. States is GAI's proposed Lead St specializes in structural engineerin structural rehabilitation. His exper support, concrete mat foundations, c and rehabilitation projects, transmi the Cresson Water Treatment Facility of Environmental Protection.	g and design of steel and con ience includes complex steel larifiers and other environme ssion line and substation str	crete structures, structural framing systems, mechanical a ntal concrete structures, par uctures. Mr. States designed	assessments, and nd electrical equipment king garage assessment structural elements of
EDUCATION (Degree, Year, Specializat MS, 2009, Structural Engineering, Le BS, 2009 Civil and Environmental Eng	high University	versity	
MEMBERSHIP IN PROFESSIONAL ORGANIZAT American Institute of Steel Construc		REGISTRATION (Type, Year, St. Professional Engineer (PE), 2015-PA	

13. PERSONAL HISTORY STATEMENT OF PR data but keep to essentials)	INCIPALS AND ASSOCIATES RESPO	NSIBLE FOR AML PROJECT DESIGN	(Furnish complete	
NAME & TITLE (Last, First, Middle Int.)		YEARS OF EXPERIENCE		
Cook, Charles, A. Lead Environmental Specialist	YEARS OF AML DESIGN EXPERIENCE:	YEARS OF AML RELATED DESIGN EXPERIENCE: 15	YEARS OF DOMESTIC WATERLINE DESIGN EXPERIENCE: 0	
Brief Explanation of Responsibilitie Mr. Cook is GAI's proposed Lead Envi He will provide environmental servic delineations, benthic studies, wetla restoration. Mr. Cook specializes in delineations, jurisdictional stream	ronmental Specialist for this es related to natural resourc nd restoration or mitigation, environmental and biological	es, including but not limited endangered species, revegeta surveys and field assessment	to wetland tion, and stream s, including wetland	
herpetology studies and threatened a federal regulations, including Secti (Endangered Species Act).	nd endangered species surveys on 401 and 404 permitting pro	. He is familiar with current	West Virginia and	
EDUCATION (Degree, Year, Specializat BS, 2006, Biology, West Virginia Sta				
MEMBERSHIP IN PROFESSIONAL ORGANIZAT American Society of Civil Engineers		REGISTRATION (Type, Year, Sta Approved WVDNR Surveyor for D Wetland Delineation Training	Running Buffalo Clover;	
<ol> <li>PERSONAL HISTORY STATEMENT OF PR data but keep to essentials)</li> </ol>	INCIPALS AND ASSOCIATES RESPO	NSIBLE FOR AML PROJECT DESIGN	(Furnish complete	
NAME & TITLE (Last, First, Middle Int.)		YEARS OF EXPERIENCE		
Queen, Terry, W. Lead Construction Technician	YEARS OF AML DESIGN EXPERIENCE:	YEARS OF AML RELATED DESIGN EXPERIENCE: 27	YEARS OF DOMESTIC WATERLINE DESIGN EXPERIENCE: 0	
Brief Explanation of Responsibilitie	S		l	
Mr. Queen is GAI's proposed Lead Con He will provide construction monitor collecting field data, including but verification of mapping. Mr. Queen s detailing, and pre-mining and pre-bl mine reclamation sites, mining permi	ing and construction administ not limited to water samples pecializes in construction mo ast surveys. His experience i	ration services, and will be , soil borrow samples, refuse nitoring, drafting for site p	responsible for samples, and lanning, earthwork	
EDUCATION (Degree, Year, Specializat AD, 1992, Drafting and Design, West		ogy		
MEMBERSHIP IN PROFESSIONAL ORGANIZAT	IONS	REGISTRATION (Type, Year, Sta WVDOH Portland Cement Concre Compaction Inspector; ACI Ce Geosynthetic Materials and Co Inspector	te Inspector; WVDOH rtified; Certified CQA	

NAME & TITLE (Last, First, Middle Int.)		YEARS OF EXPERIENCE		
Jeremy Slodowick Lead Designer	YEARS OF AML DESIGN EXPERIENCE: YEARS OF AML RELATED DESIGN 5 EXPERIENCE: 18		YEARS OF DOMESTIC WATERLINE DESIGN EXPERIENCE: 5	
Brief Explanation of Responsibilitie	ès			
project details. Mr. Slodowick spect documents, as-built drawings, master surveys, design site layout and grad estimates, specifications, construct	r plans, surveys and permit ap ding, and create construction zion phasing and schedules, an	plications. Mr. Slodowick us plans, sections, and details	es CAD software to create . He also develops cost	
EDUCATION (Degree Vear Specializat	cion)			
EDUCATION (Degree, Year, Specializat AD, 2003, Drafting and Design, ITT 5	Technical Institute			

14.	PROVIDE	А	LIST	OF	SOFTWARE	AND	EQUIPMENT	AVAILABLE	IN	THE	PRIMARY	OFFICE	WHICH	WILL	ΒE	USED	ТО	COMPLETE	AML
	DESIGN :	SER	VICES	5															

Software: AutoCAD/Civil 3D, MicroStation, Microsoft Office Suite, Sewer CAD, Water CAD, Hydrocalc Hydraulics, TR-55, Hydraulic Modeling Software, Maptech (Professional), SLOPE/W and Slide2 (Slope Stability), and GeoPack Design.

Equipment: Plotters, Digital Cameras, Digital Planimeters, Surveying Stations, GPS Units, Computers, Photocopiers, Printers, and Scanners.

PROJECT NAME, TYPE AND LOCATION	NAME AND ADDRESS OF OWNER	NATURE OF YOUR FIRM'S RESPONSIBILITY	ESTIMATED CONSTRUCTION COST	PERCENT COMPLETE
Belle (Sneed) Drainage Project; Town of Belle, Kanawha County, WV	WVDEP, Division of Land Restoration, Office of Abandoned Mine Lands 601 57 <sup>th</sup> Street SE Charleston, WV 25304	Performing a Site Investigation; Designing Access for Construction and Future Maintenance Access; Design of Drainage Conveyances, including Drainage Channels, Underdrains, and/or other Controls to Safely Convey Water Off Site; and Condition and Revegetation all Disturbed Areas	75,055 (fee)	0%
City of Wheeling Landfill Closure Cap Design Project; Landfill Site Characterization, Leachate Management and Closure Cap Design, and Construction Monitoring; Ohio County, WV	WVDEP, Office of Environmental Remediation 2031 Pleasant Valley Road, Fairmont, WV 26554	Surveying and Mapping; Site Reconnaissance; Records Review and Research; Subsurface Exploration and Testing; Characterization Report Preparation; Meetings; Design Development; Permitting; Construction Documents; Construction Monitoring; and QA/QC Testing	\$934,080 (fee)	60%
Upper Gassaway Bridge Replacement Project; Phase 1 Design Study, Final Design, Contract Plans, and Related Documents; Braxton County, WV	WVDOH 1900 Kanawha Boulevard East, Building 5, Room 110, Charleston, WV 25305-0430	Final Design and Contract Plans, Project Management and Coordination, Surveying, Final Hydraulics, Maintenance of Traffic, Roadway Design, Stormwater Management, Right-of-Way, and Geotechnical Engineering for the replacement of a bridge carrying WV Route 4 over Elk River.	952,000 (fee)	95%
Eclipse Bottom Bridge Project; Study, Design, and Preparation of Contract Plans and related Documents; McDowell County, WV	WVDOH 1900 Kanawha Boulevard East, Building 5, Room 110, Charleston, WV 25305-0430	Final Design and Contract Plans, Project Management and Coordination, Geotechnical Engineering, Surveying, Preliminary Field Review, Right-of-Way Plans, QA/QC, Drainage, Permitting, Natural Resources, Structural Design for the construction of a new two-lane bridge in the town of Bradshaw that will cross Dry Fork of Tug River and Provide access to WV 83.	\$689,155 (fee)	40%

16. CURRENT ACTIVIT	IES ON WHICH YOUR FI	RM IS SERVING AS A S	UB-CONSULTANT TO OTH	ERS	
PROJECT NAME, TYPE AND LOCATION	NATURE OF FIRMS RESPONSIBILITY	NAME AND ADDRESS OF OWNER	ESTIMATED COMPLETION DATE	ESTIMATED CON	STRUCTION COST
				ENTIRE PROJECT	YOUR FIRMS RESPONSIBILITY
None					

17. COMPLETED WORK WITHIN LAST 5 YEARS ON	WHICH YOUR FIRM WAS THE DESI	IGNATED ENGINEER OF RECORD		
PROJECT NAME, TYPE	NAME AND	ESTIMATED CONSTRUCTION	YEAR	CONSTRUCTED
AND LOCATION	ADDRESS	COST		(YES OR NO)
	OF OWNER			
Larry Frederick Highwall and Refuse	WVDEP, Office of AML&R	\$55,985 (fee)	2017	YES
<b>Project:</b> AML Reclamation Project	601 57 <sup>th</sup> Street, SE			
consisting of two sites with collapsed	Charleston, WV 25304			
portals and drainage, mine subsidence,				
un-vegetated coal refuse, residential				
waste, and a highwall bench. GAI provided				
subsurface investigation, surveying,				
development of construction plans and				
specifications for reclamation, permit				
applications and an Engineer's Opinion of				
Probable Construction Costs; Harrison				
County, West Virginia				
Cresson Acid Mine Drainage Treatment	PADEP, Bureau of Abandoned	\$1,633,368	2017	YES
Design: Provided treated AMD to the West	Mine Reclamation			
Branch of the Susquehanna River in	Rachel Carson State Office			
Cambria County, Pennsylvania. GAI's scope				
included selecting a location for the	P.O. Box 8461			
treatment plant and related	Harrisburg, PA 17105-8461			
infrastructure, evaluating treatment				
processes, and selecting a treatment				
process to mitigate population from the				
AMD and to restore water quality to the				
Clearfield Creek Watershed.				
City of Nitro Streambank Restoration:	WVDEP, Office of AML&R	\$112,700 (fee)	2017	YES
Rehabilitate and Stabilize 700 linear	$601 57^{th}$ Street, SE			
feet of existing riverbank along the	Charleston, WV 25304			
Kanawha River to minimize future erosion;				
Kanawha County, West Virginia				
White Avenue Landslide Remediation	City of Morgantown	\$67,000 (fee)	2021	YES
Project: Reviewed geologic and mining	389 Spruce Street			
conditions along with available historic	Morgantown, WV 26505			
topographic maps and aerial photos;				
performed site reconnaissance; performed				
a geotechnical subsurface exploration;				
conducted laboratory testing of select				
soil and rock samples; developed				
landslide; and developed construction				
drawings of preferred alternative;				
Morgantown, Monongalia County, West				
Virginia				
alternatives to stabilize/remediate the landslide; and developed construction drawings of preferred alternative; Morgantown, Monongalia County, West				

	ITHIN LAST 5 YEARS ON WH CCH YOUR FIRM WAS RESPONS	ICH YOUR FIRM HAS BEEN A SUB-COM IBLE)	ISULTANT	TO OTHER FIRMS	(INDICATE PHASE										
PROJECT NAME, TYPE	NAME AND ADDRESS	ESTIMATED CONSTRUCTION COST	YEAR	CONSTRUCTED	FIRM ASSOCIATED										
AND LOCATION	OF OWNER	OF YOUR FIRM'S PORTION		(YES OR NO)	WITH										
None															
		information or description of re													
		st Virginia Abandoned Mine Land: <b>ant to GAI's qualifications for</b>													
interest for addi	terenar information pursu	and to one 5 qualifications for	HOLKING	CH HUDLE AHLGR	110,0008.										
20. The foregoing is	a statement of facts.														
					000										
Signature:		Title: Sr. Engineering	Manager	Date: April 13, 2	022										
Printed Name: Charles	F. Straley, PE, PLS, MS														

								Append											Page	e 1 of 7
				A	ML and	d RELA	TED P	PROJEC					MENTS						PRIMARY PARTICIPATIO *** M=Man P=Profes	N/CAPACITY agement
PROJECT	Exp. Basis C=Corp. P=Personnel *	Additional Info Provided in Section(s) **	Abandoned Surface Mine Reclamation	Abandoned Deep Mine Reclamation	Portal/Shaft Closure	Hydrologic/Hydraulic Design/Eval.	Remining Evaluation	Mine/Refuse Fire Abatement	Subsidence Investigation Mitigation	Hazardous Waste Disposal	Project Specifications	Water Quality Evaluation/Mitigation/ Replacement	Construction Inspection/Management	Water Treatment	Equipment/Structure Removal	Stream Restoration	Geotechnical/Stability	Mapping	Charles F. Straley, PE, PLS	Jason G. Gandee
			•														•			
Belle (Sneed) Drainage Project	C/P		x	x	x	x			х		х	х					x	x	M/P	M/P
Mingo County PSD Feasibility Study	C/P	Appendix A	x			x						х							M/P	
Amigo Portals	C/P	Appendix A	Х	Х	Х	Х					Х	Х				Х		Х	M/P	
Larry Frederick Highwall & Refuse	C/P	Appendix A	x	x	x	x	х		х		Х	Х			x		x	x	M/P	
Oldfield Branch (Hall) Drainage	C/P	Appendix A	x	x	x	x					Х	х					x	x	M/P	
Eastern Wyoming County PSD Feasibility Study	C/P	Appendix A	x			x						х							M/P	
Raleigh County PSD Feasibility Study	C/P	Appendix A	x			x						х							M/P	
Wheatley Branch (Lutyhy) Portals	C/P	Appendix A	x	x	x	x					х	х			x		x	x	M/P	
Webster County Commission Diana Area Feasibility Study		Appendix A	x			x						Х							M/P	
Cherokee Complex	C/P	Appendix A	х			х	Х				Х	Х			Х	х	х	х	M/P	
Laurel Point Strip	C/P	Appendix A	х	Х	х	х					Х	Х			Х	х	х	х	M/P	
Reynoldsville Refuse	C/P	Appendix A	Х	Х	Х	Х			Х		Х	Х			Х	Х	Х	Х	M/P	
Earling Refuse Pile	C/P	Appendix A	Х	Х	Х	Х					Х	Х			Х	Х	Х	Х	M/P	
Erbacon CR9 Webster County WL Feasibility Study	C/P	Appendix A	x			x						Х							M/P	

				A	ML and			Append <mark>ROJEC</mark>			CE MA								Page	e 2 of 7
								PROJE	ECT EX	PERIE	NCE R	EQUIRE	MENTS						PRIMARY PARTICIPATIO *** M=Mana P=Profes	N/CAPACITY agement
PROJECT	Exp. Basis C=Corp. P=Personnel *	Additional Info Provided in Section(s) **	Abandoned Surface Mine Reclamation	Abandoned Deep Mine Reclamation	Portal/Shaft Closure	Hydrologic/Hydraulic Design/Eval.	Remining Evaluation	Mine/Refuse Fire Abatement	Subsidence Investigation Mitigation	Hazardous Waste Disposal	Project Specifications	Water Quality Evaluation/Mitigation/ Replacement	Construction Inspection/Management	Water Treatment	Equipment/Structure Removal	Stream Restoration	Geotechnical/Stability	Mapping	Charles F. Straley, PE, PLS	Jason G. Gandee
Kanawha Rambling Hills Water Study	C/P	Appendix A	х			х						х							M/P	
Davis Creek Water Study	C/P	Appendix A	Х			X						X							M/P	
Coalburg Water Study	C/P	Appendix A	X			X						X							M/P	
Wallace 353 Water Study	C/P	Appendix A	Х			Х						Х							M/P	
Wallace 354 Water Study	C/P	Appendix A	Х			Х						Х							M/P	
Greystone Mine Drainage	C/P	Appendix A	Х	Х	Х	Х					Х	Х					Х	Х	M/P	
Route 60 Drainage	C/P	Appendix A	Х	Х	Х	Х					Х						Х	Х	M/P	
Malllory Refuse	C/P	Appendix A	Х		Х	Х	Х				Х				Х		Х	Х	M/P	
Lynch Run Highwall #6	C/P	Appendix A	Х		Х	Х					Х	Х		х	Х	Х	Х	Х	M/P	
Duck Creek Landslide	C/P	Appendix A	Х			Х					Х						Х	Х	M/P	
Heizer Creek Drainage	C/P	Appendix A	Х	Х	Х	Х					Х						Х	Х	M/P	
Wolfpen Landslide	C/P	Appendix A	Х	х	Х	Х					х						Х	Х	M/P	
Hominy Creek	C/P	Appendix A	Х			х						Х							M/P	
Logan (Marcum) Drainage	C/P	Appendix A	Х	х	Х	х					х	Х					х	х	M/P	
Bud Alpoca	C/P	Appendix A				Х						Х							M/P	
Nuriva Maben	C/P	Appendix A				Х						Х							M/P	
Herndon Heights	C/P	Appendix A				Х						Х							M/P	
Handley/Upper Creek	C/P	Appendix A	Х	Х	Х	Х					Х	Х					Х	х	M/P	
Titus Road	C/P	Appendix A	Х			Х					Х	Х		х			Х	х	M/P	
American Legion	C/P	Appendix A	Х			Х					Х	Х		х			х	х	M/P	
Cogar	C/P	Appendix A		Х	Х	Х							Х						M/P	
East Branch Phase II	C/P	Appendix A	Х			Х					Х	Х		Х		Х	Х	Х	M/P	
West Branch Headwaters	C/P	Appendix A	Х	Х	Х	Х			Х			Х				Х		Х	M/P	

								Append											Page	e 3 of 7
				A	ML and		IED P	PROJEC					MENTS						PRIMARY PARTICIPATIO *** M=Man P=Profes	N/CAPACITY agement
PROJECT	Exp. Basis C=Corp. P=Personnel *	Additional Info Provided in Section(s) **	Abandoned Surface Mine Reclamation	Abandoned Deep Mine Reclamation	Portal/Shaft Closure	Hydrologic/Hydraulic Design/Eval.	Remining Evaluation	Mine/Refuse Fire Abatement	Subsidence Investigation Mitigation	Hazardous Waste Disposal	Project Specifications	Water Quality Evaluation/Mitigation/ Replacement	Construction Inspection/Management	Water Treatment	Equipment/Structure Removal	Stream Restoration	Geotechnical/Stability	Mapping	Charles F. Straley, PE, PLS	Jason G. Gandee
Lake Milton Reclamation	C/P	Appendix A	Х			Х					х	Х					х	Х	M/P	
Middleton Run Reclamation	C/P	Appendix A	Х			Х					Х	Х						Х	M/P	
Latrobe (Gibson) Landslide	C/P	Appendix A		Х	Х	Х					Х					Х	Х	Х	M/P	
Lodestar Energy	C/P	Appendix A	Х	Х	Х	Х					Х		Х			Х	Х	Х	M/P	
Ven's Run Maintenance	C/P	Appendix A	Х			Х					Х						Х	Х	M/P	
War Waterline	C/P	Appendix A										Х							M/P	
Clarks Gap	C/P	Appendix A				Х						Х							M/P	
War (Dash) Impoundment	C/P	Appendix A				Х											Х	Х	M/P	
Whites Run	C/P	Appendix A	Х	Х	Х	Х	Х				Х	Х		Х		Х			M/P	
Helen Portals	C/P	Appendix A	Х	Х	Х	Х	Х				Х				Х	Х			M/P	
Bearwallow Branch	C/P	Appendix A	Х	Х	Х	Х	Х				Х					Х			M/P	
Ned's Branch Impoundment	C/P	Appendix A	Х		Х	Х					Х	Х	Х			Х	Х		Р	
McAlpin Phase II & III	C/P	Appendix A	Х	Х	Х	Х	Х	Х		Х	Х	Х		Х	Х	Х	Х		M/P	
McAlpin Phase I	C/P	Appendix A	Х	Х	Х	Х	Х				Х	Х		Х	Х	Х	Х		M/P	
Community of Preston	C/P	Appendix A				Х					Х		Х				Х		M/P	
Kingwood 52/6	C/P	Appendix A				Х					Х		Х				Х		M/P	
Micajah Ridge	C/P	Appendix A				Х						Х							M/P	
Glen Rogers	C/P	Appendix A				Х						Х							M/P	
Rt. 20 / Gould	C/P	Appendix A				Х						Х							M/P	
Elkins/Buckhannon	C/P	Appendix A				Х						Х							M/P	
Laurel Creek	C/P	Appendix A		Х	х	Х			Х		х					Х	х		M/P	
Superior	C/P	Appendix A								Х									Р	
Wash. Heights Review	C/P	Appendix A				Х						Х							Р	

								Append				TDIV							Page	e 4 of 7
				A	ML and	I RELA							MENTS						PRIMARY PARTICIPATIO *** M=Man P=Profes	N/CAPACITY agement
PROJECT	Exp. Basis C=Corp. P=Personnel *	Additional Info Provided in Section(s) **	Abandoned Surface Mine Reclamation	Abandoned Deep Mine Reclamation	Portal/Shaft Closure	Hydrologic/Hydraulic Design/Eval.	Remining Evaluation	Mine/Refuse Fire Abatement	Subsidence Investigation Mitigation	Hazardous Waste Disposal	Project Specifications	Water Quality Evaluation/Mitigation/ Replacement	Construction Inspection/Management	Water Treatment	Equipment/Structure Removal	Stream Restoration	Geotechnical/Stability	Mapping	Charles F. Straley, PE, PLS	Jason G. Gandee
Gaymont	C/P	Appendix A				Х						х							Р	
Hominy Creek	C/P	Appendix A				Х						Х							Р	
Elk Creek / Verner	C/P	Appendix A				Х						Х							Р	
Orlando Mining	C/P	Appendix A								Х					Х					
Scotch Hill	C/P	Appendix A									Х						Х		Р	
Camp Run AMD	C/P	Appendix A	Х	Х	Х	Х					Х	Х		Х	Х	Х	Х		Р	
Mahan	C/P	Appendix A	Х			Х					Х					Х	Х		M/P	
Johnsons Knob	C/P	Appendix A	Х	Х	Х	Х	Х				Х	Х		Х	Х	Х	Х		Р	
Carolina	C/P	Appendix A	Х	Х	Х	Х	Х				Х				Х		Х		Р	
Hutchinson	C/P	Appendix A		Х					Х		Х						Х		M/P	
Fairmont (Grandstaff)	C/P	Appendix A		Х					Х		Х						Х		M/P	
City of Summersville	C/P	Appendix A				Х													Р	
Reynoldsville	C/P	Appendix A				Х					Х		Х				Х		M/P	
Mill Creek	C/P	Appendix A				Х					Х			Х			Х		Р	
Majesty	C/P	Appendix A	Х	Х	Х	Х	Х	Х	Х		Х	Х		Х	Х	Х	Х		Р	
Wash. Hts to Jeffrey	C/P	Appendix A										Х								
Gauley River Review	C/P	Appendix A				Х													Р	
Heizer/Manila Review	C/P	Appendix A				Х												<u> </u>	M/P	
Owings	C/P	Appendix A	х	Х	Х	Х	Х			Х	Х	Х		Х	Х	Х	Х		Р	
Omega	C/P	Appendix A		Х	Х	Х					Х	Х				Х	Х		Р	
Mill Creek - Isom	C/P	Appendix A										Х								
Weaver-Junior	C/P	Appendix A										Х						ļ	M/P	
Reynoldsville Phase II	C/P	Appendix A										х							Р	

								Append											Page	e 5 of 7
				A	ML and	d RELA							MENTS	i					PRIMARY PARTICIPATIO *** M=Man P=Profes	N/CAPACITY agement
PROJECT	Exp. Basis C=Corp. P=Personnel *	Additional Info Provided in Section(s) **	Abandoned Surface Mine Reclamation	Abandoned Deep Mine Reclamation	Portal/Shaft Closure	Hydrologic/Hydraulic Design/Eval.	Remining Evaluation	Mine/Refuse Fire Abatement	Subsidence Investigation Mitigation	Hazardous Waste Disposal	Project Specifications	Water Quality Evaluation/Mitigation/ Replacement	Construction Inspection/Management	Water Treatment	Equipment/Structure Removal	Stream Restoration	Geotechnical/Stability	Mapping	Charles F. Straley, PE, PLS	Jason G. Gandee
Mainella	C/P	Appendix A		х					Х		х						х		M/P	
Glen Morgan	C/P	Appendix A		Х					Х		Х						Х		M/P	
Harris AMD	C/P	Appendix A		х	х	Х					х			Х					Р	
Lefthand Fork	C/P	Appendix A	Х	Х	Х	Х	Х	Х			Х				Х	Х	Х		Р	
Madison Street/Fairview	C/P	Appendix A		Х		Х					Х								Р	
Summerlee	C/P	Appendix A	Х			Х	Х				Х					Х	Х		M/P	
Cow Creek	C/P	Appendix A		Х	Х	Х					Х						Х		Р	
Godby Branch	C/P	Appendix A				Х					Х						Х		Р	
New Haven Phase II	C/P	Appendix A										Х								
Gauley River Phase II	C/P	Appendix A										Х								
Heizer and Manila Ph. II	C/P	Appendix A										Х							M/P	
Matheny Hill Phase I	C/P	Appendix A										Х							M/P	
Duncan Hill No. 2	C/P	Appendix A							х		х						х		M/P	
Urso Subsidence	C/P	Appendix A		х					х		х						х		M/P	
Mill Creek Phase II	C/P	Appendix A										Х								
Duncan Hill Subsidence	C/P	Appendix A		х					Х		х						х		M/P	
Cora Mine Drainage II	C/P	Appendix A		Х	Х	Х					х	Х				Х			M/P	
Covey Creek Mine	C/P	Appendix A		х				Х			х						х		Р	
Vivian	C/P	Appendix A	Х			Х	Х				Х					Х	Х		Р	
Kimball	C/P	Appendix A	Х			Х	Х				Х					Х	Х		Р	
Hampden Bridge	C/P	Appendix A				Х					Х					Х				
Bear Run Refuse	C/P	Appendix A	Х			Х	Х				х	Х		Х		Х	х			
Beaver Creek	C/P	Appendix A				Х					Х						Х			

								Append											Page	e 6 of 7
				<u> </u>	ML and	<u>I RELA</u>		PROJEC					MENTS						PRIMARY PARTICIPATIO *** M=Mana P=Profes	N/CAPACITY agement
PROJECT	Exp. Basis C=Corp. P=Personnel *	Additional Info Provided in Section(s) **	Abandoned Surface Mine Reclamation	Abandoned Deep Mine Reclamation	Portal/Shaft Closure	Hydrologic/Hydraulic Design/Eval.	Remining Evaluation	Mine/Refuse Fire Abatement	Subsidence Investigation Mitigation	Hazardous Waste Disposal	Project Specifications	Water Quality Evaluation/Mitigation/ Replacement	Construction Inspection/Management	Water Treatment	Equipment/Structure Removal	Stream Restoration	Geotechnical/Stability	Mapping	Charles F. Straley, PE, PLS	Jason G. Gandee
Charleston Landslide	C/P	Appendix A	Х								х						Х			
Garrison Complex	C/P	Appendix A		Х		Х					Х						Х			
Cassity Fork	C/P	Appendix A				Х					Х						Х			
Mulberry Fork Landslide	C/P	Appendix A	Х								Х						Х			
Beckley Subsidence	C/P	Appendix A		Х					Х		Х						Х			
Courtright Highwall	C/P	Appendix A	Х								Х						Х			
Wolfpen (Carpenter) Portals	Р			Х	Х	Х					Х									Р
Little Whitestick Refuse	Р			Х	Х	Х					Х					Х	Х			Р
Crany Mine Dump	Р		Х			Х					Х					Х	Х			Р
MacArthur Phase 1 Subsidence	Р			х		х			х		х	х					х			Р
MacArthur Phase 2 Subsidence				v		v			v		v	v					v			Р
	P P			X	v	X			Х		X	Х				V	X			
East Lynn II	P P			X	X X	Х					X X					Х	Х			P P
Flipping Hollow Complex Sundial (Hatfield) Refuse Re- Bid				x x	x	х					x				x	x	х			P
Mill Creek Refuse Pile	P			X		X					X					~	X			P
Johns Branch Refuse Dam	P			X		X		x			X						X			P
Clay-Roane PSD Water Study	P			x				~				x								P
Burnsville PSD Water Study	Р			х								Х								Р
Brandonville/Pisgah Water Study	Р			x								х								Р
Cuzzart/4-H Water Study	Р			Х								Х								Р

								Append	lix "C"										Page	e 7 of 7
				A	ML and	d RELA	TED P	ROJEC	CT EXP	ERIEN	CE MA	TRIX							PRIMARY PARTICIPATIO *** M=Man	N/CAPACITY
PROJECT	Exp. Basis C=Corp. P=Personnel *	Additional Info Provided in Section(s) **	Abandoned Surface Mine Reclamation	Abandoned Deep Mine Reclamation	Portal/Shaft Closure	Hydrologic/Hydraulic Design/Eval.	Remining Evaluation	Mine/Refuse Fire	Subsidence Investigation Mitigation	Hazardous Waste Disposal	Project Specifications	Water Quality Evaluation/Mitigation/ Replacement	Ħ	Water Treatment	Equipment/Structure Removal	Stream Restoration	Geotechnical/Stability	Mapping	Charles F. Straley, PE, PLS	
Hudson/Mt. Nebo Water Study	Р			x     x     x     x       x     x     x     x															Р	
Jessop Highwall #10	Р		х		Х	Х					Х						х			Р
Lando (Edwards) Drainage	Р		Х	Х	Х	Х					Х						Х			Р
Taylorville (Cantrell) Drainage	Р			x	х	х					х									Р
Borderland (Matney) Portals	Р			х	х	х					х									Р
Peach Ridge Complex	Р		х	Х	Х	Х					Х				х		х			Р
Measle Fork Refuse	Р		х			Х					Х				х	х	х			Р
Georges Creek Portals	Р			Х	Х	Х					Х						Х			Р
Putney Impoundment	Р		Х	Х	Х	Х					Х					Х	Х			Р
Kopperston Refuse Emergency	Р		х			х					х									Р
Marmet (Wells Drive) Emergency	Р			х	х	х					х						x			Р
Marmet (Clark) Drainage	Р			Х	Х	Х					Х						Х			Р
Pringle Run #2	Р		х	Х	х	Х					х				Х		х			Р
Fairmont East Mine Drainage	Р			х		х					х									Р
Rachel Refuse	Р		х		Х	Х					х				Х					Р
laeger Water Study	Р			х								Х								Р
May Portals	Р			Х	Х	Х					Х						Х			Р

#### ABANDONED MINE LANDS (AML) CONTRACTOR INFORMATION FORM

You must complete this form for your AML contracting officer to request an eligibility evaluation from the Office of Surface Mining Reclamation and Enforcement (OSMRE) to determine if you are eligible to receive an AML contract. This requirement can be found under OSMRE's regulations at 30 CFR 874.16. **NOTE:** This form must be signed and **dated within 30 days** of submission to be considered for a current bid.

#### **Part A: General Information**

Business Name:	GAI Consultants, Inc.
Tax ID #:	25-1260999
Address:	500 Lee Street East, Suite 700
City, State, & Zip: _	Charleston, WV 25301
Phone Number:	304.926.8100
Email Address:	c.straley@gaiconsultants.com

#### Part B: Obtain an Organizational Family Tree (OFT) from the Applicant Violator System (AVS)

If you plan to certify the existing AVS information or submit updates under Part C, you must include an OFT. Instructions for downloading an OFT from the AVS can be found at: <u>https://www.osmre.gov/resources/forms/OMB1029-0119instructions.pdf</u> If you require assistance you may contact the AVS Office by phone at: 800-643-9748, or by email at: <u>avshelp@osmre.gov</u>.

#### Part C: Certifying and updating information in the AVS

Select one of the options, follow the instructions for the selected option, sign, and date below.

I, Kent Cockley, PE, MS (Print Name) , have express authority to certify that:

- X 1. Our business is listed in the AVS. The information is accurate, complete, and up to date. (If you select this option, you must attach an Entity OFT from the AVS to this form). Do not complete Part D.
- 2. Our business is in the AVS. The information needs to be updated. (If you select this option, you must attach an Entity OFT from the AVS to this form). Complete Part D to provide the missing or corrected information.
  - 3. Our business is not listed in the AVS. The information needs to be added. Complete Part D to provide the information.

03/28/2022	
------------	--

Kent C. Cockley N: Kent C. Cockley Signature Signature

Vice President Title

Date

# STATE OF WEST VIRGINIA Purchasing Division PURCHASING AFFIDAVIT

**CONSTRUCTION CONTRACTS:** Under W. Va. Code § 5-22-1(i), the contracting public entity shall not award a construction contract to any bidder that is known to be in default on any monetary obligation owed to the state or a political subdivision of the state, including, but not limited to, obligations related to payroll taxes, property taxes, sales and use taxes, fire service fees, or other fines or fees.

**ALL CONTRACTS:** Under W. Va. Code §5A-3-10a, no contract or renewal of any contract may be awarded by the state or any of its political subdivisions to any vendor or prospective vendor when the vendor or prospective vendor or a related party to the vendor or prospective vendor is a debtor and: (1) the debt owed is an amount greater than one thousand dollars in the aggregate; or (2) the debtor is in employer default.

**EXCEPTION:** The prohibition listed above does not apply where a vendor has contested any tax administered pursuant to chapter eleven of the W. Va. Code, workers' compensation premium, permit fee or environmental fee or assessment and the matter has not become final or where the vendor has entered into a payment plan or agreement and the vendor is not in default of any of the provisions of such plan or agreement.

#### DEFINITIONS:

"Debt" means any assessment, premium, penalty, fine, tax or other amount of money owed to the state or any of its political subdivisions because of a judgment, fine, permit violation, license assessment, defaulted workers' compensation premium, penalty or other assessment presently delinquent or due and required to be paid to the state or any of its political subdivisions, including any interest or additional penalties accrued thereon.


"Employer default" means having an outstanding balance or liability to the old fund or to the uninsured employers' fund or being in policy default, as defined in W. Va. Code § 23-2c-2, failure to maintain mandatory workers' compensation coverage, or failure to fully meet its obligations as a workers' compensation self-insured employer. An employer is not in employer default if it has entered into a repayment agreement with the Insurance Commissioner and remains in compliance with the obligations under the repayment agreement.

"Related party" means a party, whether an individual, corporation, partnership, association, limited liability company or any other form or business association or other entity whatsoever, related to any vendor by blood, marriage, ownership or contract through which the party has a relationship of ownership or other interest with the vendor so that the party will actually or by effect receive or control a portion of the benefit, profit or other consideration from performance of a vendor contract with the party receiving an amount that meets or exceed five percent of the total contract amount.

AFFIRMATION: By signing this form, the vendor's authorized signer affirms and acknowledges under penalty of law for false swearing (W. Va. Code §61-5-3) that: (1) for construction contracts, the vendor is not in default on any monetary obligation owed to the state or a political subdivision of the state, and (2) for all other contracts, that neither vendor nor any related party owe a debt as defined above and that neither vendor nor any related party are in employer default as defined above, unless the debt or employer default is permitted under the exception above.

#### WITNESS THE FOLLOWING SIGNATURE:

Vendor's Name: GAI Consultants, Inc.
Authorized Signature:
State of West Virginia
County of Kanawha , to-wit:
Taken, subscribed, and sworn to before me this $\frac{\gamma H}{2}$ day of $\frac{April}{2}$ , 20, 22.
My Commission expires September 28 , 2026
AFFIX SEAL HERE OFFICIAL SEAL NOTARY PUBLIC STATE OF WEST VIRGINIA Lena Marie Tiller, GAI Consultants, Inc. 500 Lee St. E. Ste. 700, Charleston, WV 25301 My Commission Expires September 28, 2026





Department of Administration Purchasing Division 2019 Washington Street East Post Office Box 50130 Charleston, WV 25305-0130

#### State of West Virginia Centralized Expression of Interest Architect/Engr

Proc Folder:	1015139 AML/EOI Carbondale (Hill) Portals Phase II		Reason for Modification:	
Doc Description:			Addendum #1 is issued to delete wrong solicitation document and upload correct one.	
Proc Type:	Central Purchase Order			
Date Issued	Solicitation Closes	Solicitation No	Version	
2022-03-22	2022-04-14 13:30	CEOI 0313 DEP2200000010	2	
BID RECEIVING L	OCATION			

BID CLERK DEPARTMENT OF ADMINISTRATION PURCHASING DIVISION 2019 WASHINGTON ST E CHARLESTON WV 25305 US

#### VENDOR

Vendor Customer Code: 000000160372		
Vendor Name: GAI Consultants, Inc.		
Address : Charleston Office		
Street: 500 Lee Street, Suite 700		
City : Charleston		
State : West Virginia	Country : United States	<b>Zip</b> : 25301
Principal Contact : Charles Straley, PE, PLS, MS	8	
Vendor Contact Phone: 304.541.0854	Extension:	

#### FOR INFORMATION CONTACT THE BUYER Joseph E Hager III (304) 558-2306 joseph.e.hageriii@wv.gov

Vendor Signature X

FEIN# 25-1260999

**DATE** April 13, 2022

#### All offers subject to all terms and conditions contained in this solicitation

#### ADDITIONAL INFORMATION

The Acquisitions and Contract Administration Section of the Purchasing Division ("Purchasing Division") is soliciting Expression(s) of Interest ("EOI" or "Bids") for West Virginia Department of Environmental Protection, Division of Land Restoration, Office of Abandoned Mine Lands and Reclamation (WVDEP-DLR-AML) per the specifications and terms and conditions.

The mission or purpose of the project for which bids are being solicited is to provide the following design services for the Carbondale (Hill) Portals Phase II project ("Project").

.Mine portal reclamation .Drainage control items .Erosion and sediment control .Slope stabilization .Hydrologic and hydraulic analysis

INVOICE TO		SHIP TO	
ENVIRONMENTAL PROTECTION ENVIRONMENTAL PROTECTION		FECTION	
OFFICE OF AML&R		OFFICE OF AML&R	
601 57TH ST SE		601 57TH ST SE	
CHARLESTON	WV 25304	CHARLESTON	WV 25304
US		US	
Line Co	mm Ln Desc	Qty	Unit Issue
1 EC	I Engineering Design Services		

Comm Code	Manufacturer	Specification	Model #	
81100000				

#### Extended Description:

**EOI Engineering Design Services** 

#### SCHEDULE OF EVENTS

<u>Line</u>

<u>Event</u>

Event Date

	Document Phase		Page 3
DEP2200000010	Final	AML/EOI Carbondale (Hill) Portals Phase II	

# ADDITIONAL TERMS AND CONDITIONS

See attached document(s) for additional Terms and Conditions



Department of Administration Purchasing Division 2019 Washington Street East Post Office Box 50130 Charleston, WV 25305-0130

#### State of West Virginia Centralized Expression of Interest Architect/Engr

Proc Folder:	1015139		Reason for Modification:
Doc Description:			Addendum #2 is issued to attach correct Solicitation Docs to header.
Proc Type:	Central Purchase Order		
Date Issued	Solicitation Closes Solicitation No		Version
2022-03-22	2022-04-14 13:30	3	
<b>BID RECEIVING L</b>	OCATION		

BID CLERK
DEPARTMENT OF ADMINISTRATION
PURCHASING DIVISION
2019 WASHINGTON ST E
CHARLESTON WV 25305
US
VENDOR
Vendor Customer Code: 000000160372

Vendor Name : GAI Consultants, Inc.

Address : Charleston Office

Street: 500 Lee Street, Suite 700

City : Charleston

State : West Virginia

Country : United States

**Zip :** 25301

Principal Contact : Charles Straley, PE, PLS, MS

Vendor Contact Phone: 304.541.0854

Extension:

# FOR INFORMATION CONTACT THE BUYER Joseph E Hager III (304) 558-2306 joseph.e.hageriii@wv.gov

Vendor Signature X

FEIN# 25-1260999

**DATE** April 13, 2022

#### All offers subject to all terms and conditions contained in this solicitation

#### ADDITIONAL INFORMATION

The Acquisitions and Contract Administration Section of the Purchasing Division ("Purchasing Division") is soliciting Expression(s) of Interest ("EOI" or "Bids") for West Virginia Department of Environmental Protection, Division of Land Restoration, Office of Abandoned Mine Lands and Reclamation (WVDEP-DLR-AML) per the specifications and terms and conditions.

The mission or purpose of the project for which bids are being solicited is to provide the following design services for the Carbondale (Hill) Portals Phase II project ("Project").

.Mine portal reclamation .Drainage control items .Erosion and sediment control .Slope stabilization .Hydrologic and hydraulic analysis

INVOICE TO		SHIP TO	
ENVIRONMENTAL PROTECTION ENVIRONMENTAL PROTECTION		FECTION	
OFFICE OF AML&R		OFFICE OF AML&R	
601 57TH ST SE		601 57TH ST SE	
CHARLESTON	WV 25304	CHARLESTON	WV 25304
US		US	
Line Co	mm Ln Desc	Qty	Unit Issue
1 EC	I Engineering Design Services		

Comm Code	Manufacturer	Specification	Model #	
81100000				

#### Extended Description:

**EOI Engineering Design Services** 

#### SCHEDULE OF EVENTS

<u>Line</u>

<u>Event</u>

Event Date

	Document Phase		Page 3
DEP2200000010	Final	AML/EOI Carbondale (Hill) Portals Phase II	

# ADDITIONAL TERMS AND CONDITIONS

See attached document(s) for additional Terms and Conditions



Department of Administration Purchasing Division 2019 Washington Street East Post Office Box 50130 Charleston, WV 25305-0130

#### State of West Virginia Centralized Expression of Interest Architect/Engr

Proc Folder:	1015139		Reason for Modification:	
Doc Description	: AML/EOI Carbondale (Hill) Portals Phase II		Addendum #3 issued to publish agency responses to all vendor submitted questions.	
Proc Type:	Central Purchase Order			
Date Issued	Solicitation Closes	Solicitation No	Version	
2022-04-13	2022-04-14 13:30	CEOI 0313 DEP2200000010	4	
BID RECEIVING	LOCATION			

BID CLERK DEPARTMENT OF ADMINISTRATION PURCHASING DIVISION 2019 WASHINGTON ST E CHARLESTON WV 25305 US

#### VENDOR

Vendor Customer Code: 000000160372					
Vendor Name: GAI Consultants, Inc.					
Address : Charleston Office					
Street: 500 Lee Street, Suite 700					
City : Charleston					
State : West Virginia	Country : United States	<b>Zip</b> : 25301			
Principal Contact : Charles Straley, PE, PLS, MS					
Vendor Contact Phone: 304.541.0854	Extension:				

#### FOR INFORMATION CONTACT THE BUYER Joseph E Hager III (304) 558-2306

(304) 558-2306 joseph.e.hageriii@wv.gov

Vendor Signature X

FEIN# 25-1260999

**DATE** April 13, 2022

#### All offers subject to all terms and conditions contained in this solicitation

#### ADDITIONAL INFORMATION

The Acquisitions and Contract Administration Section of the Purchasing Division ("Purchasing Division") is soliciting Expression(s) of Interest ("EOI" or "Bids") for West Virginia Department of Environmental Protection, Division of Land Restoration, Office of Abandoned Mine Lands and Reclamation (WVDEP-DLR-AML) per the specifications and terms and conditions.

The mission or purpose of the project for which bids are being solicited is to provide the following design services for the Carbondale (Hill) Portals Phase II project ("Project").

.Mine portal reclamation .Drainage control items .Erosion and sediment control .Slope stabilization .Hydrologic and hydraulic analysis

INVOICE TO		SHIP TO	
ENVIRONMENTAL PROT	ECTION	ENVIRONMENTAL PROTI	ECTION
OFFICE OF AML&R		OFFICE OF AML&R	
601 57TH ST SE		601 57TH ST SE	
CHARLESTON	WV 25304	CHARLESTON	WV 25304
US		US	
Line Comn	ו Ln Desc	Qty	Unit Issue
1 EOI E	ngineering Design Services		

Comm Code	Manufacturer	Specification	Model #	
81100000				

#### Extended Description:

EOI Engineering Design Services

#### SCHEDULE OF EVENTS

<u>Line</u>

<u>Event</u>

Event Date

# SOLICITATION NUMBER: Addendum Number:

The purpose of this addendum is to modify the solicitation identified as ("Solicitation") to reflect the change(s) identified and described below.

## **Applicable Addendum Category:**

- [ ] Modify bid opening date and time
- [ ] Modify specifications of product or service being sought
- [ ] Attachment of vendor questions and responses
- [ ] Attachment of pre-bid sign-in sheet
- [ ] Correction of error
- [ ] Other

#### **Description of Modification to Solicitation:**

Additional Documentation: Documentation related to this Addendum (if any) has been included herewith as Attachment A and is specifically incorporated herein by reference.

#### **Terms and Conditions:**

- 1. All provisions of the Solicitation and other addenda not modified herein shall remain in full force and effect.
- 2. Vendor should acknowledge receipt of all addenda issued for this Solicitation by completing an Addendum Acknowledgment, a copy of which is included herewith. Failure to acknowledge addenda may result in bid disqualification. The addendum acknowledgement should be submitted with the bid to expedite document processing.

# ATTACHMENT A

# **RFI:** Questions from vendors for CEOI DEP22\*10 Carbondale Portals Phase II

- **Q.1.** Can a location map of the site be provided?
- **A1.** A location map will not be provided to limit visitation. This project area is in Fayette County.
- **Q.2.** Will mapping be provided, or will it need to be generated?
- A2. WVDEP will provide updated mapping.
- Q.3. Will the WVDEP handle the Right of Access and Construction Access for these projects?
- A3. WVDEP will handle all realty rights of entry.
- **Q.4.** Will there be any water treatment requirements? If so, can water quality and flow data be provided?
- A4. Water treatment will not be required for this project.
- **Q.5.** Can a copy of the AML Inventory PAD for the site be provided?
- A5. An AML Inventory PAD will not be provided.

# ADDENDUM ACKNOWLEDGEMENT FORM SOLICITATION NO.:

**Instructions:** Please acknowledge receipt of all addenda issued with this solicitation by completing this addendum acknowledgment form. Check the box next to each addendum received and sign below. Failure to acknowledge addenda may result in bid disqualification.

**Acknowledgment:** I hereby acknowledge receipt of the following addenda and have made the necessary revisions to my proposal, plans and/or specification, etc.

### Addendum Numbers Received:

(Check the box next to each addendum received)

[X] Addendum No. 1	[ ] Addendum No. 6
[X] Addendum No. 2	[ ] Addendum No. 7
[X] Addendum No. 3	[ ] Addendum No. 8
[ ] Addendum No. 4	[ ] Addendum No. 9
[ ] Addendum No. 5	[ ] Addendum No. 10

I understand that failure to confirm the receipt of addenda may be cause for rejection of this bid. I further understand that any verbal representation made or assumed to be made during any oral discussion held between Vendor's representatives and any state personnel is not binding. Only the information issued in writing and added to the specifications by an official addendum is binding.

GAI Consultants, Inc. Company

Authorized Signature

April 13, 2022

Date

NOTE: This addendum acknowledgement should be submitted with the bid to expedite document processing. Revised 6/8/2012



500 Lee Street East, Suite 700 Charleston, West Virginia 25301 304.926.8100 | gaiconsultants.com