

The following documentation is an electronicallysubmitted vendor response to an advertised solicitation from the West Virginia Purchasing Bulletin within the Vendor Self-Service portal at wvOASIS.gov. As part of the State of West Virginia's procurement process, and to maintain the transparency of the bid-opening process, this documentation submitted online is publicly posted by the West Virginia Purchasing Division at WVPurchasing.gov with any other vendor responses to this solicitation submitted to the Purchasing Division in hard copy format.



WOASIS	Jump to: PRCUID 🟦 Go 🐼 Home 🌽 Personalize 🚳 Accessibility 📴 App Help 🌾 About	U
Velcome, Robert M Ross	Procurement Budgeting Accounts Receivable Accounts Payable	
Solicitation Response(SR) Dept: 0313 ID: ESR08312300000001117 Ver.: 1 Function: New Phase: Final Modified by batch , 08/31/2023		
Header () 1		
	Eist View	
General Information Contact Default Values Discount Document Information Clarification Request		
Procurement Folder: 1257505	SO Doc Code: CEOI	
Procurement Type: Central Purchase Order	SO Dept: 0313	
Vendor ID: VS0000019973	SO Doc ID: DEP240000008	
Legal Name: DIEFFENBAUCH & HRITZ LLC	Published Date: 8/10/23	
Alias/DBA:	Close Date: 8/31/23	
Total Bid: \$350,000.00	Close Time: 13:30	
Response Date: 08/31/2023	Status: Closed	
Response Time: 8:00	Solicitation Description: EOI - 2023 AML Contract N4	
Responded By User ID: DandHLLC	Total of Header Attachments: 1	
First Name: Kerry	Total of All Attachments: 1	
Last Name: Westfall		
Email: kwestfall@dandhengineers.c		
Phone: 304-985-5555		
		4



Department of Administration Purchasing Division 2019 Washington Street East Post Office Box 50130 Charleston, WV 25305-0130

# State of West Virginia Solicitation Response

Proc Folder:	1257505				
Solicitation Description:	EOI - 2023 AML Contract N4				
Proc Type:	Central Purchase Order				
Solicitation Closes	Solicitation Response Version				
2023-08-31 13:30		SR 0313 ESR08312300000001117	1		

VENDOR						
VS000019973 DIEFFENBAUCH & HRITZ LLC						
Solicitation Number:	CEOI 0313 DEP2400000008					
Total Bid:	350000	Response Date:	2023-08-31	Response Time:	08:00:42	
Comments:						

FOR INFORMATION CONTACT THE BUYER Joseph E Hager III (304) 558-2306 joseph.e.hageriii@wv.gov		
Vendor Signature X FEIN#	DATE	

J

Line	Comm Ln Desc		Qty	Unit Issue	Unit Price	Ln Total Or Contract Amount
1	Beech Bottom Highwall					50000.00
Comm	n Code	Manufacturer		Specifica	ation	Model #
81100	000			•		
	odity Line Comments:					
	ded Description:					
Beech	Bottom Highwall					
Line	Comm Ln Desc		Qty	Unit Issue	Unit Price	Ln Total Or Contract Amount
2	Bethany (Haizlett) DS, H	ighwall and AMD				50000.00
	n Code	Manufacturer		Specifica	ation	Model #
81100	000					
	odity Line Comments:					
	ded Description: ny (Haizlett) DS, Highwall an	d AMD				
Line	Comm Ln Desc		Qty	Unit Issue	Unit Price	Ln Total Or Contract Amount
3	Buffalo Creek Highwall		-			50000.00
	n Code	Manufacturer		Specifica	ation	Model #
81100	000					
Comm	odity Line Comments:					
	ded Description: OCreek Highwall					
r			Otv		Unit Price	Ln Total Or Contract Amount
Line 4	Comm Ln Desc Crafts Run Maintenance		Qty	Unit Issue	Unit Price	50000.00
'						
Comm	n Code	Manufacturer		Specifica	ation	Model #
81100	000					
Comm	odity Line Comments:					
	ded Description:					
Crafts	Run Maintenance					
Line	Comm Ln Desc		Qty	Unit Issue	Unit Price	Ln Total Or Contract Amount
5	Logan Run Highwall					50000.00
Comm	n Code	Manufacturer		Specifica	ation	Model #
81100	000					
	odity Line Comments:					
	<b>ded Description:</b> Run Highwall					

Line	Comm Ln Desc		Qty	Unit Issue	Unit Price	Ln Total Or Contract Amount
6	Richard Mine Drainag	ge Facility Upgrades				50000.00
Comm	Code	Manufacturer		Specifica	ation	Model #
811000	00			•		
Commo	dity Line Comments:					
Richard	ed Description: I Mine Drainage Facility	Upgrades				
Richard	-	Upgrades	Qty	Unit Issue	Unit Price	Ln Total Or Contract Amount
	Mine Drainage Facility		Qty	Unit Issue	Unit Price	Ln Total Or Contract Amount 50000.00
Richard	Mine Drainage Facility Comm Ln Desc Wades Run Dangero		Qty	Unit Issue Specifica		

#### Extended Description:

Wades Run Dangerous Embankment

### **EXPRESSION OF INTEREST & STATEMENT OF QUALIFICATIONS**



### EOI – 2023 AML CONTRACT NORTH 4 (CEOI 0313 DEP24000008)

Presented to:

### DEPARTMENT OF ADMINSTRATION, PURCHASING DIVISION 2019 Washington Street East Charleston, WV 25305-0130

August 31, 2023



DIEFFENBAUCH & HRITZ |1095 Chaplin Road, Suite 200 / Morgantown, West Virginia 26501



 DIEFFENBAUCH & HRITZ, LLC

 1095 Chaplin Road Suite 200

 Morgantown, WV 26501

 Office:
 304-985-5555

 Fax:
 304-985-5557

August 31, 2023

Mr. Joseph E. Hager, III Department of Administration, Purchasing Division 2019 Washington Street East Charleston, WV 25305-0130

#### RE: EOI – 2023 AML Contract North4 CEOI 0313 DEP240000008

Dear Mr. Hager:

Dieffenbauch & Hritz (D&H) is pleased to submit our qualifications to perform design services for the 2023 AML Contract North 4 project. Established in 2005 in Morgantown, WV, D&H is a full-service engineering firm of 65 employees with local office locations in Morgantown and Bridgeport, WV; during the last 18 years, D&H has been serving the regional interests of both the private and public sectors including the WV Department of Environmental Protection (WVDEP). As outlined in our Statement of Qualifications, D&H has successfully completed several similar projects in the past.

The 2023 AML Contract North 4 project will be managed in our Morgantown office. D&H has identified a Project Coordinator as a single point of contact and 4 qualified Project Managers with independent teams to work on the group of projects identified in the RFQ. Each team will include qualified staffing to support the assignments including CAD Professionals, Environmental Scientists, West Virginia registered Engineers, Surveyors & Geotechnical Engineers, Realty & Title Agents, and Construction Managers & Inspectors. In addition, we have similar staffing assistance in supporting offices to alleviate condensed schedules and meet critical deadlines.

Our experienced team will be led by the Project Coordinator Mr. Herbert L. Parsons, III, PE, PS who has more than 20 years of related engineering experience and has managed or supported numerous projects for the WVDEP AML Program. Mr. Parsons is a registered Professional Engineer and a registered Professional Surveyor in the State of West Virginia. He will be joined by Mr. Michael D. Hritz, PE, also a registered Professional Engineer in the State of West Virginia, who will serve as a project quality assurance and quality control manager as well as Mr. Eric Stewart D&H's Engineering Services Manager to oversee the Project Managers progress and deliverables.

We greatly appreciate this opportunity to provide this proposal and look forward to answering any questions you may have. If you should require any additional information, please contact me at (304) 985-5555.

Sincerely,

Herbert L. Parsons, III, PE, PS President

Attachments



# **CONSULTANT QUESTIONNAIRE**

WEST VIRGINIA DEPARTMENT OF ENVIRONMENTAL PROTECTION							
	AML	CONSULTANT QUA	ALIFICA	ION QUESTION	NAIRE	Attachment	<b>``A</b> ″
PROJECT NAME		DATE (DAY, MONTH	H, YEAR)		FEIN		
EOI - 2023 AML Contract N4		31, August, 202	3 65-1257247		47		
1. FIRM NAME 2. HOME OFFICE H			BUSINESS	ADDRESS	3. FORMER	FIRM NAME	
		1095 Chaplin Rd	, Ste. 20	0			
Dieffenbauch & Hritz, LLC		Morgantown, WV 2			N/A		
4. HOME OFFICE TELEPHONE	5. ESTABL	ISHED (YEAR)		OWNERSHIP		6a. WV REGISTERE	
			Indivi	-		(Disadvantaged B	Susiness
304-985-5555	2005		Partne	rship Joint-V	enture	Enterprise) YES	NO
7. PRIMARY AML DESIGN OFFICE:	ADDRESS/	TELEPHONE/ PERSON	I IN CHAR	GE/ NO. AML DEST	IGN PERSON	NEL EACH OFFICE	
1095 Chaplin Rd., Ste. 200 Mc	organtown,	WV 26501 / Herb	ert Pars	ons / 10			
8. NAMES OF PRINCIPAL OFFICERS	S OR MEMBE	RS OF FIRM	8a. NAME	, TITLE, & TELE	PHONE NUMB	BER - OTHER PRINCI	PALS
Michael D. Hritz, PE - CEO						President - 304-98	
John C Dieffenbauch, PE - CFG	0 / Vice P	resident	Eric Ste	wart, PE - Vice	President	of Engineering 3	304-985-5555
9. PERSONNEL BY DISCIPLINE							
<u>ADMINISTRATIVE</u>		LOGISTS	$\frac{2}{3}$	LANDSCAPE ARCH			ENGINEERS
ARCHITECTS BIOLOGIST	_	NOMISTS	$\frac{\overline{3}}{2}$	MECHANICAL ENG		8SURVEYORS2TRAFFIC EN	
		CTRICAL ENGINEERS	$\frac{2}{3}$	MINING ENGIN			GINEERS
8 CADD OPERATORS	_	IRONMENTALISTS		PHOTOGRAMMETR	ISTS	OTHER	
CHEMICAL ENGINEERS	EST	IMATORS		PLANNERS:			
8     CIVIL ENGINEERS       4     CONSTRUCTION		LOGISTS		N/REGIONAL			
_	_	TORIANS	<u> </u>	SANITARY	ENGINEERS	65 TOTAL PERS	ONNET
INSPECTORS	<u>3</u> HYD.	ROLOGISTS	2	COLLC ENCLINEE	DC	65 TOTAL PERS	ONNEL
<u>5</u> DESIGNERS <u>4</u> DRAFTSMEN			_3	SOILS ENGINEER	KS		
<u>4</u> DRAFTSMEN			— W	SPECIFICATION RITERS			
TOTAL NUMBER OF WV REGIS	STERED PRO	FESSIONAL ENGINE			4		
*RPEs other than Civil a				-	hat qualif	ies them to	
supervise and perform the	-				•		
10. HAS THIS JOINT-VENTURE WOR	RKED TOGET	HER BEFORE?	X YES	□ NO			

11. OUTSIDE KEY CONSULTANTS/SUB-CONSU	LTANTS ANTICIPATED TO BE USED. Attach "AML	Consultant Qualification Questionnaire".
NAME AND ADDRESS:	SPECIALTY:	WORKED WITH BEFORE
Novel Geo-Environmental, Inc. (NGE)	Geotechnical Engineering	
650 MacCorkle Ave.	0 0	<u>_X</u> _Yes
St. Albans, WV 25108		No
NAME AND ADDRESS:	SPECIALTY:	WORKED WITH BEFORE
National Right of Way		
1400 Johnson Avenue, Suite 1C	Realty & Title Agent	Yes
Bridgeport, WV 26330		X No
NAME AND ADDRESS:	SPECIALTY:	WORKED WITH BEFORE
THE THE TEDILESS.		
		Yes
		N
NAME AND ADDRESS:	SPECIALTY:	No WORKED WITH BEFORE
NAME AND ADDRESS.	SFECIALIT.	WORKED WITH BEFORE
		Yes
NAME AND ADDRESS:	SPECIALTY:	No WORKED WITH BEFORE
NAME AND ADDRESS:	SPECIALIT:	WORKED WITH BEFORE
		Yes
MANTE AND ADDRESS.		
NAME AND ADDRESS:	SPECIALTY:	WORKED WITH BEFORE
		Yes
		No
NAME AND ADDRESS:	SPECIALTY:	WORKED WITH BEFORE
		Yes
		No
NAME AND ADDRESS:	SPECIALTY:	WORKED WITH BEFORE
		Yes
1		
		No
NAME AND ADDRESS:	SPECIALTY:	WORKED WITH BEFORE
1		Yes
1		105
		No

12.	Α.	Is your firm's personnel experienced in Abandoned Mine Lands Remediation/Mine Reclamation Engineeri	ng?
	YES	Description and Number of Projects: Two current AML projects: Weston (Curtis) Landslide and Upland	
		Harrison AMD & Drainage; and key personnel have previous AML experience and knowledge.	
	NO		
	в.	Is your firm experienced in Soil Analysis?	
	YES	Description and Number of Projects: Over 100 projects conducting soils analysis in support of water	
		quality and design.	
	NO		
с.	Is y	our firm experienced in hydrology and hydraulics?	
	YES	Description and Number of Projects: Over 100 projects with storm water analysis, sediment and	
		impoundment facilities and selenium treatment facilities.	
	NO		
D.	Does	your firm produce its own Aerial Photography and Develop Contour Mapping?	
	YES	Description and Number of Projects: Over 200 projects that utilized aerial photography & contour map	oping.
	NO		
E. eval		our firm experienced in domestic waterline design? (Include any experience your firm has in of aquifer degradation as a result of mining.)	
	YES	Description and Number of Projects: Ten projects in recent years associated with domestic waterline	design.
NO			
F. Eval		our firm experienced in Acid Mine Drainage and Abatement Design?	
	YES	Description and Number of Projects: No active or recent projects, however, several key personnel on	this
		proposal have AMD experience and knowledge.	
NO			

<ol> <li>PERSONAL HISTORY STATEMENT OF PRINCIPALS AND ASSOCIATES RESPONSIBLE FOR AML PROJECT DESIGN (Furnish complete data but keep to essentials)</li> </ol>							
NAME & TITLE (Last, First, Middle Int.)		YEARS OF EXPERIENCE					
Parsons, Herbert L. President	YEARS OF AML DESIGN EXPERIENCE:		YEARS OF DOMESTIC WATERLINE DESIGN				
	5+	10+	EXPERIENCE: 20+				
Brief Explanation of Responsibilitie	5						
Mr. Parsons will serve as the project coordinator and professional charge. With over 20 years experience in civil							
engineering and survey, Mr. Parsons l	nas developed a broad experien	nce in the public and private	sectors and has lead				
teams on complex projects that has r	equired coordination of multi	ple disciplines, agencies and	stakeholders. Examples				
of his technical competency include		r management, road design and	survey experience.				
EDUCATION (Degree, Year, Specializat	ion)						
Bachelor of Science, 1994, Civil En	gineering						
MEMBERSHIP IN PROFESSIONAL ORGANIZAT		REGISTRATION (Type, Year, Sta					
WV Society of Professional Surveyors West Virginia Gas and Oil Associatio							
West Viiginia Gas and Oli Associatio	SII (GO-WV)		, 2010 NO, 2010 IN, 2017 VN				
<ol> <li>PERSONAL HISTORY STATEMENT OF PR data but keep to essentials)</li> </ol>	INCIPALS AND ASSOCIATES <b>RESPO</b>	NSIBLE FOR AML PROJECT DESIGN	(Furnish complete				
NAME & TITLE (Last, First, Middle Int.)		YEARS OF EXPERIENCE					
Stewart, Eric N.	YEARS OF AML DESIGN EXPERIENCE:	YEARS OF AML RELATED DESIGN EXPERIENCE:	YEARS OF DOMESTIC WATERLINE DESIGN				
Vice President of Engineering	0	10+	EXPERIENCE: 5+				
Brief Explanation of Responsibilitie	S						
With 20 years of experience in civil a	and environmental engineering f	ield and 16 years of project ma	nagement experience, Mr.				
Stewart is assigned professional charg	e and is responsible for all a	spects of engineering and desig	n. He coordinates				
procedures as well as works closely wi	procedures as well as works closely with clients and regulatory agencies to ensure D&H is at the forefront of design and						
regulatory adherence.							
EDUCATION (Degree, Year, Specializat	ion)						
Bachelor of Science, 2003, Civil Engi	neering						
MEMBERSHIP IN PROFESSIONAL ORGANIZAT		REGISTRATION (Type, Year, Sta					
West Virginia Gas and Oil Association Pennsylvania Independent Oil and Gas		Professional Engineer: 2007 VA 2018 PA / 2019 OH/ 2023 TN/ 20					

<ol> <li>PERSONAL HISTORY STATEMENT OF PRINCIPALS AND ASSOCIATES RESPONSIBLE FOR AML PROJECT DESIGN (Furnish complete data but keep to essentials)</li> </ol>							
NAME & TITLE (Last, First, Middle Int.)		YEARS OF EXPERIENCE					
Martin, Jordan L. Project Manager	YEARS OF AML DESIGN EXPERIENCE:	YEARS OF AML RELATED DESIGN EXPERIENCE: 5+	YEARS OF DOMESTIC WATERLINE DESIGN EXPERIENCE: 5+				
Brief Explanation of Responsibilitie	S	•					
With over ten years experience, Mr. Martin has gained valuable experience in civil, environmental and transportation							
engineering. Mr. Martin is one of the	lead project design engineers	and project managers. He has a	ccumulated a broad				
range of expereince in regulatory plan	ning, site construction and des	sign. Throughout his career he	has gained valuable				
experience in transportation, environ	mental compliance, water resour	rces and geotechnical in OH, PA	A and WV.				
EDUCATION (Degree, Year, Specializat	-						
Bachelor of Science, 2012, Civil Engi Associates of Science, 2010, Computer							
MEMBERSHIP IN PROFESSIONAL ORGANIZAT	IONS	REGISTRATION (Type, Year, St	ate)				
		Professional Engineer: 2020 WV					
<ol> <li>PERSONAL HISTORY STATEMENT OF PR data but keep to essentials)</li> </ol>	INCIPALS AND ASSOCIATES RESPO	NSIBLE FOR AML PROJECT DESIGN	(Furnish complete				
NAME & TITLE (Last, First, Middle Int.)		YEARS OF EXPERIENCE					
Osborn, James R. Project Manager	YEARS OF AML DESIGN EXPERIENCE:	EXPERIENCE:	YEARS OF DOMESTIC WATERLINE DESIGN EXPERIENCE:				
	5	15+	EXPERIENCE: 5+				
Brief Explanation of Responsibilitie	S						
With more than 20 years experience, M	r. Osborne has a diverse range	of experience in the field of	mining, architecture,				
civil and structural engineering whic	h includes strip mine permittir	ng and mapping, planning and fe	asibility studies,				
construction estimates, environmental	permitting and retaining wall (	design. As a project manager, M	Mr. Osborne will oversee				
all aspects of the project development including client meetings, staff coordination and quality assurance.							
EDUCATION (Degree, Year, Specializat							
Bachelor of Science, 2010 Engineering Technology Associates of Applied Science, 1999, Design and Drafting Technology							
MEMBERSHIP IN PROFESSIONAL ORGANIZAT	IONS	REGISTRATION (Type, Year, St	ate)				
		Professional Engineer: 2020 V Register Architect: 2017 MD/					

<ol> <li>PERSONAL HISTORY STATEMENT OF PRINCIPALS AND ASSOCIATES RESPONSIBLE FOR AML PROJECT DESIGN (Furnish complete data but keep to essentials)</li> </ol>						
NAME & TITLE (Last, First, Middle Int.)		YEARS OF EXPERIENCE				
Bostic, Brennan L. Project Manager	YEARS OF AML DESIGN EXPERIENCE:	-	YEARS OF DOMESTIC WATERLINE DESIGN EXPERIENCE: 5+			
Brief Explanation of Responsibilitie	S		•			
Mr. Bostic has accumulated over 10 ye	ears experience in mine permitt	ing, civil and environmental en	ngineering. Mr. Bostic			
is one of the lead project design eng	ineers and project managers. H	e has a broad range of experie	nce in regulatory,			
planning, site construction and des	ign.					
EDUCATION (Degree, Year, Specializat						
Bachelor of Science, 2012, Civil Eng Associate of Applied Science, 2010,						
MEMBERSHIP IN PROFESSIONAL ORGANIZAT	IONS	REGISTRATION (Type, Year, St	ate)			
		Professional Engineer: VA 2021 / WV 2022				
13. PERSONAL HISTORY STATEMENT OF PR	TNCIDALS AND ASSOCIATES DECDO	NGTRIE FOR AMI DROTECT DESIGN	(Furnish complete			
data but keep to essentials)	INCITALS AND ASSOCIATES MORE	NOTED FOR AND PRODUCT DESIGN	(rumish comprete			
NAME & TITLE (Last, First, Middle Int.)		YEARS OF EXPERIENCE				
Bailes, Brent K.	YEARS OF AML DESIGN EXPERIENCE:	YEARS OF AML RELATED DESIGN EXPERIENCE:	YEARS OF DOMESTIC WATERLINE DESIGN			
Project Manager	0	15+	EXPERIENCE: 10+			
Brief Explanation of Responsibilitie	5					
With more than 10 years of project m	anagement experience in civil	design, Mr. Bailes has devel	oped a broad base and			
extensive project development with p	oublic and private sector clie	nts. He has lead teams of des	igners on complex			
projects that require coordination o	f disciplines, technical stud	ies and environmental permitt	ing.			
EDUCATION (Degree, Year, Specializat	ion)					
Bachelor of Science, 2005, Landscape	Architecture					
MEMBERSHIP IN PROFESSIONAL ORGANIZAT	IONS	REGISTRATION (Type, Year, St	ate)			

<ol> <li>PERSONAL HISTORY STATEMENT OF PRINCIPALS AND ASSOCIATES RESPONSIBLE FOR AML PROJECT DESIGN (Furnish complete data but keep to essentials)</li> </ol>						
NAME & TITLE (Last, First, Middle Int.)		YEARS OF EXPERIENCE				
Attardi, Vincent J. Environmental Services Manager	YEARS OF AML DESIGN EXPERIENCE:	YEARS OF AML RELATED DESIGN EXPERIENCE: 20+	YEARS OF DOMESTIC WATERLINE DESIGN EXPERIENCE: 5+			
Brief Explanation of Responsibilitie	3					
Mr. Attardi has over 40 years experien	ce conducting environmental and	d ecological investigations. As	the environmental			
services manager, Mr. Attardi has over	seen more than 150 environmenta	l investigations. A leading exp	pert in project permitting			
under Sections 404 & 401 of the Clean	Water Act (CWA). He is proficie	ent in wetland and stream deline	eation, endangered			
species habitat assessments, botanical		EPA documents and other natural	resource investigations.			
EDUCATION (Degree, Year, Specializat						
Bachelor of Science, 1981, Marine Sci Master of Science, 1992, Biology	ence / Biology					
MEMBERSHIP IN PROFESSIONAL ORGANIZAT	IONS	REGISTRATION (Type, Year, Sta	ate)			
Society of Wetland Scientist Pennsylvania Association of Sewage En:	forcomont Officers	Sewage Enforcement Officer: 20	015. PA			
Pennsylvania Association of Sewaye En	torcement orricers	bewage Enforcement officer. 20	010, IN			
<ol> <li>PERSONAL HISTORY STATEMENT OF PR data but keep to essentials)</li> </ol>	INCIPALS AND ASSOCIATES <b>RESPO</b>	NSIBLE FOR AML PROJECT DESIGN	(Furnish complete			
NAME & TITLE (Last, First, Middle Int.)		YEARS OF EXPERIENCE	-			
Littler, Jason H.	YEARS OF AML DESIGN EXPERIENCE:	YEARS OF AML RELATED DESIGN EXPERIENCE:	YEARS OF DOMESTIC WATERLINE DESIGN			
Survey Services Manager	5+	10+	EXPERIENCE: 0			
Brief Explanation of Responsibilitie	3					
With more than 15 years of project man	nagement experience in civil en	gineering and survey, Mr. Littl	er has lead teams on a			
variety of complex projects. Specific	areas of focus include surveyi	ng renewable energy & conventio	onal energy, utilities &			
transportation. He has been responsibl	e charge on multiple survey pro	ojects including ALTA/ASCM titl	e survey and boundary			
survey.						
EDUCATION (Degree, Year, Specializat	-					
Bachelor of Science, 1996, Engineering Technology and Survey Associates of Science, 1995, Civil Engineering						
MEMBERSHIP IN PROFESSIONAL ORGANIZAT	IONS	REGISTRATION (Type, Year, Sta	ate)			
West Virginia Society of Professional	Surveyors	Professional Surveyor: 2019 WV	/ 2022 PA			

<ol> <li>PERSONAL HISTORY STATEMENT OF PR data but keep to essentials)</li> </ol>	INCIPALS AND ASSOCIATES RESPO	NSIBLE FOR AML PROJECT DESIGN	(Furnish complete		
NAME & TITLE (Last, First, Middle Int.)		YEARS OF EXPERIENCE			
Smith, Robyn E. Construction Services Manager	YEARS OF AML DESIGN EXPERIENCE: 5+	YEARS OF AML RELATED DESIGN EXPERIENCE: 25+	YEARS OF DOMESTIC WATERLINE DESIGN EXPERIENCE: 5+		
Brief Explanation of Responsibilitie	S		•		
Mr. Smith has over 35 years experienc	e in the civil, mining and con:	struction management fields. As	the construction manager,		
Mr. Smith is responsible for the manag	gement of construction services	including construction complia	ance, inspections,		
construction management, construction	sequencing and optimization, c	ontractor management, project m	nanagement and project		
completion of the construction phase.					
EDUCATION (Degree, Year, Specializat	ion)				
Bachelor of Science, 1994, Mining Eng	ineering				
MEMBERSHIP IN PROFESSIONAL ORGANIZAT	IONS	REGISTRATION (Type, Year, St	ate)		
<ol> <li>PERSONAL HISTORY STATEMENT OF PR data but keep to essentials)</li> </ol>	INCIPALS AND ASSOCIATES RESPO	NSIBLE FOR AML PROJECT DESIGN	(Furnish complete		
NAME & TITLE (Last, First, Middle Int.)		YEARS OF EXPERIENCE			
Hritz, Michael D. CEO / QA/QC	YEARS OF AML DESIGN EXPERIENCE: 3+	YEARS OF AML RELATED DESIGN EXPERIENCE: 10+	YEARS OF DOMESTIC WATERLINE DESIGN EXPERIENCE: 25+		
Brief Explanation of Responsibilitie	3	·			
Mr. Hritz is responsible for overseein	ng and assuring quality of deli	verable. As assigned profession	nal charge, Mr. Hritz		
provides an independent review of del	iverables. The process assures	unbiased results and quality	deliverables.		
EDUCATION (Degree, Year, Specializat	ion)				
Bachelor of Science, 1991, Civil Engi	neering				
		REGISTRATION (Type, Year, St	ate)		
MEMBERSHIP IN PROFESSIONAL ORGANIZATIONSREGISTRATION (Type, Year, State)West Virginia Gas and Oil Association (GO-WV) Pennsylvania Independent Oil and Gas Association (PIOGA)Professional Engineer: 1997 PA/ 1999 WV/ 2013 NC					

<ol> <li>PERSONAL HISTORY STATEMENT OF PRINCIPALS AND ASSOCIATES RESPONSIBLE FOR AML PROJECT DESIGN (Furnish complete data but keep to essentials)</li> </ol>								
NAME & TITLE (Last, First, Middle Int.)		YEARS OF EXPERIENCE						
Brown, Kelly J. Environmental Scientist	YEARS OF AML DESIGN EXPERIENCE: 0+	YEARS OF AML RELATED DESIGN EXPERIENCE: 5+	YEARS OF DOMESTIC WATERLINE DESIGN EXPERIENCE: 0					
Brief Explanation of Responsibilities								
Ms. Brown will complete necessary fi	eld work and reporting for th	nis project including stream/w	etland delineation,					
habitat assessments, prepare biologi	cal inventories and NEPA docu	umentation and permit applicat	ions as needed.					
EDUCATION (Degree, Year, Specializat								
Masters of Science, 2019, Agricultur	al Natural Resources and Desi	gn						
Bachelor of Science, 2009, Biology								
MEMBERSHIP IN PROFESSIONAL ORGANIZAT	IONS	REGISTRATION (Type, Year, Sta	ate)					
<ol> <li>PERSONAL HISTORY STATEMENT OF PR data but keep to essentials)</li> </ol>	INCIPALS AND ASSOCIATES RESPO	NSIBLE FOR AML PROJECT DESIGN	(Furnish complete					
NAME & TITLE (Last, First, Middle Int.)		YEARS OF EXPERIENCE						
Carpenter, Stacy A.	YEARS OF AML DESIGN EXPERIENCE:	YEARS OF AML RELATED DESIGN EXPERIENCE:	YEARS OF DOMESTIC WATERLINE DESIGN					
Survey Project Manager	5+	5+	EXPERIENCE: 0					
Brief Explanation of Responsibilitie	3							
Mr. Carpenter has accumulated more	than 20 years of survey experi	ience. As the survey project m	manager, Mr. Carpenter					
will serve as a liaison between clie	nts, agencies, subcontractors	, and the survey team for all	survey related project					
tasks. He will manage the survey re	lated tasks to ensure quality	and efficiency and provide ov	versight to the survey					
team.								
EDUCATION (Degree, Year, Specialization)								
MEMBERSHIP IN PROFESSIONAL ORGANIZAT	IONS	REGISTRATION (Type, Year, Sta	ate)					

<ol> <li>PERSONAL HISTORY STATEMENT OF PR data but keep to essentials)</li> </ol>	INCIPALS AND ASSOCIATES RESPO	NSIBLE FOR AML PROJECT DESIGN	(Furnish complete
NAME & TITLE (Last, First, Middle Int.)		YEARS OF EXPERIENCE	
Durtisky, Gabriella L. Construction Coordinator	YEARS OF AML DESIGN EXPERIENCE:	YEARS OF AML RELATED DESIGN EXPERIENCE: 5+	YEARS OF DOMESTIC WATERLINE DESIGN EXPERIENCE: 0
Brief Explanation of Responsibilitie	3	•	•
Ms. Duritsky will serve as the const	cruction coordinator. As the	construction coordinator, Ms.	. Duritsky will provide
oversight of the inspectors performa	nce, provide weekly field vis	its and provide updates of pr	oject construction
status to the project coordinator.			
EDUCATION (Degree, Year, Specializat	ion)		
Associates of Science, 2010, Animal	Science		
MEMBERSHIP IN PROFESSIONAL ORGANIZAT	IONS	REGISTRATION (Type, Year, St.	ate)
<ol> <li>PERSONAL HISTORY STATEMENT OF PR data but keep to essentials)</li> </ol>	INCIPALS AND ASSOCIATES RESPO	NSIBLE FOR AML PROJECT DESIGN	(Furnish complete
NAME & TITLE (Last, First, Middle Int.)		YEARS OF EXPERIENCE	
	YEARS OF AML DESIGN EXPERIENCE:	YEARS OF AML RELATED DESIGN EXPERIENCE:	YEARS OF DOMESTIC WATERLINE DESIGN EXPERIENCE:
Brief Explanation of Responsibilitie	S	•	
-			
EDUCATION (Degree, Year, Specializat	ion)		
MEMBERSHIP IN PROFESSIONAL ORGANIZAT	IONS	REGISTRATION (Type, Year, St.	ate)

14. PROVIDE A LIST OF SOFTWARE AND EQUIPMENT AVAILABLE IN THE PRIMARY OFFICE WHICH WILL BE USED TO COMPLETE AML DESIGN SERVICES
Autodesk AEC Software (AutoCAD Map 2022, Civil 3D 2022)
Carlson Software
Microstation V8i Select Series 4
InRoads Select Series 2
HydroCAD
HY8
ESRI Arcmap 10.5
Trimble Business Center
Trimble Path Finder Office
Adobe Acrobat Standard
Microsoft Office
Pix4D
UGCS
Timble R-8, R-10 and R-12 GPS's
Trimble S5 and S6 Robotic Total Station
Nicon Total Station
Topcon Total Station

14. PROVIDE A LIST OF SOFTWARE AND EQUIPMENT AVAILABLE IN THE PRIMARY OFFICE WHICH WILL BE USED TO COMPLETE AML DESIGN SERVICES
Leica Total Station
Sensefly eBee Plus Fixed Wing UAV
DJI Inspire 2 Multirotor UAV
Parrot Anafi Multirotor UAV
Timble Geoexplorer GPS
Water Dept Gauge
Flow Meter
Water Quality Meters
Infiltrometer
Troxler 4590e gauge
AMD Treat 5.0 Plus
Ream Slop Stability

15. CURRENT ACTIVITIES ON WHICH YOUR FIRM IS THE DESIGNATED ENGINEER OF RECORD					
PROJECT NAME, TYPE AND LOCATION	NAME AND ADDRESS OF OWNER	NATURE OF YOUR FIRM'S RESPONSIBILITY	ESTIMATED CONSTRUCTION COST	PERCENT COMPLETE	
2022 AML Contract 7 - Weston (Curtis) Landslide Weston, WV	WV DEP - Office of Abandoned Mine Lands & Reclamation Bridgeport, WV	Engineering design, environmental, realty, survey & construction management.	\$820 <b>,</b> 350	30%	
2022 AML Contract 7 - Upland Run(Harrison) AMD & Drainage Weston, WV	WV DEP - Office of Abandoned Mine Lands & Reclamation Bridgeport, WV	Engineering design, environmental, realty, survey & construction management.	\$713,228	30%	
US Route 33 Repave Roadway Construction Upshur County, WV	JF Allen Company 2133 Old Weston Road Buckhannon, WV	Engineering Design and Permitting, Survey Layout & Mobile LiDar Scanning Services.	\$11,000,000	30%	
2023 AGS and SGS Slip Repair Slip Repair Permitting Various Counties, WV	DT Midstream One Energy Plaza Detroit, MI	Storm water permitting, environmental field investigations.	N/A	20%	
2023 Stockpile UAV Survey Flight mapping Monongalia County, WV	Longview Power, LLC 1000 Fort Martin Industrial Park Road Maidsville, WV	Volume survey, aerial data collection, flight mapping	N/A	50%	
NV113 Well Site Engineering Services Air Bridge Design Greene County, PA	CNX Gas Company, LLC 1000 CONSOL Energy Dr. Canonsburg, PA	Civil and structural engineering design of air bridge.	\$75,000	75%	
Morris to McQuay Pipeline Highwall Remediation Greene County, PA	CNX Gas Company, LLC 1000 CONSOL Energy Dr. Canonsburg, PA	Site & traffic maintenance, construction inspection.	\$500 <b>,</b> 000	95%	
TOTAL NUMBER OF PROJECTS: TOTAL ESTIMATED CONSTRUCTION COSTS: \$					

15. CURRENT ACTIVITIES ON WHICH YOUR FIRM IS THE DESIGNATED ENGINEER OF RECORD					
PROJECT NAME, TYPE AND LOCATION	NAME AND ADDRESS OF OWNER	NATURE OF YOUR FIRM'S RESPONSIBILITY	ESTIMATED CONSTRUCTION COST	PERCENT COMPLETE	
2023 Survey & Design Services Pipeline Replacement Various locations, WV	Hope Gas, Inc. 8151 Webster Road Summersville, WV	Pipeline survey and design of replacement pipeline.	Varies	85%	
2023 Landslide Plans Williams Slip Repair Various Locations, WV	Williams Ohio Valley Midstream 200 Commerce Drive Pittsburgh, PA	Engineering and environmental services for landslide slip repairs.	Varies	80%	
2023 Magnetometer & Anomaly Survey Various Locations, WV & PA	EQT Production 400 Woodcliff Drive Canonsburg, PA	UAV investigation of abandoned gas wells.	Varies	10%	
Morgantown Connector Environmental Permitting Marion / Mon County, WV	Private	Environmental Permitting and Inspection Services	\$50,000,000	25%	
MAJ10 Retaining Wall Engineering design Marshall County, WV	CNX Gas Company, LLC 1000 CONSOL Energy Dr. Canonsburg, PA	Civil, survey and structural design of retaining wall	\$950 <b>,</b> 000	75%	
NV-113 Bridge Civil Design Greene County, PA	CNX Gas Company, LLC 1000 CONSOL Energy Dr. Canonsburg, PA	Civil, survey, permitting, structural design 30' span bridge.	\$1,250,000	75%	
DTM Slope Repairs Slope repair & permitting Various Locations , WV	DT Midstream One Energy Plaza Detroit, MIT	Engineering and environmental services for landslide slip repairs	Varies	50%	
	5: g on multiple projects, ample of recent projects	for the	ATED CONSTRUCTION COSTS:	Ş	

16. CURRENT ACTIVITIES ON WHICH YOUR FIRM IS SERVING AS A SUB-CONSULTANT TO OTHERS					
PROJECT NAME, TYPE AND LOCATION	NATURE OF FIRMS RESPONSIBILITY	NAME AND ADDRESS OF OWNER	ESTIMATED COMPLETION DATE	ESTIMATED CONSTRUCTION COST	
				ENTIRE PROJECT	YOUR FIRMS RESPONSIBILITY
CFX - WV 16 - Pinevilleville Transportation Wyoming County, WV	Engineering design and survey services.	TRC Engineering 135 Corporate Center Drive Scott Depot, WV	12/2023	Unknown	\$250 <b>,</b> 000
NV110 Waterline Inspection Services Greene County, PA	Construction management oversight inspection	NGE, Inc. 171 Montour Run Road Moon Township, PA	2023	Unknown	\$55 <b>,</b> 000


17. COMPLETED WORK WITHIN LAST 5 YEARS ON WHICH YOUR FIRM WAS THE DESIGNATED ENGINEER OF RECORD					
PROJECT NAME, TYPE AND LOCATION	NAME AND ADDRESS OF OWNER	ESTIMATED CONSTRUCTION COST	YEAR	CONSTRUCTED (YES OR NO)	
EQT WV Waterline System Waterline Project Marion & Wetzel Counties, WV	EQT Production 400 Woodcliff Drive Canonsburg, PA	\$16 Million	2021- 2022	No	
Dominion Survey & Design Services Oil & Gas Various Counties, WV	Dominion Energy WV 8151 Webster Road Summersville, WV	Unknown	2020- 2022	Yes	
Uppers Decker's Creek Dam Rehabilitation Preston County, WV	Triton Construction, Inc. 47443 National Rd., Ste 3 St. Clairsville, OH	Unknown	2020	Yes	
Premier Nissan Land Development Monongalia County, WV	Premier Nissan Automotive Group 5392 University Town Center Drive Morgantown, WV	1.2 Million	2019- 2022	Үез	
EQT (50+) Well Pad Projects / Oil & Gas Various counties: PA & WV	EQT Production 400 Woodcliff Drive Canonsburg, PA	Varies	2016- 2022		
CNX (150+) Well Pad Projects / Oil & Gas Various counties: PA & WV	CNX Gas Company, LLC 1000 Consol Energy Drive Canonsburg, PA	Varies	2012- 2022		
CNX Pipeline Design and Modification (30+ miles) Various counties: PA & WV	CNX Midstream Operating Group 1000 Consol Energy Drive Canonsburg, PA	Varies	2014- 2022`		
Landslide Plans Williams Slip Repair Various Locations: WV	Williams Ohio Valley Midstream 200 Commerce Drive Pittsburgh, PA	Varies	2019- 2022	Yes	

18. COMPLETED WORK W	ITHIN LAST 5 YEARS ON WHI	ICH YOUR FIRM HAS BEEN A SUB-COM	NSULTANT	TO OTHER FIRMS	(INDICATE PHASE
	YOUR FIRM WAS RESPONSIBLE	- /			
PROJECT NAME, TYPE	NAME AND ADDRESS	ESTIMATED CONSTRUCTION COST	YEAR	CONSTRUCTED	FIRM ASSOCIATED
AND LOCATION	OF OWNER	OF YOUR FIRM'S PORTION		(YES OR NO)	WITH
CFX, WV16 to	WV DOH	\$800,000	0.001		TRC Engineering
Mullens #1		\$600,000	2021 - 2022	No	11.0 Lug1
Transportation			2022	NO	
McDowell/Wyoming, WV					
Goodson Street Bridge	City of Bristol, VA	\$36,000			Whitman,
Structure /	-		2021	No	Requardt &
Transportation				NO	Associates
Bristol, VA					
Oak Street					
Structure /	City of Bristol, VA	\$36,000	2021	No	Whitman,
Transportation					Requardt &
Bristol, VA					Associates
MLK, Jr. Blvd.					
Transportation	City of Bristol, VA	\$60,000	2021	No	Whitman,
Bristol, VA	0101 01 D11101, 111			no l	Requardt & Associates
					ASSociates
Stuart Recreation					
Waterline Design /	USFS	\$17,000	2019-	Yes	
Permitting		+1,,001	2021	Ies	AJ Burk
Randolph County, WV					
Hampshire Gas					Ryan
Pipeline Replacement	Hampshire Gas	254 000	2019	Yes	Environmental, LLC
Oil & Gas	Hamponite Gao	\$54,000			Liiv Homeonoar, Lee
Hampshire County, WV					
		information or description of re		supporting your	firm's
qualifications to per	form work for the West Vi	irginia Abandoned Mine Lands Pro	ogram.		
20. The foregoing is	a statement of facts.				
Signature: Kulut J. Pan					
Signature: NUM (1. 100	~~~~	Title: <u>President</u>		Date: 08/2	23/2023
Printed Name: <u>Herbert</u>	L. Parsons, III PE, PLS				

18. COMPLETED WORK WITHIN LAST 5 YEARS ON WHICH YOUR FIRM HAS BEEN A SUB-CONSULTANT TO OTHER FIRMS (INDICATE PHASE OF WORK FOR WHICH YOUR FIRM WAS RESPONSIBLE)						
PROJECT NAME, TYPE AND LOCATION	NAME AND ADDRESS OF OWNER	ESTIMATED CONSTRUCTION COST OF YOUR FIRM'S PORTION	YEAR	CONSTRUCTED (YES OR NO)	FIRM ASSOCIATED WITH	
Gerald R Freeman Bridge, Geotechnical Investigation, Braxton Co, WV	WV Department of Highways Charleston, WV	\$5,000,000	2019	In Process	Mead and Hunt	
Parkersburg Flood Wall and Levee, Geotechnical Investigation, Parkersburg, WV	City of Parkersburg	Unknown	2019	No	Mead and Hunt	
Runway improvements Geotechnical Investigation, Wood County, WV	Mid-Ohio Valley Regional Airport	Unknown	2019	Yes	Michael Baker International	
North Central WV Airport Development, Geotechnical Investigation, Bridgeport, WV	North Central WV Airport Bridgeport, WV	Unknown	2020	In Progress	The Thrasher Group	
Owl Creek Highwall Geotechnical Investigation Monongalia Co, WV	WVDEP	Unknown	2021	No	The Thrasher Group	
Gimlett Hollow Overpass, Geotechnical Investigation Huntington, WV	WV Department of Highways Charleston, WV	Unknown	2022	No	Mead & Hunt	
19. Use this space to provide any additional information or description of resources supporting your firm's qualifications to perform work for the West Virginia Abandoned Mine Lands Program.						
20. The foregoing is Signature: <u>John</u> Printed Name: <u>John</u>	a statement of facts. 5. Atting to E. Nottingham	, Title: President	(NGE)	Date: <u>August</u>	21, 2023	

NOTE: THIS DOCUMENT WILL BECOME VOID AFTER DECEMBER 31 IN CALENDAR YEAR OF DATE HEREON.

	ITHIN LAST 5 YEARS ON WHI YOUR FIRM WAS RESPONSIBLE	ICH YOUR FIRM HAS BEEN A SUB-CON S)	ISULTANT	TO OTHER FIRMS	(INDICATE PHASE
PROJECT NAME, TYPE AND LOCATION	NAME AND ADDRESS OF OWNER	ESTIMATED CONSTRUCTION COST OF YOUR FIRM'S PORTION	YEAR	CONSTRUCTED (YES OR NO)	FIRM ASSOCIATED WITH
Clear Water Treatment Facility Site Acquisition Doddridge County, WV	Antero Resources 1615 Wynkoop St Denver, Co 80202	Unknown	2018-20	9 Yes	Antero Midstream
Acquisition of approx. 150 miles of gathering and compression pipelines in various counties in WV.	Antero Midstream 535 White Oaks Blvd Bridgeport, WV 26330	Unknown	2022	Yes	Antero Midstream
Energy plant site acquisition Doddridge County, WV	Competitive Power Ventures 50 Braintree Hill Park Braintree, MA 02184	Unknown	2021	No	CPV 50 Braintree Hill Park Braintree, MA 02184
Torry's Peak Compressor Site acquisition Wetzel County, WV	Antero Midstream 535 White Oaks Blvd Bridgeport, WV 26330	Unknown	2022	Yes	Antero Midstream
River Road Repair WVDOH Road Relocation Slip Repair Project Monongalia Co, WV	FirstEnery (WVDOH Project) 350 Middletown Road Fairmont, WV	Unknown	2022	Yes	FirstEnery
Young Life Complex Electric Service Easement Acquisitions Nicholas County, WV		Unknown	2020	Yes	FirstEnergy
qualifications to per National Right of Wa	form work for the West Vi ay Land Service, LLC is a	Information or description of re rginia Abandoned Mine Lands Pro full service land company with er outreach, engineering suppor	ogram. 12 years	s experience in	WV. Services
20. The foregoing is . Signature: <u>Ann Z</u> Printed Name: <u>Ann Da</u>	Pavey	Title: President (NRC	DW)	Date: August	20, 2023



# AML RELATED PROJECT EXPERIENCE MATRIX

AML and RELATED PROJ	ECT EXPER	IENCE MATE	RIX																						
		Additional Info Provided in Section (s)						PROJ	ECT EXPE	RIENCE	REQUIRE	MENTS						PF	PRIMARY STAFF PARTICIPATION/CAPACITY *** M=Management P=Professional						
DDO IFOT	Exp. Basis C Corp. P Personnel	Section (s)	Abandoned Surface Mine Reclamation	Abandoned Deep Mine Reclamation	Portal/Shaft Closure	Hydrologic/Hydraulic Design/Eval.	Remining Evaluation	Mine/Refuse Fire Abatement	Subsidence Investigation Mitigation	Hazardous Waste Disposal	Project Specifications	Water Quality Evaluation/Mitigation/ Replacement	Construction Inspection/ Management	Water Treatment	Equipment/Structure Removal	Stream Restoration	Geotechnical/Stability	Herbert L. Parsons, PE, PLS	Eric N. Stewart, PE	Jason Littler, PLS	Robyn Smith	Vincent Attartdi	Other D&H Personnel		
AML Contract 7 - Weston (Curtis) Landslide	C & P			Х							х	х	Х				Х	М	Р	М	Р	Р	Р		
AML Contract 7 - Upland Run (Harrison) AMD & Drainage	C & P			х		х					х	х	х			х	х	М	Р	М	Р	Р	Р		
Survey Streams	C & P			Х					Х									M & P		M&P			Р		
Holding Pond Treatment	C & P											Х		х								M&P	Р		
Water Sampling Collection	C & P			Х								Х		Х								M&P	Р		
WV DEP AML - Saul's Run Landslide	Р					х					Х						Х	Р		Р					
WV DEP - Tubs Run Highwall and Refuse Phase I	Р		х			х					х						х	Р		Р					
WV DEP - Sandy Run Highway Portals	Р		Х	Х	х	Х					Х						Х	Р		Р					
WV DEP AML - Pageton Portals	Р				х	Х					Х						Х	Р		Р					
WV DEP - Hampton No	Р					х					х						Х	Р		Р					
Four Maintenance WV DEP AML - Church Creek / Manown Highwall	Р		х			х					х						Х	Р		Р					
CONSOL - PA Legacy Operations	C & P					х						х	х	х	х								Р		
ERP - Martinka Complex	C & P											Х	х	Х	Х				М				Р		
EQT - Tuna Nut Well Pad	C&P	Х							х				Х								М		Р		
EQT - Haymaker Well Pad	C&P	х							х				х								М		Р		
EQT - Taco Cat	C&P	Х							Х				Х								М		Р		
Humphrey Impoundment and Refuse Area	C&P					Х	Х				Х	Х	Х	х	Х								M&P		
Barrackville Refuse Area & Surface Mine	C&P					х	х		х		х	х	Х	х	х								M&P		
Grant Town Refuse Area & Power Plant	C&P					х	Х		Х		Х	Х	Х	Х	Х								M&P		
Farmington Refuse Area	C&P					х	х		Х	1	х	х	х	Х	х		1						M&P		
Williams No 2 Refuse Area	C&P					х	Х		Х	1	Х	Х	х	х	Х		1						M&P		
Boissevain Shaft	Р			Х	х				Х						х		х						Р		
Various Well Pads	С					х					х	х	Х	х		х	Х	М	М	Р	Р	Р	Р		
Various Pipelines	С					Х					Х	Х	Х	Х			Х	М	М	Р	Р	Р	Р		

\* List whether project experience is corporate or personnel based or both. \*\* Use this area to provide specific sections or pages if needed for reference. \*\*\* List Primary Design personnel and their functional capacity for the projects listed.

AML and RELATED PROJECT EXPERIENCE MATRIX																							
		Corp. Info Provided		PROJECT EXPERIENCE REQUIREMENTS													PRIMARY STAFF PARTICIPATION/CAPACITY *** M=Management P=Professional						
PROJECT C=Corp.	Exp. Basis C=Corp. P=Personnel *		Abandoned Surface Mine Reclamation	Abandoned Deep Mine Reclamation	Portal/Shaft Closure	Hydrologic/Hydraulic Design/Eval.	Remining Evaluation	Mine/Refuse Fire Abatement	Subsidence Investigation Mitigation	Hazardous Waste Disposal	Project Specifications	Water Quality Evaluation/Nitigation/ Replacement	Construction Inspection/Managem ent	Water Treatment	Equipment/Structure Removal	Stream Restoration	Geotechnical/Stability	John Nottingham	Gene Brown	Noah Stevens	Mike Frame	Chuck Montgomery	Brandon Wallace
Long Run #3 AML	Р		x	x	x				x								x	М	М	Ρ		Р	Р
Kuhns Run Park Portals	Р			x					x								x	М	М	Р		Р	Р
Ivy Branch AML	Р			x	x				x			x					x	М	Ρ		Р	Р	Р
Owl Creek Highwall	Р		x						x								x	М	Ρ	Р	Р	Р	Р
Sullivan Refuse AML	Р			x					x								x		М		Р	Р	Р
Nutter Run Landslide	Р		x						x								x	М	Ρ	Ρ	Р	Р	Р
Isaac Creek Landslide	Р		x	x					x								x	м	Ρ	Ρ	Ρ	Р	Р
North Matewan Drilling	Р		x						x								x		М		Ρ	Ρ	Р
Ridgeway Drive Landslide	Р		x						x								x	м	М	Ρ		Р	Р
Sauls Run Bennet Slide	Р		x						x								x		М			Р	Р
Craigmoor Landslide	Р		x						x								x		М		Р	Р	Р
Crooked Run	Р		x						x								x		М			Р	Р
Elkhurst Landslide	Р		x						x								x		М			Ρ	Ρ

\* List whether project experience is corporate or personnel based or both.

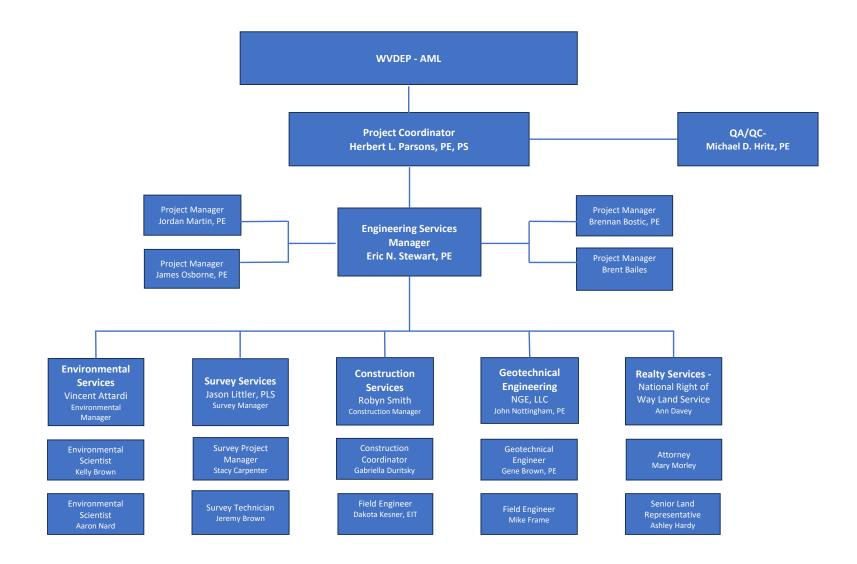
\*\* Use this area to provide specific sections or pages if needed for reference.

\*\*\* List Primary Design personnel and their functional capacity for the projects listed.

Attachment "B"



# **RESUMES OF KEY PERSONNEL**



### President Herbert L. Parsons III, PE, PLS Project Coordinator



Mr. Parsons has accumulated more than 25 years of project management experience in civil engineering and surveying. As a Senior Project Manager, he has developed a broad experience base and extensive project development with public and private sector clients. He has led teams on complex projects that require coordination of disciplines, technical studies, environmental permitting, and multiple agencies and stakeholders. Specific areas of engineering design and surveying include, renewable energy, conventional energy, transportation projects, utilities, hydrologic and hydraulic studies, commercial and residential site planning, erosion and sediment control plans and permit documents.

#### **Company Role, President:**

As the Company President, Mr. Parsons is the professional responsible in charge for engineering and survey projects. As the responsible charge, he oversees and assures the quality of deliverables and the management practices of all disciplines within the Company which includes overseeing critical events, attending client and / or stockholder meetings as well as participating in kick-off and milestone meetings, prepares project specific quality control plans and project execution plans.

#### Project Role, Project Coordinator:

As the Project Coordinator, Mr. Parsons will be the Engineer of Record for design for this project. He will participate in the initial site planning meetings, scoping meetings, cost negotiations, surveying, subsurface investigation review, realty contracts and negotitions, engineering design plan and review and construction administration and certification.

#### **Summary of Experience:**

## Upland Run AMD, WVDEP Office of Abandoned Mine Lands and Reclamation, Weston, Lewis County, WV

This project is currently in an active status with the WVDEP (D&H received notice to proceed on July 26, 2023). Mr. Parsons has been assigned the Project Coordinator Role and will be the Engineer of Record for design. He will participate in the initial site planning meetings, scoping meetings, cost negotiations, surveying, subsurface investigation review, Realty contacts and negotiations, engineering design plan and review and construction administration and certification of the final project.

### DETAILS AND ACHIEVEMENTS

Experience Total: 25 years With D&H: 10 years

#### Education

B.S. Civil Engineering, Virginia Military Institute

#### PROFESSIONAL REGISTRATIONS

**Professional Surveyor** WV – No. 2361 VA – No. 002895 PA – No. SU75498 NC – No. L-5100 **Professional Engineer** WV – No. 15279 VA – No. 33680 PA – No. PE70521 OH – No. 85335

#### **CORPORATE AFFILIATIONS**

WV Society of
Professional Surveyors
-Gas & Oil Association of
West Virginia (GO-WV)
Pennsylvania Independent
Oil and Gas Association
(PIOGA)



### Weston (Curtis) Landslide, WVDEP Office of Abandoned Mine Lands and Reclamation, Weston, Lewis County, WV

This project is currently in an active status with the WVDEP. Mr. Parsons is assigned the Project Coordinator Role and will be the Engineer of Record for design. He will participate in the initial site planning meetings, scoping meetings, cost negotiations, surveying, subsurface investigation review, Realty contacts and negotiations, engineering design plan and review and construction administration and certification of the final project.

#### WVDEP AML Project Experience \*

#### **Record Engineer and Project Manager:**

Prepared PS&E, attended Pre-Bid / Pre-Construction meetings, signed sealed documents as PE and submitted invoices.

- Sauls Run (Carpenter) Landslide
- Tunnelton (Dillsworth) Landslide
- Church Creek/Manown Highwall
- Hampton Number Four Maintenance
- Pageton (Lambert) Portals
- Sandy Run Highwall & Portals
- Tub Run Highwall & Refuse
- Birds Creek No. 4

#### Coalfields Expressway, eleven-mile four lane limited access highway, Buchanan County Virginia

Lead Drainage Engineer for the preliminary design, overseeing design of all stormwater conveyance and stormwater management, E&S control plan and detention facilities.

### Coalfields Expressway PIE Study, thirteen-mile four lane limited access highway, WV16 to Mullens Section, Wyoming County, West Virginia

Lead Survey Project Manager in support of preliminary plan. Overseeing project control, boundary surveys in support of RW1's and RW2's, staking geotechnical boring and providing supplemental mapping.

#### City of Bristol Bridge Replacement Projects, Bristol, Virginia

Project manager and Lead Surveyor for three bridge replacement Projects as well as QC Engineer for Civil plans and Maintenance of Traffic plans. Overseeing survey and engineering design teams.



**Responsible Charge Manager, 20" Pipeline Project, Greene County, Pennsylvania** [2016 – present] Responsible Charge Manager for 4 miles of proposed pipeline. Services include access roads site development, environmental permitting, alignment sheet development, and coordination of field routing.

#### Quality Control Manager, Gas Pipeline Survey, Marshall, Ohio & Brooke Counties, WV,

Responsible Charge Manager for a 70 mile gas pipeline construction project. Project scope included new construction of an 8" propane pipeline that included 45 miles of reroutes. Project land acquisition, signed land owners exhibits, alignment sheets, permitting, and LOD stakeout were delivered in a 6 m

\* Work performed prior to joining Dieffenbauch & Hritz, LLC.

### Vice President of Engineering Eric N. Stewart, PE Engineering Services Manager



Mr. Stewart has over 20 years of experience in the civil and environmental engineering field. As the Vice President of Engineering for Dieffenbauch & Hritz, Mr. Stewart uses his broad experience base to expand project development with both public and private sector clients. Mr. Stewart has accumulated an extensive range of experience in the regulatory, planning, well permitting, location construction, pipeline, and midstream facility of the oil & gas industry in the Marcellus and Utica Shale. He has also gained valuable experience thru his career with projects in the transportation, environmental compliance, mining, water resources and commercial site development fields in many states.

#### **Company Role, Vice President of Engineering:**

As VP of Engineering, he manages a diverse engineering team and is responsible for ensuring design requirements are met, oversees the consistency of client experiences, and manages a team of engineers and designers. He coordinates procedures and works closely with clients and regulatory agencies to ensure the company is at the forefront of design and regulatory adherence.

#### Project Role, Engineering Services Manager:

Mr. Stewart is assigned professional charge on many projects for the engineering and construction management departments. For this project, he will be responsible for ensuring that the product vision is realized through excellence in execution. A critical key to quality control includes redundant professional reviews. D&H has a Project Manager in charge of projects and a designated professional engineer will provide an independent review of each deliverable. This process ensures unbiased results and quality deliverables.

#### Summary of Experience:

#### NV113 Engineering & Design, Monongalia County, West Virginia

Engineering Manager responsible for the structural design, construction inspection and survey services for a 30-foot pre-cast, pre-stressed box beam bridge deck to span an existing pipeline. The structural design consisted of engineering plans, structural calculations for the concrete bridge beams, abutments, approach/sleeper slabs and wing walls for the project.

#### Energy Cynic to Soles Waterline, Wetzel County, West Virginia

Engineering Manager responsible for the completion of survey, engineering, permitting, and construction services associated with the installation of approximately 27,500 LF a 20-inch HDPE waterline located between Littleton, West Virginia and Springhill Township, Greene County Pennsylvania. Coordinated

#### DETAILS AND ACHIEVEMENTS

#### Experience

Total: 20 years With D&H: 9 years

#### Education

B.S. Civil Engineering, West Virginia University

#### PROFESSIONAL REGISTRATIONS

**Professional Engineer** WV – No. 17972 NC – No. 056025 OH – No. E-84089 PA – No. PE088625

#### TN – No. 128163

#### **CORPORATE AFFILIATIONS**

- GPA Midstream
Appalachian Basin (ABGPA Midstream)
- Gas & Oil Association of
West Virginia (GO-WV)
- Pennsylvania
Independent Oil and Gas
Association (PIOGA)



activities between disciplines, performed design calculations and provided construction administration services.

## MAJ10 Tank Containment Wall Design, Monongalia County, West Virginia

Engineering Manager responsible for the structural design, construction inspection and survey services for a secondary containment wall for two 132 feet diameter storage tanks. This secondary containment has a cumulative volume of 7.2 million gallons and the steel lagging wall stands 12 feet in height.

## Titan Impaired Waterlines, Belmont County, Ohio

Engineering Manager responsible for hydraulic models, pump head curve, helical pile spacing, surge calculations and hydrostatic testing parameters associated with the installation of approximately 740 LF of 12" HDPE DR11 waterline located in Belmont County, Ohio.

## Gas Inlet Filtration Upgrade, Belmont County, Ohio

Engineering Manager for a natural gas liquid line inlet filtration upgrade. This project consisted of installing two horizontal filter vessels and adding support piping associated with their installation. Also, part of this project was the necessary structural design and drawing packages for pipe supports, vessels foundations, containments, and pedestrian crossovers associated with the proposed piping/vessels for this project. Pipe stress analysis was also performed for the pressure relief valves, piping and ball valves associated with this project.

## Clearwater Treatment Facility, Doddridge County, West Virginia \*

Construction Manager/Engineer responsible for interpreting plans, preparing contracts, and managing schedules for a water treatment facility in Doddridge County, WV. The project is being constructed as part of advanced wastewater treatment facility that will process 41,000 barrels of wastewater per day, separating water, salt, and radioactive particles, providing an alternative solution to current water disposal methods.

\* Work performed prior to joining Dieffenbauch & Hritz, LLC.

## Project Manager Jordan L. Martin, P.E.



Mr. Martin has over ten years of experience in the civil and environmental engineering field. During that time, he has progressed from entry level CADD Technician to registered professional engineer, project leader, and project manager for Dieffenbauch & Hritz. Mr. Martin has accumulated a broad range of experience in the regulations, planning, permitting, and construction of a variety of energy and site development disciplines. At D&H he has gained experience with projects in the transportation, environmental compliance, water resources, and commercial site development fields in PA and WV. Mr. Martin has developed distinct proficiency in hydrology and hydraulics (H&H) analysis and design including stormwater modeling, open channel design, large area hydrology, floodplain modeling, and 1-D and 2-D hydraulic modeling. He is competent in common H&H software such as HydroCAD, Hydraulic Toolbox, HY-8, and HEC-RAS.

#### **Company Role, Project Manager:**

Responsible for managing the design, permitting, and construction activities for projects. Projects may include but are not limited to oil and gas well sites, pipelines, and midstream facilities, private/commercial/industrial site plan development, DOT transportation projects and road upgrades. The Project Manager is assigned as the main point of contact to clients and regulatory bodies, attends project meetings, performs engineering design and calculations, and reviews final project deliverables.

## Project Role, Project Manager:

As the Project Manager, Mr. Martin will be responsible for supervising the engineering design and permitting process, ensuring final deliverables meet government regulations and client-specific requirements. The Project Manager will coordinate environmental, survey, and geotechnical services for projects to meet all client and regulatory needs.

## Summary of Experience:

## Natural Gas Pipeline Design, Various locations in WV & PA

Mr. Martin has been the project manager and main point of client contact for over 30 miles of pipeline design and permitting. Assignments have included access roads site development, environmental permitting, E&S Control design, alignment sheet development, coordination of field routing, and client and agency communication.

## Oil & Gas Well Pad Site Design, Various locations in WV, PA

Mr. Martin has been the project manager of the engineering design and permitting for the development of over 15 new oil and gas well pads. Assignments have included: environmental permitting, E&S Control, PCSM design, access road site development, coordination of supplemental disciplines, subconsultants, client communication and submissions of permit applications to necessary county, state, and federal agencies for necessary permits for construction.

## DETAILS AND ACHIEVEMENTS

## Experience

Total: 11 years With D&H: 11 years

## **Education:**

B.S. Civil EngineeringTechnology,West Virginia UniversityInstitute of Technology

## PROFESSIONAL REGISTRATION(S):

**Professional Engineer** WV – No. 23944



Mr. Osborne has over 20 years of experience in providing architecture and engineering services to private and government clients including projects that are funded by federal, state, and local government agencies. Mr. Osborne has a broad range of experience in the field of mining, architecture, civil and structural engineering including strip mine permitting and mapping, planning and feasibility studies, construction estimates, grant writing assistance, environmental permitting, site and road design, retaining wall design, architectural design, building, bridge, and non-building structural design, and 3D visualization.

## Company Role, Project Manager:

Responsible professional in charge of overseeing all aspects of project development including client meetings, project scheduling, staff coordination, and quality assurance of all deliverables.

## Project Role, Project Manager:

As the Project Manager, Mr. Osborne will be responsible for supervising the engineering design and permitting process, ensuring the final deliverables meet government regulations and client specifc requirements. The Project Manager will coordinate environmental, survey and getoechnical services for projects to meet all client and regulatory needs.

## Summary of Experience:

#### Boissevain Shaft Project, Boissevain, West Virginia

Engineer responsible for engineering services for the feasibility study of multiple design options to close off an existing shaft mine including final selection and design of a concrete bridge superstructure to close off an existing shaft mine. Deliverables and services also included preliminary and construction drawings, bidding and contract administration.

## Copper Creek Stream Restoration and Bridge Replacement, Russell County, VA

Engineer responsible for engineering services for assisting with planning and cost estimating including design and inspection of a concrete bridge substructure for a new steel bridge superstructure to replace a low water bridge.

#### CNX NV113 Well Site Bridge, Washington County, Pennsylvania

Engineer responsible for engineering services for the planning, feasibility, multidiscipline coordination, and design of a concrete bridge located along a well site access road to clear existing gas utilities.

## DETAILS AND ACHIEVEMENTS

Experience Total: 23 years With D&H: 2 years

## **Education**

B.S. EngineeringTechnology with emphasison Civil/Structural/BuildingConstruction,Old Dominion University

B.S. Engineering Technology with emphasis on Construction Management/Estimating, Old Dominion University

A.A.S. Design & Drafting Technology, Southwest Virginia Community College

## PROFESSIONAL REGISTRATIONS

Register Architect WV – No. 5622 VA – No. 0401019164 TN – No. 107072 MD – No. 19219 Professional Engineer VA – No. 0402051009



## CNX MAJ10 Containment Wall, Cameron, West Virginia

Engineer responsible for engineering services for the multidiscipline coordination and design of a secondary containment wall for a water tank storage facility.

## Southern Gap Transportation and Logistics Center, Southern Gap, Virginia

Architect and Engineer responsible for architectural and engineering services for the planning, feasibility, multidiscipline coordination, and design of a new Diesel College located on an existing mining site.

## Project Manager Brennan L. Bostic, PE



Mr. Bostic has over ten years of experience in the civil, environmental, and mining engineering fields. During this time, he has progressed from entry level project designer to registered professional engineer and project manager for Dieffenbauch & Hritz. Mr. Bostic has accumulated a broad range of experience in the regulations, planning, permitting, and construction of a variety of energy and site development disciplines. He has gained experience with projects in environmental compliance, water resources, erosion and sediment control plans and permit documents in PA and WV.

## **Company Role, Project Manager:**

Responsible for managing the design, permitting, and construction activities for energy projects. Projects may include but are not limited to oil and gas well sites, pipelines, and midstream facilities, private/commercial/industrial site plan development and road upgrades. The Project Manager is assigned as the main point of contact to clients and regulatory agencies, attends project meetings, performs engineering design and calculations, and reviews final project deliverables.

## Project Role, Project Manager:

This position is responsible for supervising the engineering design and permitting process, ensuring final deliverables meet government regulations and client specific requirements. The Project Manager coordinates environmental, survey, and geotechnical services for projects to meet all client and regulatory needs.

## **Summary of Experience:**

## Oil & Gas Well Pad Site Design, Various Locations in WV & PA

Mr. Bostic has been the project manager of the engineering design and permitting for the development of more than 30 new oil and gas well pads. Responsibilities have included: environmental permitting, E&S Control, PCSM design, access road site development, coordination of supplemental disciplines, subconsultants, client communication and submissions of permit applications to necessary county, state, and federal agencies for necessary permits for construction.

## County Road Upgrade Design, Various locations in WV & PA

Mr. Bostic has been the project manager of the engineering design of roadway upgrade for over 20 roads. Responsibilities include environmental permitting, E&S control design and grading and earthwork for waste areas, coordination of coordinating disciplines, clients, local and state agencies.

## DETAILS AND ACHIEVEMENTS

## Experience

Total: 11 years With D&H: 11 years

## **Education:**

B.S. Civil Engineering Technology, Virginia Polytechnic Institute and State University

A.S.S. Engineering, Southwest Virginia Community College

## PROFESSIONAL REGISTRATION(S): Professional Engineer WV – No. 025223 VA – No. 063012

## Project Manager Brent K. Bailes



Mr. Bailes has accumulated over ten years of project management experience in civil design. As a project manager, he has developed a broad experience base and extensive project development with public and private sector clients. He has led teams on complex projects that require coordination of disciplines, technical studies, environmental permitting, and multiple agencies and stakeholders. Specific areas of design include commercial and residential site planning, renewable energy, conventional energy, transportation projects, utilities, hydrologic and hydraulic studies, erosion and sediment control plans and permit documents.

## Company Role, Project Manager:

Mr. Bailes is responsible for managing the design, permitting, and construction activities for energy projects. Projects may include but are not limited to oil and gas well sites, pipelines, and midstream facilities, private/commercial/industrial site plan development and road upgrades. The Project Manager is assigned as the main point of contact to clients and regulatory bodies, attends project meetings, performs engineering design and calculations, and reviews final project deliverables.

## Project Role, Project Manager:

Mr. Bailes will be responsible for supervising the design and permitting process, ensure final deliverables meet state and government regulations and the project specifications and requirements. The Project Manager will coordinate environmental, survey and geotechnical services for the project to meet all client and regulatory requirements.

#### Summary of Experience:

## Oil & Gas Well Pad Site Design, Various locations in WV, PA & OH

Mr. Bailes has been the project manager of the engineering design and permitting for the development of over 50 new oil and gas well pads. Responsibilities have included: environmental permitting, E&S Control, PCSM design, access road site development, coordination of supplemental disciplines, subconsultants, client communication and submissions of permit applications to necessary county, state, and federal agencies for necessary permits for construction.

## County Road Upgrade Design, Various locations in WV, PA & OH

Mr. Bailes has been the project manager of the engineering design of roadway upgrade for over 20 roads. Responsibilities include environmental permitting, E&S control design and grading and earthwork for waste areas, coordination of coordinating disciplines, clients, local and state agencies.

## DETAILS AND ACHIEVEMENTS

## Experience

Total: 18 years With D&H: 15 years

## **Education:**

West Virginia University, B.S. Landscape Architecture 2005

Safety Training Safeland (PEC) OSHA 10

RigPass

## **CORPORATE AFFILIATIONS:**

Gas & Oil Association of West Virginia (GO-WV) Pennsylvania Independent Oil and Gas Association (PIOGA)

## Environmental Services Manager Vincent J. Attardi, M.S.



Mr. Attardi has over 40 years of experience conducting environmental and ecological investigations throughout the eastern United States. He is an aquatic ecologist by training and a leading expert in project permitting under Sections 404 and 401 of the Clean Water Act (CWA). Mr. Attardi has overseen the environmental investigation and permitting of over 500 projects during his time at Dieffenbauch & Hritz. These investigations were primarily conducted in support of oil and gas projects. He is proficient in wetland and stream services (delineation, mitigation, restoration, permitting), endangered species habitat assessments, botanical surveys, soil assessments, aerial photo interpretation, NEPA documents, natural resource management plans, and other natural resource investigations.

#### **Company Role, Environmental Services Manager**

Mr. Attardi is responsible for the development and management of program and personnel that comprises the entirety of Environmental Services offered to our clients and in support of our engineering and construction Service sectors. Key roles include development and implementation of the quality assurance program, development of standard operating procedures, scheduling, technical expertise, technical mentoring, personnel management, budgeting, project management, and business development.

## **Project Role, Environmental Manger:**

As the Environmental Coordinator, Mr. Attardi will coordinate route development services to determine the most economic route with the least environmental impact. He will establish data collection protocols and data management processes to ensure integrity of field collected data and reporting. Mr. Attardi will routinely coordinate with the client and regulators to ensure project compliance permitting guidelines and other regulatory agencies.

#### **Summary of Projects:**

## Slip Repair Permitting; SGG & AGS Pipeline Systems, DT Midstream (DTM), North Central WV; 2018 - Present:

For the past six years, Mr. Attardi has served as the project manager for DTM (formerly DTE). During that time, he has managed environmental and engineering services in support of the DTM Slip Repair Program along their SGG and AGS Pipelines. Services included wetland/stream delineations, Erosion and Sedimentation Control Plans (ESCPs), Stormwater Pollution Prevention Plans (SWPPs), Groundwater Protection Plans (GPP)Stormwater Construction Permits,

## DETAILS AND ACHIEVEMENTS

Experience Total: 42 years With D&H: 9 Years

#### Education

M.S. Biology, Rutgers University B.S. Marine Science / Biology, University of Tampa

## PROFESSIONAL CERTIFICATIONS

Sewage Enforcement Officer PA – No. 3900 Certified Erosion Prevention & Sediment Control Inspector SC – No. 11804

## **CORPORATE AFFILIATIONS**

Society of Wetland
Scientists
Pennsylvania Association
of Sewage Enforcement
Officers
GOWV Environmental
Committee
Pennsylvania

Independent Oil and Gas Association (PIOGA)



USFWS Consultation, Habitat Assessments, and Environmental Compliance Summary Reports. Mr. Attardi has also managed other projects and services for DTM including Bat Emergence Surveys, Environmental Inspections, Spill Prevention, Control, and Countermeasures (SPCC) Plans, Floodplain Permitting, and DOH Permitting.

## Morgantown Connector Pipeline; North Central WV; 2023-2025:

Major upgrade of an existing service distribution gas pipeline in Monongalia and Marion Counties. The pipeline spans approximately 30 miles and will generally replace an existing 8 " line to a 16" line. Mr. Attardi is the project manager of the D&H services being provided for this line. D&H is providing wetland/stream delineations, Section 404/401 permitting, USFWS coordination, WVDNR/OLS Permitting, Mussel Survey coordination, WV State Historic Preservation Officer coordination, Archaeological Survey coordination, SWPPP/GPP and Stormwater Construction Permits, Floodplain Permitting, and Environmental Inspections.



Mr. Littler has accumulated more than 25 years of project management experience in civil engineering and surveying. As a Senior Project Manager, he has developed a broad experience base and extensive project development with public and private sector clients. He has led teams on complex projects that require coordination of disciplines, technical studies, environmental permitting, and multiple agencies and stakeholders. Specific areas of surveying include renewable energy, conventional energy, transportation projects, utilities, abandoned mine lands, commercial and residential site planning, erosion and sediment control plans and permit documents. He has been professional charge of several boundary surveys ranging in size from small lot and partition surveys to large multi-tract 1000-acre surveys. He has performed numerous ALTA/ASCM land title surveys all throughout West Virginia for various banks, title insurance companies and development companies.

#### **Company Role, Survey Services Manager:**

In his current position, Mr. Littler is responsible professional in charge of overseeing survey projects including but not limited to crew and staff coordination, boundary, mapping, as-builts, quantities and geodetic control. He is also responsible for overseeing and assuring the quality of all deliverables and management practices of the survey discipline.

## **Project Role, Survey Services Coordinator:**

Mr. Littler will be responsible professional in charge of overseeing survey field and CAD design work completed assuring the quality of all deliverables and practices of the survey. Mr. Littler attend client or project meetings, participate in kick-off and milestone meetings, and oversee the preparation a project specific quality control plans.

#### **Summary of Projects:**

## Upland Run AMD, WVDEP Office of Abandoned Mine Lands and Reclamation, Weston, Lewis County, WV

This project is currently in an active status with the WVDEP, which D&H received notice to proceed on July 26, 2023. Mr. Littler has been involved with the initial site planning meetings, scoping meetings, cost negotiations, surveying, subsurface investigation review, Realty contacts and negotiations, 30% engineering design plan and review.

## Weston (Curtis) Landslide, WVDEP Office of Abandoned Mine Lands and Reclamation, Weston, Lewis County, WV

This project is currently in an active status with the WVDEP, which D&H received notice to proceed on July 26, 2023. Mr. Littler has been involved with the initial site planning meetings, scoping meetings, cost negotiations, surveying, subsurface investigation review, Realty contacts and negotiations, 30% engineering design plan and review.

## DETAILS AND ACHIEVEMENTS

Experience Total: 26 years With D&H: 1 year

## Education:

B.S. Engineering
Technology/Surveying,
West Virginia Institute of
Technology
A.S. Civil Engineering
Technology,
West Virginia Institute of
Technology

Safety Training Safeland (PEC) OSHA 10

## PROFESSIONAL REGISTRATION(S):

Professional Surveyor WV – No. 2139 PA – No. SU075719

**CORPORATE AFFILIATIONS:** West Virginia Society of

Professional Surveyors



## WVDEP Office of Abandoned Mine Lands and Reclamation Northern Mapping Services, northern counties of West Virginia\*

Mr. Littler served as Survey Project Manager in charge of surveying and mapping on these individual Projects with the West Virginia Department of Environmental Protection, Division of Land Restoration, Office of Abandoned Mine Lands. This contract consisted of a 3-year assignment with the WVDEP and involved surveying and mapping services to be used for the design and construction of Abandoned mine lands projects located throughout the northern counties of West Virginia. Currently in the Northern contract, Mr. Littler has overseen the successful completion of the mapping for 40 individual projects with a total mapped acreage of 5,800 acres. Mr. Littler was responsible for the client maintenance, field visits, billing, invoicing, and oversight for this 3-year assignment.

## WVDEP Office of Abandoned Mine Lands and Reclamation Southern Mapping Services, southern counties of West Virginia\*

Mr. Littler served as Survey Project Manager in charge of surveying and mapping on these individual Projects with the West Virginia Department of Environmental Protection, Division of Land Restoration, Office of Abandoned Mine Lands. This contract consisted of a 3-year assignment with the WVDEP and involved surveying and mapping services to be used for the design and construction of Abandoned mine lands projects located throughout the southern counties of West Virginia. Currently in the southern contract, Mr. Littler has overseen the successful completion of the mapping for 53 individual projects with a total mapped acreage of 5,000 acres. Mr. Littler was responsible for the client maintenance, field visits, billing, invoicing and oversight for this 3-year assignment.

## Pine Bluff Tipple Complex, Pine Bluff, WV\*

This project is a Bond Forfeiture site located in Pine Bluff, WV. Mr. Littler produced all original ground sections and monthly pay volumes for submittal to the State of West Virginia. He also constructed an as-built map of the completed site.

## Taylor Creek Impoundment, Widen, WV\*

Mr. Littler was involved in this Abandoned Mine Land (AML) project. The project consisted of two (2) sites of which all original ground sections were produced and monthly pay volumes were submitted for approval.

## **Robinson Run Preparation Plant, Harrison County, WV\***

Mr. Littler served as Survey Project Manager in charge of surveying on this 2200 TPH coal preparation plant being constructed for CONSOL Energy. This plant was built to replace the existing plant which had served its time. This project was unique in that the new prep plant was positioned directly behind the existing plant and the existing conveyor feed line to the plant was to only be extended from the old plant into the new plant. The tolerances on alignment tie in was minimal and final tie-in between the old conveyor feed line and the new conveyor feed line was accomplished in a couple of days with no misalignment problems.

## Robinson Run Overland Conveyor Project, Harrison County, WV\*

Mr. Littler served as Survey Project Manager in charge of surveying on this 4.1-mile, overland conveyor belt line being constructed for CONSOL Energy. This project consisted of the survey layout, volume computations, and as-built mapping of the 4.1-mile overland conveyor along with over 4 miles of access roads and over 500,000 cubic yards of excavation. Mr. Littler was responsible for the crew scheduling, reviewing of all data, final cross section data, checking of all computations.

\* Work performed prior to joining Dieffenbauch & Hritz, LLC

## Construction Services Manager Robyn E. Smith



Mr. Smith has over 35 years of experience in the civil, mining, and construction management fields. Mr. Smith has accumulated a broad range of experience in the regulatory, planning, location construction, drilling, geotechnical and construction management phases of the oil & gas industry in the Utica and Marcellus Shale. Also, throughout his career he has gained valuable experience with projects in the transportation, environmental compliance, mining, water resources, geotechnical and commercial site development fields in KY, OH, PA, VA, and WV.

#### **Company Role, Construction Services Manager:**

Mr. Smith is responsible for managing the construction management and certification activities associated with the client's projects. Projects may include but are not limited to oil & gas well pads and fresh and reuse water impoundments. Mr. Smith's primary role includes management of construction services including construction compliance and inspection, construction management, construction sequencing and optimization, contractor management, project development and management and project completion, and planning, design, permitting, and construction phase services for water resources, environmental, mining, transportation, geotechnical and commercial site development projects.

#### Project Role, Construction Services Manager:

Mr. Smith will be responsible for managing of the construction services including construction compliance and inspection, construction management, construction sequencing and optimization, contractor management, project development and management and project construction phase. Mr. Smith will oversee critical events, attend client meetings as well as participate in kick-off and milestone meetings.

## Summary of Projects:

#### Oil & Gas Well Pad Projects:

Over the past 5 years, Mr. Smith has managed hundreds of designs, permitting, construction management, and certification for natural gas well sites, above ground storage facilities, centralized impoundments, pipelines, and metering facilities for various natural gas companies at locations throughout PA, OH and WV.

## DETAILS AND ACHIEVEMENTS

Experience Total: 35 years With D&H: 8 years

## Education

B.S. Mining Engineering, West Virginia Institute of Technology

Safety Training PEC Training

## CORPORATE AFFILIATIONS

- Gas & Oil Association of West Virginia (GO-WV) - Pennsylvania Independent Oil and Gas Association (PIOGA)



## **Mining Experience:**

**Underground/Surface Mining Complex:** As Chief Engineer responsibilities included the preparation of all mine plans, budget preparation for mining as well as capital projects, coordination with all state and federal agencies, and project management of all capital construction projects.

**Highway Construction Surface Mine Design Build:** Senior Mining Engineer/Construction Manager for a \$125M Highway Construction Surface Mine Design Build project as well as 2 large surface mine operations in Southern West Virginia for Alpha Natural Resources. The highway project consists of the construction of approximately 15 miles of the I-73/74 corridor. The project consists of some 70,000,000 cubic yards of excavation and fill placement. As the project manager responsibilities included for oversight of the design process, schedule and budget preparation and maintenance, management of all environmental permit activities, quality control, mine planning, tracking pay item quantities and submitting payment requests to the WVDOH.



Ms. Brown joined Dieffenbauch & Hritz as an Environmental Technician before advancing to the position of Environmental Scientist I. Ms. Brown brings extensive educational experience and competencies in a wide range of environmental assessments and surveys to her role at D&H.

## **Company Role, Environmental Scientist I:**

The Environmental Scientist schedules, performs, documents, and/or coordinates routine environmental field investigations including stream/wetland delineations, habitat assessments, botanical surveys, soil infiltration testing, and Phase I site assessments. This role also prepares reports to document field survey results, permit applications, consults with agency staff as required under Sections 404 and 401 of the Clean Water Act and the Endangered Species Act, prepares biological inventories and NEPA documents, and communicates directly with client managers to develop service support strategies.

## **Project Role, Project Scientist:**

Ms. Brown will lead field investigations, conduct data collection, staff gauge installations, and environmental inspections including water quality assessments, portal surveys of eastern bat species, macrobenthos and aquatic vegetation surveys, Monitoring Avian Productivity, and Survivorship surveys (MAPS), electro-fishing analysis for species diversity, wetland delineations according to the U.S. Army Corp of Engineers *Wetland Delineation Manual* and regional supplements, stream assessments, and complete permit applications.

## DETAILS AND ACHIEVEMENTS

## Experience

Total: 2 years With D&H: 2 years

## Education

M.S. Agriculture, Natural Resources, and Design, West Virginia University B.S. Biology, Glenville State College

## PROFESSIONAL CERTIFICATIONS

- Public Land Corps Certified
- 1598 USGS Hazard
- Communications
- Wetland Delineation Certification

## Survey Project Manager Stacy A. Carpenter



Mr. Carpenter has accumulated more than 20 years of survey experience. Mr. Carpenter has extensive experience performing preliminary surveying for site development and design, layout of highways per design, layout and grading of sites for federal prisons, multiple AML projects for design and reclamation, multiple gas and oil drilling sites for design and construction, and multiple gas and oil pipelines for design, construction, and as-built. As a Survey Project Manager, Mr. Carpenter has managed multiple survey crews for scheduling, and guidance in surveying well sites and pipelines for design, stakeout, and as-built; preparing packages for field work, answering any questions that the crews may have, and post processing the data collected.

## Company Role, Survey Project Manager:

The Survey Project Manager represents the company as the point of contact to the client and serves as a liaison between clients, agencies, subcontractors, and the survey team.

## Project Role, Survey Project Manager:

Mr. Carpenter will be responsible for planning, assigning, and directing work for the survey team. He will coordinate with the field crew coordinator, project manager, and sub-contractors to provide survey services and deliverables and will address issues and resolve problems in a timely manner.

## DETAILS AND ACHIEVEMENTS

## Experience

Total: 20+ years With D&H: 9 Years

## **Education**

Graduate, Buckhannon Upshur High School

## **Safety Training**

Safeland RigPass First Aid-CPR Training

## Construction Coordinator Gabriella L. Duritsky



Ms. Duritsky joined Dieffenbauch & Hritz as a Construction Inspector on active PCSM and Site Restoration construction projects and slip repair projects and quickly moved up to the role of Construction Coordinator. Prior to joining D&H, she worked as a production operator for an operating company and serviced wells in Pennsylvania and Ohio.

## **Company Role, Construction Coordinator:**

The construction coordinator is responsible for directing daily activities of the production team; schedules technicians, inspectors, and subcontractors; and documenting progress and problems through reports and/or photos and submits for client review. The Construction Coordinator visits job sites weekly for verification of plan and specification compliance, conducts weekly construction and safety meetings, and participates in pre-construction job site meetings.

## **Project Role, Construction Coordinator:**

Ms. Duritsky will serve as a construction coordinator and be responsible for scheduling technicians and inspectors daily and coordinating workload with client leaders and discipline leaders. Ms. Duritsky will use her knowledge and experience to not just react to problems but to anticipate and formulate solutions to prevent delays to construction.

## DETAILS AND ACHIEVEMENTS

Experience Total: 10 years With D&H: 5 years

## Education

A.S. Animal Science, Fairmont State University

## Safety Training

PEC Training OSHA 10 Training Nuclear Gauge Safety Training

## John E. Nottingham, P.E., P.S.



Mr. Nottingham currently serves President & Principal Engineer for NGE. In this capacity, he has served as lead Geotechnical Engineer on a variety of government and commercial design and construction projects. His responsibilities on these projects include direction and coordination of all geotechnical engineering activities. Duties on these projects have included foundation investigation report production, foundation and retaining wall design, fill embankment and cut slope design, slope stability analysis, pavement design, design of drainage systems, supervision of subsurface drilling programs, field activity coordination, laboratory data computation and processing, performance of field work, client relations, and supervision of technical and professional staff.

## **Fields of Competence**

- Highway & Airport Geotechnical Design
- Bridge & Building Foundation Analysis
- Subsurface Investigations
- Site Development Earthwork Design
- Slope Stability Analysis
- Landslide Analysis & Remedial Design
- Retaining Wall Design
- Reinforced Soil Slope Design
- Mine Subsidence Investigations
- Forensic & Insurance Investigations
- Construction Monitoring
- Personnel Management
- Project Management (schedule and budget)
- Project Estimating

## Education

- B.S., Civil Engineering, West Virginia University 1987
- M.S., Civil Engineering, West Virginia University -1995

## **Registration/Certifications**

- Registered Professional Engineer in West Virginia, Pennsylvania, Maryland, Virginia, Kentucky, and Ohio.
- Registered Professional Surveyor in West Virginia.

## **Employment History**

- 2016 Present President, Principal Engineer NGE, LLC
- 2002 2016 Branch Manager, Vice President, Principal Engineer NGE, LLC
- 1997 2002
   Vice President & Geotechnical Services Manager Triad Engineering, Inc.
- 1996 1997 Senior Engineer - Triad Engineering, Inc.
- 1993 1996 Project Engineer - Triad Engineering, Inc.
- 1988 1993 Staff Engineer - Triad Engineering, Inc.

## Gene Brown, P.E.



Mr. Brown has served as Senior Engineer on numerous projects for clients in private industry as well as for state and federal agencies. He has performed a variety of roles in various projects from office management activities to coordination of field activities. Duties on these projects have included foundation investigation report production, foundation and retaining wall design, fill embankment and cut slope design, slope stability analysis, dam analysis, AutoCAD drafting, supervision of subsurface drilling programs, field activity coordination, environmental site assessments, operation and maintenance of groundwater extraction and remediation systems, structural inspections, GPS and conventional surveys, laboratory data computation and processing, performance of fieldwork, client relations, and supervision of technical and professional staff.

## **Fields of Competence**

- Subsurface Investigations
- Slope Stability Analysis
- Bridge Foundation Analysis
- Retaining Wall Design
- Landslide Analysis & Remedial Design
- Site Development Earthwork Design
- Foundation Investigations
- Seismic Site Class evaluation, per International Building Code (IBC) 2000 edition.
- Construction Monitoring
- Personnel Management
- Project Management (schedule and budget)
- Project Estimating

## Education

- BS, Civil Engineering Technology, Bluefield State College, 2000
- BS, Architectural Engineering Technology, Bluefield State College, 2000

## **Registration/Certifications**

- Registered Professional Engineer, West Virginia and Pennsylvania
- Licensed Remediation Specialist (LRS), West Virginia
- OSHA 1910.120 40-hour HAZWOPER Training, 2005
- OSHA 10-hour Construction Safety and Health, 2013

## **Employment History**

- 2022 Present West Virginia Office Manager, Senior Engineer NGE
- 2018 Present Geotechnical Services Manager, Senior Engineer NGE, LLC
- 2008 2018 Project Engineer NGE, LLC
- 2006 2008 Staff Engineer NGE, LLC
- 2001 2006 Staff Engineer, Terradon Corporation
- 2000 2001 Survey Technician, John E. Chance & Associates, Inc
- 1999 Engineer Intern, Burgess & Niple, Ltd

## Michael D. Frame



Mr. Frame has worked on numerous projects for clients in private industry as well as for state and federal agencies. He has performed a variety of roles in various projects from office management activities to coordination of field activities. Duties on these projects have included foundation investigation report production, slope stability analysis, AutoCAD drafting, supervision of subsurface drilling programs, field portion of environmental site assessments, structural inspections, GPS and conventional surveys, laboratory data computation and processing, performance of fieldwork, and client relations.

## **Fields of Competence**

- Foundation Investigations
- Construction Monitoring
- Personnel Management
- Project Management (schedule and budget)
- Project Estimating

## Education

• BS, Civil Engineering Technology, West Virginia University Institute of Technology, 2010

## **Registration/Certifications**

• OSHA 1910.120 40-hour HAZWOPER Training, 2010

## **Employment History**

- January 2015 Present Drilling Services Manager, NGE, LLC
- December 2010 January 2015 Staff Engineer, NGE, LLC
- March 2010 December 2010 Engineering Intern, NGE, LLC
- 2004 Present Structural Journeyman, Civil Engineering Squadron West Virginia Air National Guard
- 2009 Resurfacing Inspector Intern, WVDOH

## **ANN M. DAVEY**



## **PROFESSIONAL SUMMARY**

Founder and owner of National Right of Way Land Service LLC, a full service right of way acquisition company. Extensive experience in all aspects of the right of way industry with the most recent focus on oil & gas, renewable energy, and the public utilities sector.

## SKILLS

- Project Management
- Budgeting/Forecasting
- Problem-solving
- Maintains core staff by training and encouraging professional growth
- Communicates effectively

## WORK HISTORY

National Right of Way Land Service LLC

## Bridgeport, West Virginia 2011 – Present

• Managed all project related matters including overall project assessment and critical path, manpower allocation, manpower training, budget forecast, bid package preparation. Client accountability and communication.

## Laredo, Texas 2010-2011

• Successfully oversaw the acquisition of 80 miles of pipeline, access roads and wareyards for high visibility project with expedited deadline.

## Phoenix, Arizona 2009-2010

• Troubleshot a project behind schedule and over budget.

## 1991-2009

• Worked as a contract landman/surface land agent throughout several states in the country. Work included mineral leasing and title abstracting, royalty division orders, permitting, route development, project management.

## 1983-1990

- Owned a title examination company and conducted title exams including for the Commonwealth of Massachusetts Attorney General's Office, Eminent Domain Division.
- Approved as a title instructor at Northeastern University College.
- Approved as an expert witness for the Commonwealth of Massachusetts.

## **MEMBERSHIPS**

- Go WV
- IRWA
- Women's Energy Network

BACHELOR OF ARTS: University of Massachusetts, Dartmouth, MA

## MARY D. MORLEY



## ATTORNEY

**PROFESSIONAL SUMMARY** Attorney licensed in Massachusetts with most recent experience managing title and right-of-way crews engaged in the acquisition of easements and other real estate assets on behalf of oil and gas companies. Extensive experience drafting and negotiating agreements, including pipeline easements, compressor site leases and purchases, landowner releases and road, facility, and workspace agreements.

## SKILLS

- Agreement drafting, review, and analysis
- Database maintenance
- Personnel management

## WORK HISTORY

National Right of Way Land Service LLC, Bridgeport, West Virginia Attorney/Vice President - 2011 – Present

- Manage all contractual matters related to right of way company, including drafting agreements and clauses for each unique situation and activity.
- Manage title crew and prepare curative title documents.
- Oversee the maintenance and use of a complex proprietary database.

## Davey & Davey PC, Massachusetts, 1989 – 2011 Attorney - General Practice


- Represented buyers and sellers in connection with real estate sales and related transactions.
- Represented contractors in claims and litigation arising from public and private commercial construction projects. Litigate claims through discovery procedures to resolution via trial, mediation, orarbitration.
- Represented independent music recording companies in drafting and negotiation of contracts and licenses.

*Comm. of Massachusetts Department of Consumer Affairs: Arbitrator 2008-2011* Appointed by the Comm. of Massachusetts as an arbitrator to conduct statutory arbitration hearings for claims arising from the Home Improvement Contractor Law.

## **MEMBERSHIPS**

- Planning Board, Town of Wareham, Massachusetts, 2001–2011
- Massachusetts State Bar
- Federal District Court Bar
- Federal Court of Claims

JURIS DOCTOR: Suffolk University School of Law, Boston, MA BACHELOR OF ARTS: University of Massachusetts, Dartmouth, MA



# **PROJECT DESCRIPTIONS**



## **Project Descriptions for Abandoned Mine Lands Related Projects**

## Project:AML Contract 7 - Weston (Curtis) LandslideClient:WV DEP

Location: Lewis County, WV

D&H has been retained by WV DEP to provide engineering, environmental, realty, survey, and construction management services for the stabilization of slip areas, road stabilization and installation, repair and/or replacement of drainage for the Weston (Curtis) Landslide project. There are two scarp lines located adjacent to a residence. D&H will provide design mitigation for three slip areas associated with old mine workings located in this lakeside residential subdivision. Geotechnical investigations, field surveys and environmental delineation are ongoing. The projects are scheduled for permit submission in 2024 and construction in 2025.

# Project:AML Contract 7 – Upland Run (Harrison) AMD and DrainageClient:WV DEPLocation:Lewis County, WV

D&H has been retained by WV DEP to provide engineering, environmental, realty, survey, and construction management services for the Upland Run (Harrison) AMD and Drainage project. This project consists of two drainage channels above the Harrison property that are in an erosive condition and carry significate flow near the resident's structures. The drainage channels are a result of concentrated waters naturally developing from a valley fill of cast-off-material from previous mine-works. The channels are in poor condition carrying sediment to the bottom of the hill and depositing near the residential structures. Downstream of this point the sediment is clogging culverts and causing flooding issues on the property requiring constant maintenance. The second area is located on the adjoining landowner to the North above site one and consists of three slip areas and drainage problems associated with previous highwall construction.

In addition to these two active AML projects Dieffenbauch & Hritz (D&H) has provided engineering and related services for many projects similar to the AML Program following guidelines and standards of the West Virginia Department of Environmental Protection. Below is a sampling of recent projects that are in various stages of development or completion.

# Project:EQT Waterline SystemClient:EQT ProductionLocation:Marion & Wetzel Counties, WV

D&H was retained by EQT Production to provide engineering design and permitting and survey services for approximately 87,911 LF of waterlines to supply water for hydraulic fracturing on natural gas well pads. Developed site design included stream and wetland crossings, proposed driveways and waterline road crossing and stormwater discharge. Based upon route development data, survey crews and engineering teams were able to finalize the waterline routes and all necessary permits were obtained for the proposed construction.

# Project:RHL89 Well PadClient:CNX Gas Company, LLCLocation:Greene County, PA

D&H was retained by CNX Gas Company to provide engineering design and permitting, environmental services and survey services for a new Oil and Gas well pad located in Greene County, PA. The project consisted of D&H field staff designing an approximately 203" long graveled access road to the area where a pad will be constructed for the purpose of drilling unconventional gas wells. During the design and investigation process of this project D&H retained NGE, LLC to provide geotechnical work that were needed.

# Project:NV13 Well Pad Slip RepairClient:CNX Gas Company, LLCLocation:Greene County, PA

D&H was retained by CNX Gas Company to provide engineering design and permitting, environmental services and survey for a slip repair for an existing oil and gas well pad located in Greene County, PA. This project consisted of D&H staff designing the remediation and restoration of a slide area caused by an infiltration berm. Reclaiming the infiltration berm area and re-routing impervious runoff to a new PCSM BMP. A second slip was fix on an existing infiltration basin and converting that infiltration basin to a wet pond. The designed slip repair involved an environmental assessment of the site and survey of the construction stakeout and producing a full as-built of the site once completed. During the slip repair design of this project, D&H retained NGE, LLC to provide a geotechnical assessment.

## Project: NV113 Engineering & Design Client: CNX Gas Company, LLC

Locations: Greene County, PA

Part of the NV113 Well Site project required crossing an existing gas pipeline for construction and drilling equipment to access the pad location. The crossing agreement with the pipeline company required the client to provide an aerial crossing of the pipeline with a minimum 12" clear space over the pipeline. A pre-cast, pre-stressed box beam bridge deck was proposed to cross the pipeline and meet the crossing requirements. D&H provided the engineering plans, structural design and calculations for the concrete bridge beams, abutment, approach/sleeper slabs and wing walls for the design.

## Project: M2M Highwall Remediation Client: CNX Gas Company, LLC

Locations: Greene County, PA

An existing gas and water pipeline descending an existing highwall displayed signs of failing as the concrete cover was starting to crack and break. D&H prepared the site plan, E&S plan, traffic control plan and construction inspection services. The dowel and shotcrete repair work, installed to anchor the highwall was completed by subconsultant contracted through D&H.

## Project: Hampshire Gas Pipeline Replacement

Client: Hampshire Gas: A Washington Gas Company

## Locations: Hampshire County, WV

D&H was retained by Hampshire Gas to provide as-built survey and mapping services for the replacement of approximately 13,600 LF of gas pipeline located in Hampshire County, WV. This project consisted of the D&H field staff to survey the as-built pipeline and recording attribute information. Mapping deliverables consisted of line work generation, full plan set consisting of

plan view over profiles and data tables with the attribute information that was collected in the field and amount of cover over pipeline once installed into the ground.

# Project:Falcon Land AMLClient:AJ BurkLocation:Nicholas County, WV

D&H was retained by AJ Burk to provide construction and as-built survey and UAV mapping services for an AML project located in Nicholas County, WV. This project consisted of D&H field staff to survey the construction stakeout of modifications of existing ponds, emergency spillways, ditches, manholes, pipes, culverts, sump and construction of a new Limestone Facility. After the site was completed, D&H returned to provide a full site as-built of all work completed and provide an aerial imagery and a finished plan set.

# Project:Purdy Run Quarry UAV MappingClient:KCS Contracting, LLCLocation:Harrison County, WV

KCS Contracting retained D&H to provide UAV mapping services for the Purdy Run Quarry located in Harrison County, WV. This project consisted of D&H field staff to survey aerial targets and perform a UAV flight to capture aerial imagery to show the progression of the active mining at the quarry and to provide volumes of all stockpiles on site. D&H provided contours of one foot interval, plan sets of the mapping, a Google Earth file of the flight and a report that provided volumes of each stockpile in cubic yards.

## Project: Mashey Gap Quarry UAV Mapping

Client: J.F. Allen Company

Location: Randolph County, WV

J.F. Allen Company retained D&H to provide UAV mapping for the Mashey Gap Quarry located in Randolph County, WV. This project consisted of D&H field staff to survey aerial targets and perform a UAV flight to capture aerial imagery to show the progression of the active mining at the quarry. D&H provided aerial mapping, contours of one foot interval, plan set of the mapping and a Google Earth file of the flight.

## Abandoned Mine Lands & Reclamation Projects



NGE has provided drilling and engineering services on over 100 AML related projects, both for the West Virginia Department of Environmental Protection and private engineering firms working for the WVDEP. The following is a sampling of some of the projects NGE has completed in the past five years.

Project:	Sullivan Refuse
Client:	Thrasher Engineering
Location:	Raleigh County, West Virginia

NGE provided complete drilling services for the client to provide subsurface data necessary for remedial designs. Borings were drilled in a soil borrow area, in a refuse area to determine refuse thickness, and above a series of collapsed mine portals. PVC piezometers were installed in the borings which intercepted mine workings to allow for the monitoring of mine pool levels.

Project: Kuhns Run Portals	
Client: Thrasher Engineering	
Location: Marion County, West Virginia	

NGE drilled a series of test borings at the project site to provide subsurface data necessary for use in design of remedial measures for a landslide. The results of the field investigation and laboratory testing was used to analyze the slide and develop typical cross-sections which illustrated our recommended method of repair for stabilization.

Project:	Ivy Branch AML
Client:	Thrasher Engineering
Location:	Lincoln County, West Virginia

NGE provided complete drilling services for the client to provide subsurface data necessary for remedial designs. Borings were drilled in a soil borrow area, in a refuse area to determine refuse thickness, and above a series of collapsed mine portals. PVC piezometers were installed in the borings which intercepted mine workings to allow for the monitoring of mine pool levels.

Project:	Owl Creek Highwall
Client:	Thrasher Engineering
Location:	Monongalia County, West Virginia

NGE provided complete drilling services for the client to provide subsurface data necessary for remedial designs. Borings were drilled around the high wall and an engineering analysis was performed for the slope stability and backfill around the high wall.

Project:	Isaac Creek Landslide
Client:	Thrasher Engineering
Location:	Harrison County, West Virginia

NGE drilled a series of test borings at the project site to provide subsurface data necessary for use in design of remedial measures for a landslide. The results of the field investigation and laboratory testing was used to analyze the slide and develop typical cross-sections which illustrated our recommended method of repair for stabilization.

Project:	Nutter Run (Romano) Landslide		
Client:	Thrasher Engineering		
Location:	Harrison County, West Virginia		

The client required subsurface data to assist in the design of a remedial measure for a landslide at the project site. NGE drilled a series of borings and provided the design for two retaining walls at the base of the slides.



## 1400 Johnson Ave. Suite 1C Bridgeport, WV 26330 O: 304-931-6698

National Right of Way Land Service, LLC has provided rights of way services in West Virginia for the oil & gas industry, public utility, and renewable energy sectors for the past 12 years.

Project:	Energy Site Acquisition 2019
Client:	Competitive Power Ventures
Location:	Doddridge County, WV

Researched various locations and negotiated acquisition option agreements for several potential sites for a multi-billion-dollar natural gas power station located in Doddridge County.

# Project:Natural Gas Pipeline Projects 2009-2022Client:Antero Midstream, LLCLocation:Various Counties, WV and OH

Secured option agreements on approximately 2,200 miles of pipelines including gathering lines, compression lines, waterlines. Secured wareyards, access roads, and compressor sites. Addressed post construction damages with the landowners. Services included title research, landowner outreach, negotiations, acquisitions, damage settlements, contract preparation, ArcGis mapping.

Project:	Clear Water Treatment Plant 2018
Client:	Antero Resources
Location:	Doddridge County, WV

Negotiated and secured the surface site for a water treatment plant.

Project:	Mariner East Pipeline (2018)
Client:	Energy Transfer
Location:	Various Counties, WV
Successfully tro	ubleshot delayed transmission pipeline right of way project.

 -1	 -	 	100101	- 1	

Project: Electric Distribution Easement Acquisitions (2014 to prese	Electric Distribution Easement Acquisitions (2014 to present)		
Client: FirstEnergy			
Location: Various Counties, WV			
Provide right-of-way acquisition services for electric distribution lines. Seve	eral projects over the		

course of 7 years.

Project:	Bricker & Eckler, Attorneys (2022 to present)
Client:	Renewable energy company
Location:	Various Counties, OH

Provide acquisition services for purchases of large acreage parcels from landowners for proprietary renewable energy projects.



## **OTHER INFORMATION**

## ADDENDUM ACKNOWLEDGEMENT FORM SOLICITATION NO.: CEOI 0313 DEP2400000008

Instructions: Please acknowledge receipt of all addenda issued with this solicitation by completing this addendum acknowledgment form. Check the box next to each addendum received and sign below. Failure to acknowledge addenda may result in bid disqualification.

Acknowledgment: I hereby acknowledge receipt of the following addenda and have made the necessary revisions to my proposal, plans and/or specification, etc.

Addendum Numbers Received: (Check the box next to each addendum received)

🗌 Addendum No. 1	Addendum No. 6
🗌 Addendum No. 2	🗖 Addendum No. 7
Addendum No. 3	🗌 Addendum No. 8
🔲 Addendum No. 4	🔲 Addendum No. 9
🗍 Addendum No. 5	Addendum No. 10

I understand that failure to confirm the receipt of addenda may be cause for rejection of this bid. I further understand that any verbal representation made or assumed to be made during any oral discussion held between Vendor's representatives and any state personnel is not binding. Only the information issued in writing and added to the specifications by an official addendum is binding.

## Dieffenbauch & Hritz, LLC

Company

Kulut J. Parma

Authorized Signature

08/31/2023

Date

NOTE: This addendum acknowledgement should be submitted with the bid to expedite document processing.

## ABANDONED MINE LANDS (AML) CONTRACTOR INFORMATION FORM

You must complete this form for your AML contracting officer to request an eligibility evaluation from the Office of Surface Mining Reclamation and Enforcement (OSMRE) to determine if you are eligible to receive an AML contract. This requirement can be found under OSMRE's regulations at 30 CFR 874.16. **NOTE:** This form must be signed and **dated within 30 days** of submission to be considered for a current bid.

## Part A: General Information

Business Name:	Dieffenbauch & Hritz, LLC
Tax ID #:	65-1257247
Address:	1095 Chaplin Road, Suite 200
City, State, & Zip:	Morgantown, WV 26501
Phone Number:	304-985-5555
Email Address:	hparsons@dandhengineers.com

## Part B: Obtain an Organizational Family Tree (OFT) from the Applicant Violator System (AVS)

If you plan to certify the existing AVS information or submit updates under Part C, you must include an OFT. Instructions for downloading an OFT from the AVS can be found at: <u>https://www.osmre.gov/sites/default/files/2022-02/OMB%201029-0119%20instructions.pdf.</u> If you require assistance you may contact the AVS Office by phone at: 800-643-9748, or by email at: avshelp@osmre.gov.

## Part C: Certifying and updating information in the AVS

Select one of the options, follow the instructions for the selected option, sign, and date below.

I, Herbert L. Parsons, III

, have express authority to certify that?

(Print Name)

- 1. Our business is listed in the AVS. The information is accurate, complete, and up to date. (If you select this option, you must attach an Entity OFT from the AVS to this form). Do not complete Part D.
- 2. Our business is in the AVS. The information needs to be updated. (If you select this option, you must attach an Entity OFT from the AVS to this form). Complete Part D to provide the missing or corrected information.
- X 3. Our business is not listed in the AVS. The information needs to be added. Complete Part D to provide the information.

08/23/2023 Date

Kulut J. Parma

President

Title

Signature

## **Part D: OFT Information**

Contractor's Business Name: Dieffenbauch & Hritz, LLC

If the current Entity OFT information for your business is incomplete in the AVS, or if there is no information in the AVS for your business, you must provide all of the following information as it applies to your business. Please include additional copies of this page if the space below is not sufficient to capture all information.

- Every officer (President, Vice President, Secretary, Treasurer, etc.);
- AllDirectors, Partners, and Members;
- All persons performing a function similar to a Director;
- Every person or business that owns 10% or more of the voting stock in your business;
- Any other person(s) who has the ability to determine the manner in which the AML reclamation project is being conducted.
- Please list an end date for any person who is no longer with your business.

Name:	Michael D. Hritz	Name:	John C. Dieffenbauch
Address:	256 McKee Road	Address:	6321 Shinn Creek Lane
City, State, Zip:	Washington, PA 15301	City, State, Zip:	Wilmington, NC 28409
Begin Date:	08/2055	Begin Date:	08/2005
End Date:	N/A	End Date:	Ν/Α
% Ownership:	46.79	% Ownership:	46.79
Position/Title:	CEO / Member	Position/Title:	CFO / Vice President / Member
Phone Number:	304-985-5555	Phone Number:	304-985-5555
Name:	Herbert L. Parsons, III	Name:	Eric N. Stewart
Address:	14 Angler Drive	Address:	12476 Buckhannon Pike
City, State, Zip:	Bridgeport, WV 26330	City, State, Zip:	Lost Creek, WV 26385
Begin Date:	02/2012	Begin Date:	07/2018
End Date:	N/A	End Date:	Ν/Α
% Ownership:	4.90	% Ownership:	1.52
Position/Title:	President / Member	Position/Title:	VP of Engineering / Member
Phone Number:	304-985-5555	Phone Number:	304-985-5555

## PAPERWORK REDUCTION STATEMENT

The Paperwork Reduction Act of 1995 (44 U.S.C 3501) requires us to inform you that: Federal Agencies may not conduct or sponsor, and a person is not required to respond to, a collection of information unless it displays a current valid OMB control number. This information is necessary for all successful bidders prior to the distribution of AML funds, and is required to obtain a benefit.

Public reporting burden for this form is estimated to range from 15 minutes to one hour, with an average of 30 minutes per response, including time for reviewing instructions, gather and maintaining data, and completing and reviewing the form. You may direct comments regarding the burden estimate or any other aspect of this form to the Information Collection Clearance Officer, Office of Surface Mining Reclamation and Enforcement, 1849 C Street, NW, Room 4559, Washington, DC 20240.