# **NOTICE**

Please note this bid from CTL Engineering for the solicitation DEP2100000002 was received at the Purchasing Division office prior to the established bid-opening date and time on September 10, 2020, but did not load properly at the public bid opening. This response has since been loaded and is now posted.

Frank Whittaker

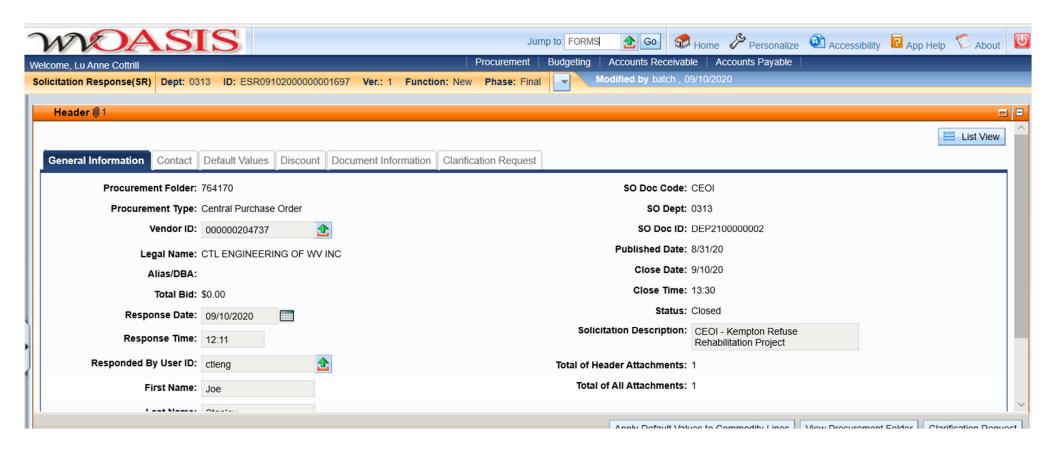
**Assistant Purchasing Director** 




2019 Washington Street, East Charleston, WV 25305 Telephone: 304-558-2306 General Fax: 304-558-6026

Bid Fax: 304-558-3970

The following documentation is an electronically-submitted vendor response to an advertised solicitation from the *West Virginia Purchasing Bulletin* within the Vendor Self-Service portal at *wvOASIS.gov*. As part of the State of West Virginia's procurement process, and to maintain the transparency of the bid-opening process, this documentation submitted online is publicly posted by the West Virginia Purchasing Division at *WVPurchasing.gov* with any other vendor responses to this solicitation submitted to the Purchasing Division in hard copy format.





# State of West Virginia Solicitation Response

Proc Folder: 764170

Solicitation Description: CEOI - Kempton Refuse Rehabilitation Project

**Proc Type:** Central Purchase Order

 Solicitation Closes
 Solicitation Response
 Version

 2020-09-10 13:30
 SR 0313 ESR0910200000001697
 1

**VENDOR** 

000000204737

CTL ENGINEERING OF WV INC

Solicitation Number: CEOI 0313 DEP2100000002

Total Bid: 0 Response Date: 2020-09-10 Response Time: 12:11:12

Comments:

FOR INFORMATION CONTACT THE BUYER

Guy Nisbet (304) 558-2596 guy.l.nisbet@wv.gov

Vendor Signature X

FEIN#

DATE

All offers subject to all terms and conditions contained in this solicitation

Date Printed: Sep 10, 2020 Page: 1 FORM ID: WV-PRC-SR-001 2020/05

Line	ine Comm Ln Desc		Unit Issue	Unit Price	Ln Total Or Contract Amount
1	EOI Engineering Design Services				0.00

Comm Code	Manufacturer	Specification	Model #	
81100000				

### **Commodity Line Comments:**

### **Extended Description:**

\*Dates of Service are estimated for bidding purposes only.

Date Printed: Sep 10, 2020 Page: 2 FORM ID: WV-PRC-SR-001 2020/05





# **EXPRESSION OF INTEREST**

# **Engineering Services** Kempton Refuse Rehabilitation Project

CEOI 0313 DEP2100000002

September 10, 2020







## **EXPRESSION OF INTEREST**

## **Engineering Services**

### **Kempton Refuse**

### **Table of Contents**

**Section I- Introduction** 

> Letter of Interest

Section 2 - Project Approach

Project Management Plan

**Section 3 - Corporate History and Qualifications** 

> Profile of Firm

Qualifications of Firm

**Section 4 - Attachments** 

> CCQQ Attachment B

> RPEM Attachment C

**Section 5 - Additional Information** 

> CTL Organizational Chart

> Resumes

➤ Highlighted Past Projects



# SECTION 1 INTRODUCTION



September 10, 2020

West Virginia Department of Environmental Protection
Office of Abandoned Mine Lands & Reclamation
601 57th Street SE
Charleston, WV 25304

Re: CEOI 0313 DEP2100000002 Expression of Interest Design Engineering Services Proposal Kempton Refuse

Guy Nisbet;

CTL Engineering, Inc. is very pleased to present this Letter of Interest to provide design engineering and related services for the West Virginia Abandoned Mine Lands and Reclamation Program. With over 90 years in the business, we feel our firm can provide the professionals and facilities the State of West Virginia is looking for.

CTL has evolved into a recognized leader in the Abandoned Mine Lands Engineering Design and Investigation field. We offer the services necessary to provide a non-subcontract, quality product to support your program. Our capabilities include laboratory facilities, drilling rigs, surveying systems, design equipment, and a qualified staff. We have Professional Engineers registered in West Virginia that have direct AML Design Experience. Our in-house disciplines of professionals include: Civil & Mining Engineers, CAD Designers, Surveyors, Geologists, Hydrologists and Biologists. We are experienced in completing more than 50 projects annually that require aerial mapping, support surveying with GPS, and final contouring for design.

Our in-house ability reaches beyond simply being an AML design firm. We also have extensive contract administration and management experience with the procedures of the state of West Virginia. Our invoicing procedures and accounting software has been accepted, used, and audited by various state agencies.

CTL's primary staff has over 125 years of experience with mine reclamation engineering on both a national and international level. Our qualifications and facilities are unsurpassed when it comes to Abandoned Mine Reclamation Design. With an office Morgantown, we can effectively respond to any AML Design tasks throughout West Virginia. In addition, we have a dedicated design team available to complete AML design projects. Our corporation and individual staff members have extensive experience relative to reclamation design, highwall elimination, abandoned portal seals and drainage control structures. The Kempton Refuse Project is similar in scope to more than 35 AML design projects we have successfully completed. Attached to this proposal are numerous examples of similar projects successfully designed and completed.

CTL has annually completed numerous landslide projects in several different states, for both private and public entities. CTL has several geotechnical engineers with experience regarding landslide stabilization and repair.

For this submittal CTL will partner with WallacePancher Group (WPG). WPG is a full-service engineering and environmental consulting firm that provides cost effective solutions to private and public clients. WPG's dedicated and professional staff are experts in all aspects of project planning, civil, structural and municipal engineering, environmental compliance, landscape architecture, and surveying. WPG has a vast experience with similar projects in West Virginia and surrounding areas. WPG brings the staff and experience for natural stream design and passive AMD treatment.





Our team has the experience and knowledge to provide services to all levels of the public and private sector. The general engineering requirements in your request actually describe the areas of expertise and experience of the team. CTL and WPG have provided designs and specifications for Public Projects and Private throughout the region.

We sincerely appreciate the opportunity to submit this proposal to you for consideration. Should you have any questions or need additional information, please contact our office.

Respectfully submitted,

CTL Engineering of West Virginia, Inc.

Joseph Stanley

**Business Development Manager** 



### **Executive Summary**

# **LEGAL NAME OF PROPOSER:** CTL ENGINEERING, INC.

### OFFICE RESPONSIBLE FOR WORK:

1091 CHAPLIN ROAD MORGANTOWN, WV 26501

### **TELEPHONE NUMBER:**

PH: 304.292.1135

### TYPE OF ENTITY:

Corporation

### **DUE DATE OF SUBMITTAL:**

September 3, 2020

### **PROJECT MANAGER:**

Timothy Darrah tdarrah@ctleng.com

# CTL WAS BUILT ON THREE FOUNDATIONAL PILLARS:

### **COMMUNICATION**

**TEAMWORK** 

LEADERSHIP IN TECHNOLOGY

www.ctleng.com

# COMPETENCE TO PERFORM THE REQUIRED SERVICE. CTL's goal is to show that our work is transparent and lean. We treat every project, every dollar as if it were our own, because we are

every project, every dollar as if it were our own, because we are not a service but a business partner. Our mantra is "It is our project also".

CTL is a multidisciplinary Consulting Firm that provides **Municipal Engineering**, **Civil Site Design**, **Surveying**, **Construction Inspection**, **Materials Testing** and **Geotechnical** services for private development and local agencies and municipalities. Our highly qualified Team is capable of providing all the services outlined in this Request; We have a wide range of experience that can be called upon as seen fit by the WVDEP to deliver all projects assigned to our Team on time, within budget, and as per contract documents and specifications. Our Team possesses the depth of resources, staff and knowledge to insure quick and efficient furnishing of qualified personnel as dictated by the WVDEP needs.

ABILITY TO PERFORM EXPEDITIOUSLY. Seamless collaboration with the Project Managers/Engineers in all Divisions is essential for project success. We understand the role and responsibilities of the project engineer, inspector and technician and will become a true extension of the WVDEP's staff. We practice partnering on all projects by engaging and communicating with all members of the project team and all stakeholders involved with the project. Our Team possesses the depth of resources, staff and knowledge to insure quick and efficient furnishing of qualified personnel as dictated by the WVDEP's needs.

**LOCAL WORKFORCE.** 100% of the Team's key personnel are located in the Morgantown office with several employees from Harrison County.

**CLOSING.** We hope this submittal gives an indication of our qualifications, experience, and abilities. You are invited to visit our office and laboratory facilities at your convenience or we are willing to meet with members of the project team so that we can further demonstrate the quality of our operation.



# SECTION 2 PROJECT APPROACH



# Project Management Plan

Our approach to the Kempton Refuse Project will be similar to other CTL AML projects. The Project Management Plan we have developed for these sites are as follows:

The project manager will be solely responsible for expedient and accurate completion of each phase of the individual projects performed under this contract. He will review the project sites and discuss the specific scope of work for the project with the project representative from the WVDEP. A cost proposal will be prepared, in accordance with contract unit rates, based upon an estimate of manpower, equipment, and laboratory needs.

CTL will then mobilize a fully equipped survey crew to set survey control and map the project site. Permanent control monuments will be established to ensure that the construction contractor can tie into the necessary baselines. The project manager will supervise the surveying tasks and provide budgetary control for this portion of the work.

A geotechnical exploration will be performed to delineate the thickness of mine refuse to determine and design the optimum stable grading plan. This exploration will be performed with a focus on safety to insure the safety of the local inhabitants and dwellings as well as the safety of the drilling and geotechnical personnel.

Should field conditions dictate that additional work or a major modification is required, the project manager will contact the WVDEP representative immediately to confirm the changed conditions.

Following completion of the surveying, geotechnical exploration and any material sampling, the analytical design work will begin. The Project Manager and Engineer will review the project data, evaluate the feasible alternatives and prepare a preliminary set of construction documents. The documents will include at a minimum:

- 1. A site map indicating existing conditions;
- 2. A tax map overlay with the parcels identified that may be impacted by the proposed design;
- 3. Proposed site plans for the repair and stabilization of the landslide, including safely dewatering and excavation of all portals, if needed.
- 4. Provide Sedimentation and Erosion Control Plan
- Site Profiles
- 6. Cross Sections
- 7. Drainage systems and control structures, with details
- 8. NPDES Permit
- 9. MM109 Permit
- 10. Survey control points
- 11. Miscellaneous Site details
- CTL will also provide all necessary data for the MM109 and NPDES permit including S&E Control Plans as required for the site
  construction and if deemed necessary, perform environmental assessments. CTL will make submittals and obtain the NPDES
  permit.
- In addition to preparation of the above-described drawings, a complete set of specifications will be prepared and outlined to describe in detail the scope and methods of work to be accomplished. An estimate of construction costs and the design calculations will also be submitted to the WVDEP for review and future reference.
- Following the submission of the construction documents, a project design review meeting will be coordinated with the WVDEP, CTL, and appropriate individuals to review the proposed plans.

### RFQ / ENGINEERING SERVICES FOR THE WVDEP



- Recommendations for plan revisions will be discussed and implemented, as necessary, into the final design documents. Upon
  completion, all final documents, drawings, plans and specifications will be forwarded to the WVDEP for bidding purposes.
- At the request of the WVDEP, CTL will provide construction observation personnel.

### **Stream Restoration Design Approach**

WPG has designed over 150,000+ LF of stream restoration and stream mitigation projects in PA, WV and OH for a variety of public and private sector clients. Our stream restoration design approach incorporates principals of Natural Stream Channel Design and bioengineering techniques and the use of locally sourced materials and region-specific, native vegetation/plantings to repair the project area streams. We identify existing constraints and incorporate solutions to avoid conflicts with existing incompatible land uses, infrastructure, utilities, environmental factors, water quality conditions and anthropogenic disturbances or influences that could jeopardize the success of a project.

Initially, WPG will gather baseline data from readily available, published sources including but not limited to USGS, NRCS, WVDEP, USEPA to determine contributions to and any constraints for each deficient area. Data collection will include contributing watershed area, precipitation data, soils and erodibility ratings and existing land cover to aid in the modeling of stream flows, anticipated discharge and development of stable channel design capacities and configurations. Existing channel bedslopes, widths, depths, flow patterns, substrate composition and riparian vegetative conditions will also be assessed in the field to characterize the stream. If appropriate, WPG will identify and investigate nearby reference stream reaches on comparable streams to determine naturally occurring stable channel forms, flow regimes and vegetative conditions that exist within the project vicinity.

Restoration design will include a comprehensive evaluation of the prior restoration designs to avoid repeating failed restoration practices. The design will address the current channel conditions and existing areas of channel instability, bank erosion and structural failures to successfully develop appropriate channel form, capacity, bank slopes, substrate enhancements, channel linings, flow structures and riparian vegetation/plantings for the specific location and setting.

Our Project Manager and/or Engineer will coordinate the pre-bid and pre-construction conferences with the WVDEP to address any questions and supply the necessary survey control data. Periodic inspections may be conducted by our Project Manager, as deemed necessary by the WVDEP, to address specific problems that arise during construction. A report will be prepared by CTL following each of these meetings detailing the findings, conclusions, recommendations, and responses to pertinent questions.



## **Project Scope** Kempton Refuse

### Project Scope of Work:

- Access or accesses as required
- Geotechnical analysis.
- Stabilize landslide.
- Hydrologic and Hydraulic analysis
- AMD Passive Treatment System.
- Natural Stream Design
- Clear and Grub affected areas
- Install drainage channels, underdrains, and/or other controls to safely convey water off-site
- Condition and revegetate all disturbed areas
- Obtain require permits as determined at the Pre-Design meeting.



# **Project Goals Kempton Refuse**

### **Project and Goals:**

- 2.1 Develop construction plans and technical specifications to rehabilitate and retrofit the passive treatment facility at the abandoned mine lands project area known as Kempton Refuse Rehabilitation.
- 2.2 Design plans and develop specifications to control any associated water with the site, including natural stream design repair/replacement.
- 2.3 Design plans and develop specification for limits of disturbance, storm water control and erosion and sediment prevention. All disturbed areas are to be regraded and revegetated.
- 2.4 Design plans and develop specifications for all conditions encountered on project site.

### CTL's abilities to complete the project scope and goals:

Tim Darrah will be the project manager for CTL. All communication through the owner for the duration of the project will be through Mr. Darrah. Mr. Darrah has the authority to engage any of CTL's staff or services for the completion of the project.

CTL has referenced several projects in (section 5) that were completed on time and on budget. CTL uses the following project Management outline. CTL has accounting software that can provide work in progress reports weekly.

### Plan Schedule Management

- Define Scope
- Sequence scope tasks
- Estimate Resources and cost
- Estimate Durations and cost to complete tasks
- Develop Schedule
- Control Schedule

CTL provides services to several projects throughout the year that are constructed timely and efficient.

### **Construction Management Plan**

- Project Organization
- Project Planning
- Project Monitoring
- Project Control

CTL completes several projects a year that involve: civil site design, stormwater and drainage control, construction administration, construction and testing, geotechnical engineering, surveying and environmental engineering.



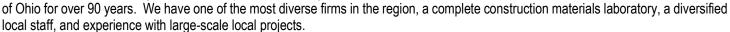
# SECTION 3 CORPORATE HISTORY AND QUALIFICATIONS



### **Description of the Firm**

CTL Engineering, Inc. is a full service *consulting engineering, testing and inspection company* with a significant amount of experience in the construction industry. We have over 250 employees including Registered Professional Engineers, Geologists, Metallurgists, Chemists, and a variety of Certified Engineering Technicians. CTL Engineering is qualified to provide services in the following disciplines: Civil and Municipal Engineering, Surveying, Observation and Testing of Construction Materials and Processes, Geotechnical Engineering, Environmental Services, Mechanical and Metallurgical Analysis, Non-Destructive Evaluations, Chemical Analysis, Roofing Design and Inspection, Building Envelope Evaluation, Pavement Design, Structural Steel and Product Testing.

CTL Engineering was established in 1927 and has maintained a presence within the State of West Virginia for over 30 years and throughout the State





CTL Engineering operates under the guidance of our Quality System Manual, which addresses all requirements of ASTM E 329 "Standard Practice for Use in Evaluation of Testing and Inspection Agencies as Used in Construction," and AASHTO R18

"Establishing and Implementing a Quality System for Construction Materials Testing Laboratories."

CTL Engineering is regularly inspected by agencies such as the State Transportation Departments, the Cement and Concrete Reference Laboratory (CCRL) and the U.S. Army Corps of Engineers. Also, the National Institute of Science and Technology (NIST) and AASHTO accredit us in testing of concrete, soils, aggregates and asphalt.

- > CTL is regularly retained to provide services for private and public entities, (WVDEP, Army Corp of Engineers, West Virginia University, West Virginia University Hospitals, Mon Health Systems, City of Morgantown, MUB and other Municipalities)
- > CTL personnel are fully trained and equipped to perform the required task throughout the project
- > CTL Engineering emphasizes good communication and interpersonal skills that make our personnel valuable assets
- > CTL takes pride in completing projects in a **cost effective** and **timely manner**









**WallacePancher Group** (WPG) is a full-service engineering and environmental consulting firm that provides cost effective solutions to private and public clients. WPG's dedicated and professional staff are experts in all aspects of project planning, civil, structural and municipal engineering, environmental compliance, landscape architecture, and surveying. Let WPG take your project from Concept to Construction.

### Highway/Transportation

- Airport Planning and Design
- Highway Design Interstate/Expressway/Streets
- Lighting and Electrical
- Interchange Modification Studies
- Traffic Enhancement/Hazard Elimination Studies
- Traffic Impact Studies
- Drainage Studies
- Construction Administration

### Land Development Design

- Commercial, Industrial, and Residential Projects
- Municipal Ordinance and Zoning Compliance
- Site Layout and Parking Design
- Stormwater Management
- Hydrologic and Hydraulic Analysis and Design
- Erosion and Sediment Pollution Control
- NPDES Permitting
- Design Development and Construction Documents
- ADA Accessibility Analysis and Design

### Structural Engineering

- Complex Bridge Design
- Bridge Inspections
- Structural Steel Repair and Strengthening
- Concrete Repair and Reconstruction
- Retaining Walls
- Historic Bridge Rehabilitation
- Shoring Structures for Repairs
- Contractor Services

### **Environmental Compliance**

- Wetland Delineation and Stream Biomonitoring/ Sampling
- State and Federal Permitting and Document Preparation
- Mitigation Planning and Design
- Project Alternatives Analysis
- Freshwater Macroinvertebrate Sample Processing and Taxonomic Identification

### Landscape Architecture

- Site Inventory and Analysis
- Land Use/Master Planning
- Streetscape/Urban Planning and Design
- Planting/Grading Plans
- Graphic Design and Illustrative Drawings
- ADA Accessibility Analysis & Design
- Cultural/Historic Landscape Design
- Park and Resort Design

### Surveying and Right-of-Way

- Topographic Base Map Preparation
- Property Boundary
- Courthouse Research
- Legal Descriptions
- ALTA Surveys
- Construction Stakeout
- Right-of-Way Negotiation and Exhibits
- Pipeline Corridors
- GIS Data Acquisition and Processing

### Municipal Engineering

- Storm and Sanitary Sewer Design
- Water Supply, Treatment and Distribution
- Water Booster Stations
- Rate Studies
- Wastewater Collection and Treatment
- Wastewater Lift Stations
- Bidding Documents and Construction Administration

### Construction Administration and Observation


- Bid Document Preparation
- Contractor Pay Application Review
- Payroll Compliance Reviews
- Progress Meetings
- Change Order Review and Coordination
- Record Drawing Preparation
- Construction Observation

www.wallacepanchergroup.com





## **Stream Design Services**



WallacePancher Group was founded in 2001 with a focus on stream restoration, and in those years has completed nearly one hundred projects on a variety of streams and rivers across the country. Our team of engineers and environmental scientists work together to ensure the stream functions both structurally and ecologically post-construction. We use Natural Channel Design techniques to repair and stabilize stream degradation issues, while also improving stream water quality and ecology. We have worked in many states with a proven track record of project success and agency recognition for quality stream projects.

We also have significant stream construction and management experience, which aids in preparing design plans that can efficiently be constructed. Our staff work on-site with contractors to fully explain the plans and make necessary adjustments in the field as site conditions and available construction materials dictate.

### SERVICES PROVIDED:

- Streambed and Bank Stabilization
- Site Layout and Grading
- Stormwater Management
- Floodplain/Stream Reconnection
- Erosion & Sediment Pollution Control Design
- NPDES Permitting
- Riparian Buffer Restoration
- Habitat Development and Preservation

STREAMS & WETLANDS



# **AML & Relevant Project Experience**

### **HIGHWALLS**

- Anderson Highwalls, WVDEP
- Peninsula Highwalls, WVDEP
- St. Clair Portals, WVDEP
- Collins Mining, ODNR
- Miller Mining, ODNR

### **OPEN PITS**

- Shinn's Run Portals, WVDEP
- Jones Trucking, ODNR
- General Clay #1 & #2, ODNR

### **OPEN MINE SHAFTS**

- Kennel Mine Closure, MDE, AMLD
- Frostburg North Closure, MDE, AMLD
- Zilman Closure, MDE, AMLD

### **REFUSE PILES**

- Hopewell Church Refuse & AMD, WVDEP
- Ream Refuse Pile, WVDEP
- Williams Refuse Pile, Private
- Harrison Power Plant, Allegheny Power

### MINE SUBSIDENCE

- Fairmont Subsidence, WV DEP
- Lower Consol Road MDE, AMLD
- Terra Haute Airport, IN AML
- Farmington UMC, WV DEP Emergency
- Morningside Baptist, WV DEP Emergency
- Eccles Subsidence, WV DEP
- McArthur Subsidence, WV DEP
- Mark Kempner, NJ Private
- WV BRIM
- OMSIUA



## MINE DRAINAGE/STREAM RESTORATION

- St. Clair Portals, WV DEP
- Aarons Run, MDE, AMLD
- Deckers Creek, WVDEP

### **LANDSLIDES**

- Douglas Avenue Landslide, MDE, AMLD
- Schramm Landslide, MDE, AMLD
- Gordon Landslide, MDE, AMLD
- East Franklin Landslide, MDE, AMLD
- Cheat Neck Landslide, WV DEP
- McCourt Landslide, ODNR
- Caldonia Hill Slope Stability, MDE, AMLD

### WATER SUPPLY REPLACEMENT

- Douglas Avenue Stormwater System Repair, MDE, AMLD
- Bald Knob & Potomac Hollow Water Investigations, MDE, AMLD
- Pee Wee Hill Supply Design, MDE, AMLD
- Pee Wee Will Water Feasibility Study, MDE, AMLD
- Fairview Water Feasibility, WV DEP
- Tioga Water Feasibility, WV DEP



# SECTION 4 ATTACHMENTS CCQQ RPEM

						DD4	\ IF ^	T FY	DED	IENO	c n-	-01		NITO				PAR		IARY S ATION/		
						PRC	JEC	TEX	PER	IENC	E RE	QUIR	EME	NTS					*** M=	-Manag rofess	gemen	
PROJECT	Exp. Basis C=Corp. P=Personal	Additional Info Provided in Section (s)	Abandoned Surface Mine Reclamation	Abandoned Deep Mine Reclamation	Portal/Shaft Closure	Hydrologic/Hydraulic Design/Eval.	Remining Evaluation	Mine Refuse/ Fire Abatement	Subsidence Investigation Mitigation	Hazardous Waste Disposal	Project Specifications	Water Quality Fushination Mitination/ Replacement	Construction Inspection/Management	Water Treatment	Structure Removal	Stream Restoration	Geotechnical/Stability	PATRICK GALLAGHER, PE	TIM DARRAH	JOSEPH STANLEY	CARL SELFRIDGE	Millard Nicholson
MORGANTOWN ANDERSON HIGHWALLS (WV AML '12)	С			х	х	х					х							MP	МР	Р		Р
SCHRAMM - GORDON -EAST FRANKLIN LANDSLIDES (MD AML '12)	С		х	х							х						х	MP	МР	Р	Р	
DOUGLAS AVENUE STORMWATER SYSTEM (MD AML '12)	С					х						х						MP				
FAIRMONT SUBSIDENCE (WV AML '12)	С	Profile		х					х		x						х	MP	МР	Р	Р	Р
DOUGLAS AVENUE LANDSLIDE (MD AML '12)	С			х		х			х		x						х	MP	МР	Р	Р	Р
LOWER CONSOL ROAD SUBSIDENCE (MD AML '11)	С		х	х					x		х						х	МР	МР	Р	Р	Р
BALD KNOB WATER SUPPLY STUDY (MD AML '12)	С					х						х						MP	MP			T
SHINNS RUN PORTALS (WV AML '11)	С	Profile		х	х												х	MP	MP	Р	Р	F
REAM REFUSE PILE (WV AML '10)	С	Profile	х					х										MP	МР	Р		
PEE WEE HILL WATER SUPPLY (MD AML '10)	С											х						MP	MP			T
TERRA HAUTE AIRPORT (IN AML '10)	С			х	х				х		x						х	MP	МР		Р	
KENNEL MINE CLOSURE (MD AML '10)	С		х	х	х						х							MP	MP	Р	 	
FROSTBURG NORTH CLOSURE (MD AML '10)	С		x	х	х						x							MP	МР	Р		
PEE WEE HILL WATER FEASIBILITY (MD AML '10)	С											х						MP	МР		Р	
WILLIAMS REFUSE PILE #2 (Private AML '09)	С		х			х	х			х	x	х	х	х			х					
PENINSULA HIGHWALLS (WV AML '09)	С	Profile	х	х		х			х		x						х	MP	МР	Р	Р	F
ST. CLAIR PORTALS (WV AML '09)	С	Profile	х	х	х	х					х					х	х	MP	MP	Р	Р	F
CHEAT NECK LANDSLIDE (WV AML '09)	С	Profile			х	х					х						х	MP	MP	Р	Р	Т
FARMINGTON UMC (WV DEP EMER. '09)	С								х		х							MP	МР		Р	Т
MORNINGSIDE BAPTIST (WV DEP EMER. '09)	С								х		x							MP	МР		Р	
COLLINS MINING (ODNR FOR. '09)	С		х								x							MP	МР	Р		
FAIRVIEW WATER FEASIBILITY (WV AML '09)	С											х						MP	МР			
AARON'S RUN (MD AML '09)	С	Profile	х			х					x	х		х		х		MP	МР	Р		
ECCLES SUBSIDENCE (WV AML '08)	С								х		х						х	MP	MP		Р	
McARTHUR SUBSIDENCE (WV AML '08)	С								х								х	MP	МР		Р	
TIOGA WATER FEASIBILITY (WV AML '08)	С											х						MP	МР			
McCOURT LANDSLIDE(ODNR FOR. '08)	С		х			х					x						х	MP	MP	Р	Р	T
JONES TRUCKING (ODNR FOR. '08)	С		х								x							MP	МР	Р		Т
MILLER MINING (ODNR FOR. '08)	С					х					х	х						MP	МР	Р		T
ZILMAN CLOSURE (MD AML '08)	С			х	х						х							MP	МР	Р		T
CALDONIA HILL SLOPE STABILITY (MD AML '08)	С		х														х	MP	MP			t
WEST VIRGINIA BRIM (2005 - 2012) 42 Projects	С								х								х	MP	МР		Р	T
OMSIUA (2005 - 2010) 47 Projects	С								х								х	MP	МР		Р	T
(2005 - 2008) 20 Additional AML Projects for WV, MD, OH, PA	c		x	х	х				x		x	х	х				х	MP	MP		Р	+

<sup>\*</sup>List whether project experience is corporate or personnel based or both.

\*\*Use this area to provide specific sections or pages if needed for reference.

\*\*\*List Primary Design personnel and their functional capacity for the projects listed.

WEST VIRGINIA DEPARTMENT OF ENVIRONMENTAL PROTECTION  AML CONSULTANT CONFIDENTIAL QUALIFICATION QUESTIONNAIRE "Attachment B"								
AML	CONSULTA	NT CONFIDENTIA	L QUALIFICATION QUES	STIONNAIR	E "Attachment B"			
PROJECT NAME		DATE (DAY, MONT	H, YEAR)	FEIN				
EOI - Sardis (Saas) Landslide	9/01/2020		55-063-18	34				
1. FIRM NAME	2. HOME OFFICE	BUSINESS ADDRESS	3. FORMER	FIRM NAME				
CTL Engineering, Inc.		2860 Fisher Roa			Testing Laboratories			
	Columbus, OH 4	3204						
4. HOME OFFICE TELEPHONE	5. ESTABL	ISHED (YEAR)	6. TYPE OWNERSHIP	1	6a. WV REGISTERED DBE			
46141000	1005	1000	Individual <u>Corpora</u>		(Disadvantaged Business			
(614) 276-8123	CTL-1927	CTL-WV 1983	Partnership Joint-V	enture	Enterprise) YES NO			
6. PRIMARY AML DESIGN OFFICE: ADDITIONAL CHAPLIN Road, Morgantown, WV	26501/ 3	04-292-1135/ CK S	Satyapriya, President / N	Morgantown	- 16			
7. NAMES OF PRINCIPAL OFFICERS OR CK Satyapriya, President	MEMBERS O	F FIRM	8a. NAME, TITLE, & TELE Ali Jamshidi, Treasurer					
9. PERSONNEL BY DISCIPLINE								
2 ADMINISTRATIVE	- ECOLOG	TSTS	- LANDSCAPE ARCHI	TECTS	1 STRUCTURAL ENGINEERS			
- ARCHITECTS	- ECONOM		- MECHANICAL ENGIN		2 SURVEYORS/RODMEN			
- BIOLOGIST	- ELECTR	ICAL ENGINEERS	1 MINING ENGINEERS	S	- TRAFFIC ENGINEERS			
4 CADD DESIGNERS		NMENTALISTS	- PHOTOGRAMMETRIS		X OTHER,			
- CHEMICAL ENGINEERS	- ESTIMA		- PLANNERS: URBAN		2 Geotechnical Drillers			
2 CIVIL ENGINEERS	- HISTOR	STS/GEOTECH ENG.	<ul><li>SANITARY ENGINES</li><li>SOILS ENGINEERS</li></ul>		2 Driller Helpers			
7 CONSTRUCTION INSPECTORS - DESIGNERS	1 HYDROL		1 SPECIFICATION W		3 Geotechnical Engineers 4 Laboratory Technicians			
1 DRAFTSMEN	I_IIIDNOL	091515	STECIFICATION WI	KITEKS	Laboratory recimiterans			
					36 TOTAL PERSONNEL			
TOTAL NUMBER OF WV REGISTER	ED PROFESS	ONAL ENGINEERS I	N PRIMARY OFFICE:	3				
*RPEs other than Civil and			ing documentation that o	qualifies t	them to			
supervise and perform this	type of wo	ck.						
The TOTAL PERSONNEL number is for	CTL Engine	eering, Inc. Morg	gantown, WV Office					
TOTAL PERSONNEL for CTL Engineeri	ng, Inc. i	s 250, which incl	udes the Morgantown Offi	ice.				
10. HAS THIS JOINT-VENTURE WORKED	TOGETHER 1	BEFORE?  YES						

NAME AND ADDRESS:	SPECIALTY:	WORKED WITH BEFORE
		Yes
		No
IAME AND ADDRESS:	SPECIALTY:	WORKED WITH BEFORE
		Yes
		No
AME AND ADDRESS:	SPECIALTY:	WORKED WITH BEFORE
		V
		Yes
		No
AME AND ADDRESS:	SPECIALTY:	WORKED WITH BEFORE
		Yes
		163
		No
AME AND ADDRESS:	SPECIALTY:	WORKED WITH BEFORE
		Yes
AME AND ADDRESS:	SPECIALTY:	No WORKED WITH BEFORE
AWE AND ADDRESS.	SI ECIALI I.	WORKED WITH BEFORE
		Yes
		No.
IAME AND ADDRESS:	SPECIALTY:	No WORKED WITH BEFORE
		Yes
		No
AME AND ADDRESS:	SPECIALTY:	WORKED WITH BEFORE
		V.
		Yes
		No
IAME AND ADDRESS:	SPECIALTY:	WORKED WITH BEFORE
		Yes
		165
		No

Are your firm's personnel experienced in Abandoned Mine Lands Remediation/Mine Reclamation Engineering? YES Description and Number of Projects: CTL Engineering has completed more than 800 AML related projects nationally and internationally. See attached "AML Past Project Experience" for some specific examples. CTL completes un excess of 100 testing projects each year. NO В. Is your firm experienced in Soil Analysis? Description and Number of Projects: Our in-house laboratories perform all ASTM mechanical, organic and in-organic analyses for soils. Our labs are certified by WVDOH, OEPA and US Corps of Engineers. NO Is your firm experienced in hydrology and hydraulics? YES Description and Number of Projects: Each of our site design and AML projects require hydrology & hydraulic evaluations. We estimate that annually, we complete more than 100 projects requiring hydrology design. NO D. Does your firm produce its own Aerial Photography and Develop Contour Mapping? Description and Number of Projects: However, we annually complete more than 25 projects requiring aerial photography & mapping. While we sub-contract the aerial photography, in-house we provide GPS, surveying and develop the contouring as needed. CTL deploys a drone to support contour mapping typicall for sites less than 10 acres. Is your firm experienced in domestic waterline design? (Include any experience your firm has in Ε. evaluation of aquifer degradation as a result of mining.) Description and Number of Projects: We have completed numerous waterline design projects and our in-house staff has more than 50 years of combined experience with aquifer degradation. NO Is your firm experienced in Acid Mine Drainage Evaluation and Abatement Design? Description and Number of Projects: CTL has developed more than 20 active and passive treatment YES systems for AMD. More than 50 of our AML Design projects required some form of AMD evaluation and design. NO

13. PERSONAL HISTORY STATEMENT OF PRINCI	DATE AND ACCOUNTED DECRONGING	THE HOD AND DROTTERS DEGLESS /FI			
data but keep to essentials)	PALS AND ASSOCIATES RESPONSIBI	LE FOR AML PROJECT DESIGN (FU	irnish complete		
NAME & TITLE (Last, First, Middle Int.)	T	VENDO OF EVDEDIENCE			
Gallagher, Patrick E., PE	YEARS OF AML DESIGN EXPERIENCE:	YEARS OF EXPERIENCE	YEARS OF DOMESTIC		
President, Project Manager	39	EXPERIENCE: 39	WATERLINE DESIGN EXPERIENCE: 32		
Brief Explanation of Responsibilities President of CTL Engineering of WV, along with the management of the indivinctude marketing, proposal preparation, report preparation. Projects successfull Investigations, Dam Stability Analyses, Naclamation Designs, Failure Investigation EDUCATION (Degree, Year, Specialization) B.S., 1975, Civil Engineering B.S., 1975, Equivalent, Geology	vidual engineering projects. client contact, supervision y completed by Mr. Gallagher i Mine Subsidence Evaluations, M	His administration and ma of design personnel, schedu include: Geotechnical Investi	nagement responsibilities ling, budget control, and gations, Foundation Design		
MEMBERSHIP IN PROFESSIONAL ORGANIZATIONS American Society of Civil Engineers Society of Mining Engineers of A.I.M.E. Triangle Fraternity of Engineers, Archit International Society of Soil Mechanics American Institute of Professional Geolo 13. PERSONAL HISTORY STATEMENT OF PRINCI	ects and Scientists and Foundation Engineers gists	REGISTRATION (Type, Year, S Registered Professional Eng Virginia, 1984-Ohio, 1983-M Pennsylvania, 2006-Wyoming, Certified Professional Geol Professional Surveyor, 19	ineer; 1983-West aryland, 1993- 2006-North Carolina ogical Scientist - 1984 95-West Virginia		
data but keep to essentials)					
NAME & TITLE (Last, First, Middle Int.)		YEARS OF EXPERIENCE			
Selfridge, Carl G. Department Head, Geotechnical Services	YEARS OF AML DESIGN EXPERIENCE: 10	YEARS OF AML RELATED DESIGN EXPERIENCE: 10	YEARS OF DOMESTIC WATERLINE DESIGN EXPERIENCE:		
Brief Explanation of Responsibilities Deartment Head Geotechnical Engineering analysis & recommendations, program deve  EDUCATION (Degree, Year, Specialization)	lopment for investigative and		cal reporting, foundation		
Graduate Studies, 1996-1999, Civil Engin B.S., 1996, Civil Engineering, Geotechni A.S., 1994, Engineering Science A.A.S., 1991, Mechanical Technology - De	eering (Geotechnical) cal and Structural				
MEMBERSHIP IN PROFESSIONAL ORGANIZATIONS		REGISTRATION (Type, Year, S	tate)		
Fellow of the American Society of Civil Timber Framers Guild, Construction Insti		Engineering Intern (EI), 1996, New York Level II Drilling Inspector, 1999, PennDOT			

13. PERSONAL HISTORY STATEMENT OF PRINCIP data but keep to essentials)	PALS AND ASSOCIATES RESPONSIBI	E FOR AML PROJECT DESIGN (Fur	nish complete	
NAME & TITLE (Last, First, Middle Int.)		YEARS OF EXPERIENCE		
Darrah, Timothy A.	YEARS OF AML DESIGN EXPERIENCE:		YEARS OF DOMESTIC	
Civil Site Dept. Mgr., Project Manager	25	EXPERIENCE: 25	WATERLINE DESIGN EXPERIENCE 25	
Brief Explanation of Responsibilities Mr. Darrah is presently responsible for reclamation design, commercial and resid client contacts for all surveying proje include drafting, writing of property de of surveying and civil engineering related HEC-1, HEC-RAS and various other engineers	dential development projects. ects including topographic, prescriptions, hydrology calculated duties. He is also proficies	He is also responsible for s roperty and construction layo ations, quantity calculations	cheduling, invoicing and out. Mr. Darrah's duties and various other forms	
EDUCATION (Degree, Year, Specialization) B.S., 1988, Civil Engineering Technology				
MEMBERSHIP IN PROFESSIONAL ORGANIZATIONS		REGISTRATION (Type, Year, Sta	ate)	
13. PERSONAL HISTORY STATEMENT OF PRINCIP data but keep to essentials)	PALS AND ASSOCIATES RESPONSIBI	E FOR AML PROJECT DESIGN (Fur	nish complete	
NAME & TITLE (Last, First, Middle Int.)		YEARS OF EXPERIENCE		
Stanley, Joseph Project Manager	YEARS OF AML DESIGN EXPERIENCE:	YEARS OF AML RELATED DESIGN EXPERIENCE: 11	YEARS OF DOMESTIC WATERLINE DESIGN EXPERIENCE: 8	
Brief Explanation of Responsibilities				
Mr. Stanley is responsible for Reclar Residential Development, Valley Fill Foo Groundwater Inventory. PC Software includ Access.	otprinting, Surveying, Subside	lence Surveys, Pre-Blast Surve	eys, Acid Base Accounts,	
EDUCATION (Degree, Year, Specialization)				
A.S., 2001 Civil -Engineering Technology	Drafting & Design			
A.S., 2001 Civil -Engineering Technology  MEMBERSHIP IN PROFESSIONAL ORGANIZATIONS		REGISTRATION (Type, Year, Sta	ate)	

13. PERSONAL HISTORY STATEMENT OF PRINCIP data but keep to essentials)	PALS AND ASSOCIATES RESPONSIB	LE FOR AML PROJECT DESIGN (Ft	ırnish complete
NAME & TITLE (Last, First, Middle Int.)		YEARS OF EXPERIENCE	
Grani, Joe Branch Manager (WV) Geotechnical Manager	YEARS OF AML DESIGN EXPERIENCE:	YEARS OF AML RELATED DESIGN EXPERIENCE: 27	YEARS OF DOMESTIC WATERLINE DESIGN EXPERIENCE: 0
Brief Explanation of Responsibilities			·
Mr. Grani is the Branch Manager of the W Engineering Department for CTL Enginee classification of soil and rock, field geotechnical evaluations. Engineering analysis, slope stability analysis, earth EDUCATION (Degree, Year, Specialization)  B.S., 1991, The Ohio State University, Cart	ring of West Virginia. Joe safety procedures, assignme evaluations include subsident pressure coefficients and resident to the subsideration of the subsider	e is involved in the managent of project specific lab ce evaluation, foundation re	rement of field drilling, o testing, and performing
M.S., 1994, The Ohio State University, Co	ivil Engineering	T	
MEMBERSHIP IN PROFESSIONAL ORGANIZATIONS ASHE ACEC		REGISTRATION (Type, Year, S Civil Engineering Professio Ohio	

## 14. PROVIDE A LIST OF SOFTWARE AND EQUIPMENT AVAILABLE IN THE PRIMARY OFFICE WHICH WILL BE USED TO COMPLETE AML DESIGN SERVICES.

### OFFICE EQUIPMENT

3 HP Color Plotters HP Color Scanner Duplicating equipment, copiers, blueprinting, laser printers, etc. Facsimile Machine

#### DESIGN SOFTWARE

Windows 10 based operating systems

Microsoft Office 2019 is used for word processing, spreadsheet creation, data processing, and presentation creation. Alternative software including Corel Suite is available, if necessary Project designs and specifications are produced in our Computer Aided Drafting and Design (CADD) section using all versions of AutoCAD including Release 2020.

Hydrogeologic Studies MODFLO MODPATH SURFER CAPZONE GWPATH SKUGIS PHREEOCI WATEQ4F Groundwater for Windows Civil Engineering Software Civil 3D 2019-2020 (AutoCADD) - 1 Seats Profiling Civilsoft TR-20 & TR-55 SEDCAD HEC 1 & 2 HEC-RAS Arc GIS ArcPAD Carson Software Geotechnical GINT STABL6 SHAFT WSPRO Various Bridge, Pavement, Pile and Foundation Software

#### SURVEY EQUIPMENT

- 8 Trimble GPS Systems 6-R8 Receivers & 2- R10 Receiver
- 6 Total Stations (1- Robotic)
- DJI Inspire II Drone
- NAK Micrometer Level System & Direct Levels
- 4X4 Vehicles, including ATV for off-road use
- 2-Way Radios

### SUBSURFACE INVESTIGATION EQUIPMENT

• CTL Engineering Inc.'s subsurface exploration equipment is adaptable for use on barges or all terrain vehicles (ATV's). CTL can mobilize special equipment or a fleet of drilling rigs to a particular project requiring multiple units. CTL Engineering currently owns and operates twelve (12) drill rigs with a capacity of drilling to a depth of 500 feet. Other equipment includes large diameter soil boring and rock core sampling equipment, in-situ pressure meters, field vane, GUS Sampler along with other field sampling and testing.

•

• CTL's drill rigs are rotary drilling rigs equipped to conduct standard split-spoon sampling with the use of hollow-stem augering, continuous sampler, casing with advancer, air and mud rotary, down-hole hammer, etc. The rigs are also equipped with Moyno pumps, wire-line or standard coring equipment for proper and efficient execution of a subsurface investigation program.

•

- For this proposal, CTL owns and operates the following rigs:
- 1996 CME 45C Skid, trailer, and/or Truck Mounted Drill Rig System
- 1988 CME 55 Truck Mounted Rig
- 1978 CME 75 Truck Mounted Rig
- 1985 CME 75 Truck Mounted Rig
- 1987 CME 75 Truck Mounted Rig
- 2012 CME 550X Rubber Tired ATV Mounted Rig
- 2015 CME 550X Rubber Tired ATV Mounted Rig
- 1995 SIMCO 4000 Rubber Track Mounted Rig
- 2002 CME 55 Rubber Track Mounted Rig
- 2005 CME 550 Rubber Track Mounted Rig
- 2015 Mobile B-57 Rubber Track Mounted Rig
- Mobile "Minuteman" Small Portable Drilling Rig with Tripod System
- Portable Electric Core Drill with Truck Mount System

- Portable barges for water borne drilling (including supply boats w/outboard motors)
- In-situ permeability apparatus
- Single or double ring field infiltrometers for hydraulic conductivity testing
- Down hole temperature gauges
- Color Borehole Camera with 300 foot range
- Ground Penetrating Radar Undisturbed shelby tube sampling devices
- Standard penetration testing equipment (1", 2", 3" split spoons)
- Settlement probes
- Tripod portable drilling equipment for interior drilling with 7 feet of clearance
- CBR equipment
- Hand Augers
- Solid flight augers 4" O.D.
- Hollow stem augers 33", 43", 63" 83" I.D.
- Rotary drilling capability up to 12" O.D.
- Hydro Punch In-situ groundwater monitoring
- Conventional and wireline coring capabilities (1", 2", 3", & 4")
- Soil-gas survey equipment
- Pump testing equipment
- Decontamination Equipment Steam cleaners, drums, generators, etc.
- Electronic Data Loggers
- Field Sampling equipment for soil, water and groundwater
- Nuclear Densometer Soil Compaction
- PID, FID, CGI and various field monitoring equipment
- Groundwater and Soil Remediation Equipment
- Mobile activated carbon system
- Air and chemical stripping of soils and water

### 15. CURRENT ACTIVITIES ON WHICH YOUR FIRM IS THE DESIGNATED ENGINEER OF RECORD

PROJECT NAME, TYPE AND LOCATION	NAME AND ADDRESS OF OWNER	NATURE OF YOUR FIRM'S RESPONSIBILITY	ESTIMATED CONSTRUCTION COST	PERCENT COMPLETE
Geotechnical Engineering	ODOT District 9 ODOT District 6	Geotechnical Engineering and Drilling	NA	80%
WV Statewide Drilling Contract	WVDOT Charleston, WV	Geotechnical Engineering and Drilling	NA	2019-2020
Guernsey Power Plant Mine Grout Project Cambridge, Ohio	Gemma Power Systems Glastonbury, CT	Surveying and Site Design, Geotechnical Engineering and Drilling	CTL Fee's \$500,000	90%
Highway Geotechnical Engineering Multiple Counties, Indiana 10 Projects	INDOT Indianapolis, IN	Geotechnical Engineering	CTL Fees \$330,000	40%-80%
Gateway Development Commercial Development Morgantown, WV	MAGCS, LLC 308 Cheat Road Morgantown, WV 26508	Civil Site Design, Surveying, Geotechnical Engineering	\$15,000,000	90%
WVDOT District Engineering Contract, (Inspection and Materials)	WVDOT District 4 and 7	Engineering	NA	2020
TOTAL NUMBER OF PROJECTS: 20				

16. CURRENT ACTIVITIES	ON WHICH YOUR FIRM IS	S SERVING AS A SUB	-CONSULTANT TO OTHERS				
PROJECT NAME, TYPE AND LOCATION	NATURE OF FIRMS RESPONSIBILITY	NAME AND ADDRESS OF OWNER	ESTIMATED COMPLETION DATE	ESTIMATED CONSTRUCTION COST			
		OWNER		ENTIRE PROJECT	YOUR FIRMS RESPONSIBILITY		
Fremont City Schools 4 elementary schools	Civil Site Design and Surveying	SSOE Group, 1001 Madison Ave. Toledo, Ohio	2020	\$52,000,000	\$400,000		
Cacapon Resort	Civil Site Design and Surveying	Paradigm Architecture 2223 Cheat Rd. Morgantown, WV	2019	\$25,000,000	\$140,000		
Sunnyside TIF Project	Geotechnical Engineering and Surveying	Herbert, Rowland and Grubic, Inc 829 Fairmont Road Morgantown, WV	2019	\$6,000,000	\$50,000		
Arizona Infrastructure Project	Civil Site Design	Rizzo International	2020	NA	\$150,000		
West Run Widening Morgantown, WV	Surveying and Geotechnical	Herbert, Rowland and Grubic (HRG)	2020	\$28,000,000	\$175,000		

17. COMPLETED WORK WITHIN LAS	T 5 YEARS ON WHICH YOUR FIRM WAS	THE DESIGNATED ENGINEER OF RECOR	D	
PROJECT NAME, TYPE AND LOCATION	NAME AND ADDRESS OF OWNER	ESTIMATED CONSTRUCTION COST	YEAR	CONSTRUCTED (YES OR NO)
WVU Aquatic Center Morgantown, WV	West Virginia University	\$45,000,000	2018	YES
Maple Drive Extension	Mon General Hospital	\$1,800,000	2015	YES
WVUH Drug Rehab Center	WVU Hospitals 1 Medical Center Drive Morgantown, WV 26506	\$30,000,000	2018	YES
Southern WV Drilling	Department of Environmental Protection Office of the AML	\$650 <b>,</b> 000	2017- 2018	YES
University Park	Glenmark Holding, LLC	\$20,000,000	2013	YES
Harrison Power Station Landfill Const. Services Shinnston, WV	FirstEnergy Corporation 800 Cabin Hill Drive Greensburg, PA 15601	\$1,100,000	2015	YES
Multiple County Highway Segments Construction Inspection	ODOT Districts 2,4,6,9 and 12	NA	2010-2016	YES

	K WITHIN LAST 5 YEARS ON WHICH YOUR FIRM WAS RESPO	WHICH YOUR FIRM HAS BEEN A SUB- ONSIBLE)	-CONSULTA	NT TO OTHER FI	RMS (INDICATE PHASE		
PROJECT NAME, TYPE AND LOCATION	NAME AND ADDRESS OF OWNER	ESTIMATED CONSTRUCTION COST OF YOUR FIRM'S PORTION	YEAR	CONSTRUCTED (YES OR NO)	FIRM ASSOCIATED WITH		
Mark West Site Processig Plant Nobel County, OH	West Virginia DOT 1900 Kanawha Blvd. Charleston , WV 25305	\$396,000 Geotechnical Engineering & Construction Observation	2015	YES	Beaver Excavating PO Box 6059 Canton, OH 44706		
I-79 New Exit 142	WVDOT	\$15,000,000 (Geotechnical Engineering, Construction Observation & Testing)	2016	YES	Mountaineer Contracting		
ODOT 113000 FRA 71-17.76 Franklin County, OH	Ohio DOT		2011- 2015	YES	Kokosing Construction Construction Inspection		
Frostburg State University Dorm Frostburg, MD	Maryland University	\$28,000,000	2018	No	PJ Dick Corporation		
19. Use this space to provide any additional information or description of resources supporting your firm's qualifications to perform work for the West Virginia Abandoned Mine Lands Program.  For the past 30 years, CTL has successfully designed more than 200 AML projects. We have worked nationally and internationally on a variety of AML problem sites. We have developed unique solutions that have been applied to site development, AMD Treatment, Mine Subsidence Abatement, Mine Fires and Highwall Elimination. Routinely, CTL is involved with highwall and refuse pile stabilization, extinguishment and landslides.							
20. The foregoing	is a statement of facts.						
Signature:Title: Business Development			pment	Date: September 2, 2020			

NOTE: THIS DOCUMENT WILL BECOME VOID AFTER DECEMBER 31 IN CALENDAR YEAR OF DATE HEREON.

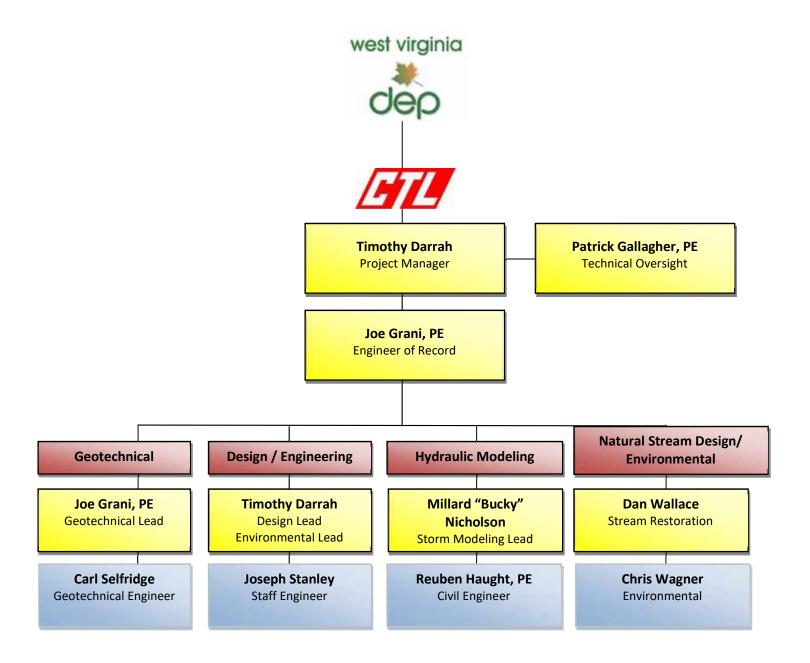
Printed Name: Joseph Stanley



# SECTION 5 ADDITIONAL INFORMATION



# **CTL TEAM ORGANIZATION**





## **CTL Team Key Personnel / Experience**

Tim Darrah | Civil/Site and Surveying Department Manager

Education: B.S. Civil Engineering

**Summary:** Mr. Darrah will serve as the project manager for CTL. Mr. Darrah is presently responsible for department management for municipal engineering, civil site design and surveying projects including topographic, property and construction layout. Mr. Darrah also serves as project manager on various types of civil engineering projects including water, sewer and stormwater designs as well as residential, commercial developments and reclamation design projects. Office work includes site designs, hydrology calculations, quantity calculations, and various other forms of engineering related duties.



#### **Relevant Project Experience**

- Morgantown Anderson Portals & Highwall Abandoned Mine Land Reclamation Design, Morgantown, West Virginia
- Hopewell Church Refuse and Acid Mine Drainage Abandoned Mine Lands, Preston County, West Virginia
- Fairmont (Jackson Addition) Subsidence Project Abandoned Mine Land Reclamation, Marion County, West Virginia
- Shinns Run Portals & Acid Mine Drainage Abandoned Mine Lands Reclamation, Harrison County, West Virginia
- Ream Refuse Piles Abandoned Mine Lands Reclamation, McDowell County, West Virginia
- Cheat Neck (Lenhart) Landslide, Monongalia County, West Virginia
- St. Clair Portals Abandoned Mine Lands Reclamation, Monongalia County, West Virginia
- Morning Star Baptist Church Subsidence, Marion County, West Virginia
- Fairmont United Methodist Church-Subsidence Investigation & Mitigation, Fairmont, West Virginia
- Eccles and MacArthur Subsidence, Raleigh County, West Virginia
- Oakland Public Service District Feasibility Study, Hancock County, West Virginia
- Peninsula Highwalls Abandoned Mine Lands Reclamation, Monongalia County, West Virginia

#### Joseph Grani, P.E. | Geotechnical Engineer

Education: M.S. Geotechnical Engineering, 1994; B.S. Civil Engineering, 1991

**Summary of Experience:** Mr. Grani has over 28 years of experience in the geotechnical field. He is responsible for the supervision of all subsurface exploration projects including landslides, foundation analyses and recommendations for roadways, bridges, sewers, buildings, towers, and tanks. He has also worked on several roadway rehabilitation projects where unsuitable soils were encountered. His innovative solutions to projects have included using geogrid to bridge soft soils and decrease required pavement thicknesses and the use of drying agents such as cement and lime to stabilize the soils. Mr. Grani was the Project Manager for various landslide projects including a 4.70 feet learn the sile and tanks.



including a 1,590-foot long plug pile retaining wall (HEN-110-0.66), and a 1,170-foot long plug pile retaining wall (ADA-125-13.30).

Also, Mr. Grani served as the Project Manager for the geotechnical explorations with varying level of design calculations on over 100 landslides in West Virginia and Ohio. In addition to landslides, in the past 6 years, Mr. Grani has served as Geotechnical Project Manager on over 50 other transportation projects including roadway realignments, as well as bridge and culvert replacements.



## Patrick E. Gallagher, PE, CPGS | Technical Advisor

Education: B.S. Civil Engineering, Minor in Geology

**Summary:** Mr. Gallagher will serve as technical oversight for the project. Projects successfully completed under Mr. Gallagher's direction include: Civil Site Design, Foundation Design, Stormwater Management, Waste Water Design, Roadway Design, Parking Lot Design, Geotechnical Investigations & Design, Site Stability Analyses, Mine Subsidence Evaluations, Failure Investigations and Environmental Investigations and Expert Witness Testimony. Prior to joining CTL Engineering, Mr. Gallagher was the chief of the Abandoned Mine Reclamation Program for the State of Maryland, Department of Natural Resources, and Bureau of Mines. In addition, he was also responsible for overall



engineering/geologic support to the Maryland Bureau of Mines Program. His career began in Pittsburgh as a project geotechnical engineer with Orbital Engineering.

## **Relevant Project Experience**

- ODOT 11-16 Mine Voids Mitigation SR 2, Ottawa County, OH
- Step&J 11-12 Eastern/Patriot Kopperston Refuse Impoundment, Wyoming County, WV
- LP Mineral 11-17 Overhead Conveyor Yearly Inspection, Monongalia County, WV
- MDE 2012 Doughlas Avenue Landslide Repair Project Task Order #9, Allegany County, MD
- WV DEP 12-13 Fairmont (Jackson Addition) Subsidence Project (DEP 15594), Marion County, WV
- CONSOL 2013 Annual Certification Loveridge, Marion County, WV
- Mepco 13-14 Seal Certification Prime No. 1 Mine, Monongalia County, WV
- MDE 2014 Shaft Firehall (TO#22), Frostburg, MD
- Island Creek 2015 North Branch Annual Certifications, Grant County, WV
- MDE 14-15 Aarons Run, Garrett County, MD
- AECOM 14-16 I-79 Interchange Mine Subsidence and Grout Stabilization, Monongalia County, WV
- Beaver 2015 Cowgill Waterline Stability Analysis, Noble County, OH
- MDE 15-16 Upper Georges Creek Stream Sealing Project Acid Mine Drainage, Allegany County, MD

#### Carl Selfridge | Geotechnical Engineer

**Education:** B.S. Civil Engineering Technology

**Summary:** Mr. Selfridge will serve as a geotechnical engineer and provide geotechnical oversight and review for the project. Annually manages 100+ various geotechnical projects including; education, transportation, commercial development and a variety of public and private clients. Mr. Selfridge is responsible for directing all aspects of the Geotechnical Engineering Department for CTL Engineering of West Virginia, Inc.

This includes the management of field drilling activities, field classification of soil and rock, field and laboratory safety procedures, the assignment of a laboratory testing program, and performing geotechnical evaluations. Engineering evaluations include foundation recommendations, settlement analysis, slope stability analysis, earth pressure coefficients and report preparation.



## **Relevant Project Experience**

- Eccles and MacArtur Subsidence-Subsidence Investigation & Mitigation. Raleigh County, W.V.
- Shinns Run Portals & AMD-AML Reclamation & Geotechnical Services. Harrison County, W.V.
- Tunnel Ridge Slurry Cell A-Piezometer Installations & Geotechnical Services. Ohio County, W.V.
- Pine Creek: Omar Landfill-Geotechnical Services. Logan County, W.V.
- WV State- wide Landfill-Geotechnical Services.
- Buzzard Pond Dam-Geotechnical Services. Marshall County, W.V.



#### Millard "Bucky" Nicholson | Civil Engineer

Education: B.S. Civil Engineering

**Summary:** Mr. Nicholson will serve as the Stormwater Modeling Lead. Mr. Millard L. Nicholson Jr. is a Staff Engineer, Project Manager, and CAD Designer in the Morgantown, West Virginia office of CTL Engineering, Inc. His responsibilities include assisting in the planning and design of civil site design projects involving land planning and site development aspects, stormwater for MS4 communities and permitting. He is proficient in AutoCAD Civil 3D, HEC-RAS, TR-55, Hydraflow Hydrographs, Microsoft Word, and Microsoft Excel. His projects include commercial and residential properties, mine and energy sites, and, also, state, county, and local roads. Mr. Nicholson expertise in stormwater and hydraulic modeling are



crucial for any project CTL completes. All site development designs are coordinated through Bucky and rely on his calculations and analyses for site specific specifications. Bucky has completed numerous studies and analyses in support of modification to FEMA Flood Maps via LOMR (Letter of Map Revision) process. He has modeled several sites using HEC-RAS to determine the actual floodplain limits. Bucky also is our lead for green design in stormwater, such as biocells and rain gardens. Ditch calculations and drainage areas are other examples of Bucky's experience.

#### **Relevant Project Experience**

- -LOMR and FEMA permits various locations in West Virginia
- Site Development stormwater design, various locations in West Virginia
- Hydraulic Modeling for Bridge Analysis, Monongalia County, West Virginia
- Fairmont Subsidence Abandoned Mine Land Reclamation, Marion County, West Virginia
- Morgantown Anderson Highwalls Abandoned Mine Land Reclamation Design, Monongalia County, West Virginia
- Shinns Run Portals Abandoned Mine Land Reclamation & Portal Closure, Harrison County, West Virginia
- Williams Refuse Pile Land Reclamation, Harrison County, West Virginia

#### James P. Gowarty | Construction Services Manager

**Education:** B.S. Civil Engineering, 1990; A.S. Mechanical Engineering, 1990 **Summary:** Mr. Gowarty will serve as the Construction Services Lead for the Project. As the Construction Services Manager for CTL Engineering of West Virginia Inc., Mr. Gowarty is responsible for supervising field and laboratory technicians. He is also responsible for report writing for field and laboratory testing, project management, client contact, estimating, proposals and invoicing for Construction Services Department. Mr. Gowarty's experience also includes surveying, pre-mining and pre-blast surveys, field supervision of drilling crews, Phase I Environmental Site



Assessments and radiation safety officer and corporate safety officer. In addition, Mr. Gowarty is the Construction Materials Testing

Supervisor, providing concrete, compaction, and aggregate testing and has over twenty (20) years of experience with Nuclear Gauge Operation.

Mr. Gowarty has been CTL's Corporate Safety Officer since the Fall of 2008. Mr. Gowarty is CTL's USNRC Safety Officer.

#### **Relevant Project Experience**

- Water Treatment Plant Correctional Action Design-Geotechnical & Construction Services, Marion County, W.V.
- Fairmont Airport-Various Services. Fairmont, W.V.
- Hazelton Federal Correctional Institute-Various Services. Hazelton, W.V.
- U.S. Department of Energy Facility-Geotechnical, Construction, Surveying Services. Morgantown, W.V.
- I-81 Martinsburg to Marlow Interchange-Design Build. Martinsburg, W.V.
- Mileground Roundabout-Construction Services. Morgantown, W.V.
- Harrison Power Station CCB Landfill Phase V Step III, Harrison County, West Virginia
- Leer Mine Complex, Taylor County, West Virginia
- Tunnel Ridge Coal, Ohio County, West Virginia
- Refuse Testing, Ohio County, West Virginia
- Longview Conveyor, Monongalia County, West Virginia

P	a	g	e

23



Joseph Stanley | Civil Engineer Education: A.S. Drafting and Design

**Summary of Experience:** Mr. Joe Stanley is a Staff Engineer, Project Manager, and CAD Designer in the Morgantown, West Virginia office of CTL Engineering, Inc. His responsibilities include assisting in the planning and design of civil site design projects involving land planning and site development aspects. His projects vary from commercial and residential properties, mine and energy sites, and also includes state, county, and local roads.

## Relevant Project Experience

- Fairmont Subsidence Abandoned Mine Land Reclamation, Marion County, West Virginia
- Morgantown Anderson Highwalls Abandoned Mine Land Reclamation Design, Monongalia County, West Virginia
- Shinns Run Portals Abandoned Mine Land Reclamation & Portal Closure, Harrison County, West Virginia
- Hopewell Church Refuse Abandoned Mine Drainage, Preston County, West Virginia
- Peninsula Highwalls Abandoned Mine Land Reclamation, Monongalia County, West Virginia
- Cheat Neck Landslide, Monongalia County, West Virginia

## Reuben Haught, P.E. | Civil Engineer

**Education:** B.S. Civil Engineering Technology

**Summary:** Mr. Haught will provide engineering support to stormwater modeling and design for the project. Mr. Haught is a Staff Engineer and CAD Designer whose responsibilities include site design, site grading, stormwater design in and out of MS4 communities, permitting, retaining pond design, and impoundment stability inspections. He is proficient in AutoCAD Civil 3D, Hydraflow Hydrographs, Microsoft Word, and Microsoft Excel.



## **Relevant Project Experience**

WVU Track and Aquatic Center in Morgantown, WV: Site Layout, Site Grading, Stormwater Design, Erosion and Sediment Permitting, Retaining Pond Design.

WVU Medicine Clinic in Fairmont, WV: Site Grading, Stormwater Design, Erosion and Sediment Permitting, Retaining Pond Design

Mon General Outpatient Facility in Fairmont, WV: Site Grading, Stormwater Design, Erosion and Sediment Permitting, Retaining Pond Design

#### Terrence Allison PS | Survey Lead

**Education:** A.A.S. Surveying & Construction Technology, A.A.S. Computer Technology **Registration**: Licensed Surveyor in West Virginia and Ohio.

**Summary:** Mr. Allison has over 35 years of all types of surveying in Ohio, around the country and around the world. He is responsible for the supervision, coordination, reporting and consultation of land surveying and construction surveying related services. These responsibilities include reviewing of the scope of work, project plans and specifications prior to the start of work, assigning appropriate



field crews and cad personnel to projects, reviewing all field and office work for the project and delivering the final plats, deeds and other surveying products requested. Mr. Allison has been the project manager on a variety of surveying projects that include, but are not limited to boundary and topographic surveys, municipal infrastructure and park surveys, oil and gas well plats and design surveys, FEMA LIDAR check surveys, cell towers, subdivisions, site developments, roads, bridges, sewers and other utilities, flood control studies, and construction layout for major buildings, roads, and bridges.

#### J.B. Chambers | Surveyor

**Education:** Garrett County Community College

**Summary:** Mr. Chambers presently serves as a Surveying Supervisor and Party Chief for the Morgantown office. He is responsible for working directly with the Department Manager to coordinate projects and schedule personnel necessary to perform the required scope of services. Typical projects successfully completed by Mr. Chambers include a variety of surveying services such as; ALTA and ARSM surveys, utility locates, oil and gas line surveying, topographic, boundary, construction, site layout, mining, route, flood plan, as well as wetland delineation and control





# Christopher J. Wagner Environmental Manager



Mr. Wagner has over 25 years of consulting experience in the preparation of all manner of NEPA documentation CEEs, EAs, and EIS level documents and participated in public outreach and involvement programs throughout his career. He also has prepared many Chapter 105 Stream Encroachment Permits, Section 404 Permit Applications, Joint Permit Applications, and General Permits for public sector transportation projects in PA and private sector land development projects involving impacts to aquatic resources. Project management duties include client and agency interface, sub-consultant task delegation and competion, project schedule and budget, and the coordination of field data collection activities, state and federal permitting, and compensatory mitigation design for a variety of public and private sector clients. Mr. Wagner possesses extensive experience in wetland delineations and functional assessments, streams determinations and assessments, macroinvertebrate sampling techniques, wetland/stream mitigation plan development and erosion and sediment pollution control plan development.

Mr. Wagner directly supervises a diverse staff of 3 environmental scientists/biologists located in two offices and oversees the execution of ongoing environmental sampling and assessment programs performed out of the field office located in Waynesburg, PA. Personnel management duties include staff allocation and utilization, performance reviews, administrative issue resolution, training and professional development. Mr. Wagner has also gained professional environmental experience in the public sector as a soil and water technician and resource protection program manager in Ohio and Pennsylvania. Mr. Wagner also developed and co-managed several environmental resources protection grant programs with Mill Creek Metroparks and Youngstown State University, coordinated and conducted technical training workshops and outreach programs while also supervising a two-person technical staff comprised of an environmental science intern and watershed coordinator.

#### EXPERIENCE AND QUALIFICATIONS

Streams & Wetlands: Mr. Wagner has designed a wide array of aquatic mitigation and habitat improvement projects for public and private sector clients to offset environmental impacts from transpotation, mining, commercial, and residential developments. Mr. Wagner is also very experienced in heavy highway, airport development, civil earthmoving, and construction oversight.

E & S Control Design: Mr., Wagner is knowledgable and experienced in water/biological sampling, erosion and sediment control plan design, and permitting/agency coordination for a variety of projects from one to hundreds of acres, addressing problem sites, and tackling difficult projects.

**Municipality:** Mr. Wagner has experience with waterways conservation plans, trail enhancement projects, stream restoration, recreational enhancements, and design for various municipalities and parks in Pennsylvania and Ohio.



#### **EDUCATION**

B.S., Geology, Clarion University of Pennsylvania, 1991

#### TRAINING

\* Rosgen - Applied Fluvial Geomorphology (Level 1), 2006

#### ORGANIZATIONS

- \* PA Coal Alliance (PCA) Technical Committee Member since 2011
- Society of Mining Engineering (SME) -Member 2014-2016
- Pennsylvania Association of Environmental Professionals (PAEP) -Member 2004-2009

## INDUSTRY TENURE

Since 1994

www.wallacepancher.com

cwagner@wallacepancher.com

724-981-0155 ext. 167



# Daniel P. Wallace, P.E. Principal Managing Engineer





Mr. Wallace is co-owner and managing engineer of WallacePancher Group and has extensive experience in a diverse range of projects, including residential/commercial development, stream and wetland mitigation/restoration design and construction, environmental stewardship initiatives, NPDES/SWPPP, stormwater designs, and permitting for private and public clients, non-profit agencies, and the energy industry.

Mr. Wallace has worked throughout the United States on notable projects including: Mon-Fayette Expressway and Southern Beltway in the Pittsburgh Region, PennDOT's SR 322 highway over Bald Eagle Mountain into State College, PA; Grand Parkway (3rd outer loop around Houston, TX.), Pittsburgh International Airport roadway system; U.S. Olympic Committee in Salt Lake, 2002 Olympics; U.S. Army 101st Airborne Division at Fort Campbell, Kentucky; and U.S. Naval Security Group Activity at Sabana Seca, Puerto Rico.

Mr. Wallace's experience in stream design is extensive and includes restoration/ enhancement projects, survey and data collection, design, permitting, construction and construction management throughout Ohio, Pennsylvania, and West Virginia. The following presents a small sample of projects

#### **SELECT STREAM RESTORATION EXPERIENCE:**

Log Pond Run Diversion Channel. Newark, OH. The restoration of the Log Pond Run Diversion Channel was undertaken to address deterioration of streambed and banks at its confluence with Raccoon Creek within the city limits. The project consisted of restoring approximately 1,300 LF of Log Pond Run Diversion Channel and approximately 400 LF of Raccoon Creek. The project included the removal of a grouted section of streambed, streambank stabilization and revegetation, establishing a natural thalweg (the low flow channel), installation of in-stream habitat structures (e.g., rock cross vanes), and the reduction of excess sediment load that is transported downstream to Dillon Lake.

McClure Run Stream Restoration. Lawrence County, PA. Mr. Wallace was Project Manager and lead designer for the restoration and enhancement of 1,685 linear feet of McClure Run that flows through Westminster College in New Wilmington, PA. The project was designed using Natural Channel Design techniques to promote a stable stream corridor, eliminate flooding and improve aquatic health.

Indian Run Stream Restoration Project, Phases 1 - 4. City of Hermitage, PA. WallacePancher Group worked closely with the City of Hermitage and the Hermitage School District to conduct this series of stream restoration design projects. The Hermitage School District executed Phase 1 within their property boundary and the City of Hermitage executed Phases 2, 3, and 4. The entire restoration project included approximately 6,000 LF of stream channel improvements, bank stabilization, in-stream structures, and vegetative riparian plantings. WallacePancher Group designed and permitting all four (4) phases and performed the construction on Phases 1 and 2 and construction monitoring on Phases 3 and 4.

#### **EDUCATION**

- \* M.S.E., Civil Engineering, Youngstown State University, 1994
- B.S.E., Civil Engineering, Youngstown State University, 1989

#### REGISTRATION

Professional Engineer –
Ohio
Pennsylvania
West Virginia

#### TRAINING

- \* Rosgen River Restoration and Natural Channel Design (Level IV), 2002
- Rosgen River Assessment and Monitoring (Level III), 2002
- Rosgen River Morphology and Application (Level II), 2002
- Rosgen Applied Fluvial Geomorphology (Level I), 2002

#### INDUSTRY TENURE

Since 1989

www.wallacepancher.com

dwallace@wallacepancher.com

724-981-0155 ext. 101



# AML / Mine Related-Past Performance Matrix

Name	Location	Landslide	Subsidence	Highwalls	Refuse Piles	АМБ	Mine Openings	Stream Design / Restorations	Construction Docs / Bidding
Anderson Highwall	Monongalia County, WV			Х			Χ		X
Tars Hill Landslide	Jefferson County Ohio	X							Х
Oakhill Landslide	Allegheny County Maryland	X							X
Riddles Run Landslide	Jefferson County, Ohio	X							Х
Aarons Run Road Failure & Landslide	Garrett County, Maryland	Х							Х
Peninsula Highwall	Monongalia County, WV			Х			Χ		Х
St. Clair Portals	Monongalia County, WV			Χ	Χ	Χ	Х	Χ	Х
Aaron's Run	Garrett County, MD					Х		Χ	Х
George's Creek	Garrett County, MD							Χ	Х
Shinn's Run Portals	Harrison County, WV					Х	Х		Х
Williams Refuse Pile	Harrison County, WV				Χ	Х			Х
Maryland Deep Mine Closures	Allegheny & Garrett County, MD						Х		Х
Hopewell Church & AMD, WVDEP	Preston County, WV			Χ	Х	Х	Χ		Х
Fairmont Subsidence	Fairmont, WV		Х						Х
Blackwater River AMD	Tucker County, WV					Х			Х
Taylor Creek Impoundment	Clay County, WV				Х			Χ	Х
Thomas Subsidence	Thomas, WV		Χ						Х
Red Hollow Refuse Pile	Mc Comas, WV				Х				Х
Alderson Branch Refuse Pile	Raleigh County, WV				Χ				Х
General Clay	Medina County, Ohio			Х					Χ
Zerger Quarry	Noble County, Ohio			Χ					Х



## Past Project Experience

Project: Anderson Highwall Client: WVDEP AML

Contact: AML Division (Bridgeport Office)

**Phone**: (304) 926-0499

Location: Monongalia County, West Virginia

**Project Description:** The site consisted of dangerous highwalls, seven or more open or partially open portals and a dangerous scrap yard with potentially dangerous materials. CTL provided surveying, geotechnical

investigation, civil design and construction bidding documents.

Project: Tars Hill Landslide

**Client:** ODNR – Division of Mineral Resource Management

**Contact:** AML Division **Phone**: (614) 265-7079

Location: Jefferson County, Ohio

**Project Description:** CTL Engineering, Inc. provided engineering design services and construction documents necessary to repair and stabilize a landslide that has damaged a road and made it impassable. In addition, the hillside above the damaged road has become unstable and has several large slip areas. Abandoned deep mines, on both sides of the hollow, produce a significant number of ground water sources, which has added to the instability of the area.

Site design will begin on the collection and diversion of ground water, slope stability and road replacement once the final site investigation has been completed.



Client: Maryland Department of Environment – Bureau of Mining

**Contact:** MBOM **Phone**: (301) 689-8020

Location: Allegheny County, Maryland

**Project Description:** CTL Engineering, Inc. provided engineering design services and construction documents necessary to reclaim and stabilize a landslide encroaching on Georges Creek and reducing the flow area of the stream. The site had been backfilled with mine spoil and mine drainage was saturating the slope and creating the instability. Subsurface investigations were performed to determine soil characteristics, strata depths and water levels, using piezometers. Slope

strata depths and water levels, using piezometers. Slope stability analyses were performed to determine the corrective actions required to stabilize the area. Surface and subsurface drainage structures, a toe key, and stream bank protection were designed to correct the instability problems and provide long term protection to the area.









Project: Riddles Run Landslide

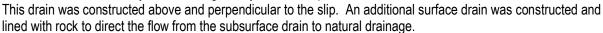
Client: ODNR - Division of Mineral Resource Management

Contact: AML Division Phone: (614) 265-7079

Location: Jefferson County, Ohio

**Project Description:** CTL Engineering, Inc. provided engineering design services and construction documents necessary to repair and stabilize a landslide that has damaged a road. Mine drainage of abandoned deep mine entries have saturated the soil causing it to slide down the slope toward the road. In addition, trees whose roots have been loosened by the movement of soils are in danger of sliding onto the roadway.

This 0.15-acre site was cleared and grubbed to install a subsurface drain that will carry mine drainage away from the slip area.





Client: Maryland Department of Environment – Bureau of Mining

**Contact:** MBOM **Phone**: (301) 689-8020

Location: Garrett County, Maryland

**Project Description:** CTL Engineering of West Virginia Inc. provided site investigation, geotechnical drilling and engineering services and remediation design for this road failure which was caused by subsidence from abandoned deep mines. The mines were within 50 feet of the road surface and had active water discharge on the outslope of the roadway. The design required the excavation of all material to the deep mine, create and engineered embankment to the road level and move the roadway further into the uphill side of the existing roadway.

This design was selected as the most cost effective way to remediate the failure and utilize nearby material for the fill.



Project: Peninsula Highwall Client: WVDEP AML

**Contact:** AML Division (Bridgeport Office)

**Phone**: (304) 926-0499

Location: Monongalia County, West Virginia

**Project Description:** This site contained 1,800 LF of vertical to sloughed highwalls 15 to 25 feet high, 7 partially of totally collapsed mine portals, 1 open mine portal, subsidence depressions behind the portals and water present at or flowing from the portals. CTL Engineering of West Virginia, Inc. was retained to provide the design for the access road into the site,



wet seal 2 portals, regrade face of 2 portals, riprap channel and additional channel to carry water off site, backfill of highwalls and subsidence areas, restoration of golf path asphalt, and conditioning and revegetation of all disturbed areas.



**Project:** St. Clair Portals **Client:** WVDEP AML

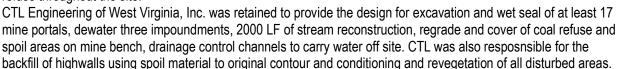
**Contact:** AML Division (Bridgeport Office)

**Phone**: (304) 926-0499

Location: Monongalia County, West Virginia

**Project Description:** The site consisted of coal refuse, acid mine drainage with impounded water, collapsed mine portals and highwalls. 17 portals were found along the highwall bench. Three impoundments of approximately 70,000 sq.ft. had water flowing at 300 gpm with a pH value of 3.1 and iron >10 mgl. A 35' to 45' high refuse pile was in the middle of the site as well as scattered

refuse throughout the site.



Project: Aaron's Run AMD Project

**Client:** Maryland Department of Environment – AML Division

Contact: Mike Garner Phone: (301) 689-1440

Location: Garrett County, Maryland

**Project Description:** CTL Engineering of West Virginia, Inc. was retained to provide the design for multiple AMD treatment systems, 2 SAP cells, slurry doser, settling ponds, and natural wetlands. CTL also provided full site grading plans & drainage controls, access road & highway rated bridge, all state & federal permitting, and construction

specifications and drawings.



**Project:** Upper Georges Creek Stream Sealing Project **Client:** Maryland Department of Environment – AML Division

Contact: Tim Miller Phone: (301) 689-1440

**Location:** Garrett County, Maryland

Project Description: CTL Engineering of West Virginia Inc. was retained to perform geologic and hydrologic assessments of the Upper Georges Creek Watershed to determine the extent and amount of stream flow lost to underground mines.CTL was responsible for conducting cooperative meetings with several stakeholders, reviewing existing reports and data on file at the AMLD office and based on available data along with possibly field



measurements or drilling, develop plans to monitor streams to locate stream water loss zones. CTL then performed stream flow measurements within the study area to locate the areas of most significant water loss. Also, assessments to each tributary was completed as a part of the study. Upon completion of the study, CTL provided remediation options for sealing the streams.

.



**Project:** Shinns Run **Client:** WVDEP AML

**Contact:** AML Division (Bridgeport Office)

**Phone**: (304) 926-0499

Location: Harrision County, West Virginia

**Project Description:** CTL Engineering provided surveying, reclamation design and subsurface investigations for this Abandoned Mine Lands and Reclamation project. The surveying was completed in order to establish the areas that will be reclaimed and to locate utilities that were not apparent on the mapping provided for the job. CTL provided drilling services near



the mine entries to determine the mine pool as well as near a bridge on site to determine the foundation depth and bearing capacity. CTL also developed sedimentation and erosion control plans for all disturbed sites.

Project: Williams Refuse Pile

Client: Targe Energy Contact: Van Plocus Phone: (412) 784-0750

Location: Harrision County, West Virginia

**Project Description:** CTL Engineering of West Virginia, Inc. was selected to perform engineering related services including environmental services, site design, and permitting for Targe Energy Reclamation, LLC during this *turnkey project*. This project was treated very similar to a complete surface mine application. The scope of services provided by CTL

included a refuse removal plan, field reconnaissance, ash backfill design, permits preparation, and environmental sampling.

**Project:** Maryland Deep Mine Closures

**Client:** Maryland Department of Environment – AML Division

Contact: Tim Miller Phone: (301) 689-1440

Location: Allegheny and Garrett County, Maryland

**Project Description:** CTL Engineering of West Virginia, Inc. was retained to provide the develop detailed engineering design plans and construction plans including; cost estimates, bid documents, project drawings, maps, plans & specifications for the reclamation construction of multiple mine mouth closures. Design and Plans included dry and wet mine seals, bat gates, regrading, drainage structures and site reclamation.





**Project:** Fairmont Subsidence

Client: WVDEP AML

**Contact:** AML Division (Bridgeport Office)

Phone: (304) 926-0499

Location: Harrision County, West Virginia

**Project Description:** CTL Engineering provided surveying, reclamation design and subsurface investigations for this Abandoned Mine Lands and Reclamation project. The surveying was completed in order to establish the areas that will be reclaimed and to locate utilities that were not apparent on the mapping provided for the job. CTL provided drilling services near the mine entries to determine the mine pool as well as near a



bridge on site to determine the foundation depth and bearing capacity. CTL also developed sedimentation and erosion control plans for all disturbed sites.

Project: Blackwater River Client: WVDEP AML

**Contact:** AML Division (Bridgeport Office)

**Phone**: (304) 926-0499

Location: Tucker County, West Virginia

**Project Description:** CTL Engineering of West Virginia, Inc. provided Engineering Design Services and construction documents to rehabilitate an existing concrete dam and install a rotating drum and limestone slurry treatment facility on the Blackwater River. This project was a cooperative project with West Virginia Department of Environmental Protection and West Virginia Division of Natural Resources. This project has been recognized by "**Trout Unlimited**" and



was mentioned in the February 1993 issue of "Outdoor Life". The Blackwater River/Beaver Creek Treatment Project has successfully transformed a formally dead section of the Blackwater River into a high quality trout fishery and was recognized by the *US Dept of Interior, Office of Surface Mining, as the 1999 Appalachian Region Award Winner.* 

**Project:** Taylor Creek Impoundment

Client: WVDEP AML

**Contact:** AML Division (Bridgeport Office)

**Phone**: (304) 926-0499

Location: Clay County, West Virginia

**Project Description:** CTL Engineering of West Virginia, Inc. provided Engineering Design Services and construction documents necessary for the reclamation and extinguishment of a 120-acre burning refuse pile. This project also included the subsurface investigation of burning material to depths of approximately 110 feet, and the design and reconstruction of approximately 3,400 feet of Taylor Creek. Several areas of slope instability required stabilization. Additionally, an existing 24-acre coal related impoundment had to be evaluated, dewatered and the area stabilized.









# Cumberland Mine - LaBelle Dock Site



WallacePancher Group provided environmental, mitigation design, monitoring and permitting services for the proposed LaBelle Dock Site which included the reuse of an existing barge transfer facility, the construction of a new Rail Siding, and all necessary permitting activities. The project is located in Luzerne Township, Fayette County, Pennsylvania on the banks of the Monongahela River.

The project provided a critical stockpile, processing and transportation hub for refined coal coming from the Cumberland Underground Mine operations. The project encompassed a narrow rail siding corridor adjacent to the existing Norfolk Southern railroad along with a small pad area located within several existing mooring blocks on the Monongahela River. To offset stream and wetland impacts from the project, WPG prepared stream and wetland mitigation plans and conducted construction oversight and compliance monitoring for approximately 550 linear feet of stream restoration/stabilization and 2+ acres of PEM/PSS/PFO wetland creation at an adjacent site.

#### SERVICES PROVIDED:


- Section 401/404 Permit
- Stream & Wetland
   Mitigation Design
- Stream & Wetland
   Mitigation Monitoring

MINING





# Laurel Run Stream Restoration



Laurel Run was undermined by a Longwall Coal Mine and as a result of fractured bedrock, had lost the ability to maintain consistent streamflow. Attempts to restore flow prior to this restoration included removal of fractured bedrock followed by both shallow and deep injection grouting of the voids. WPG was brought in to restore the stream after these attempts failed.

WPG utilized a high-density geomembrane liner, coupled with inverted rock cross-vanes to encourage sediment deposition over the liner and to restore normal flow and sediment transport through the reach.

Riparian zones were planted with native trees and shrubs. Within weeks of flow restoration, fish and macroinvertebrates were observed in the channel. Long-term monitoring of the reach has shown successful recolonization of the area by benthic and riparian species.

#### SERVICES PROVIDED:

- Natural Channel Design
- Permitting
- Construction Management
- Long-term Monitoring
- Landowner Coordination
- Gas Line Utility
- Coordination

STREAMS

**DESIGNATED CONTACT:** Vendor appoints the individual identified in this Section as the Contract Administrator and the initial point of contact for matters relating to this Contract. (Name, Title) Tim Darrah (Printed Name and Title) 1091 Chaplin Road (Address) 304-292-1135 (Phone Number) / (Fax Number) tdarrah@ctleng.com (E-mail address) **CERTIFICATION AND SIGNATURE:** By signing below, or submitting documentation through wvOASIS, I certify that I have reviewed this Solicitation in its entirety; that I understand the requirements, terms and conditions, and other information contained herein; that this bid, offer or proposal constitutes an offer to the State that cannot be unilaterally withdrawn; that the product or service proposed meets the mandatory requirements contained in the Solicitation for that product or service, unless otherwise stated herein; that the Vendor accepts the terms and conditions contained in the Solicitation, unless otherwise stated herein; that I am submitting this bid, offer or proposal for review and consideration; that I am authorized by the vendor to execute and submit this bid, offer, or proposal, or any documents related thereto on vendor's behalf; that I am authorized to bind the vendor in a contractual relationship; and that to the best of my knowledge, the vendor has properly registered with any State agency that may require registration. CTL Engineering of West Virginia, Inc. (Company)

(Authorized Signature) (Representative Name, Title)

Joe Stanley, Business Development Manager
(Printed Name and Title of Authorized Representative)

9-3-2020
(Date)

304-292-1135, 304-296-9203
(Phone Number) (Fax Number)

## ADDENDUM ACKNOWLEDGEMENT FORM

## SOLICITATION NO.: CEOI 0313 DEP200000001

Instructions: Please acknowledge receipt of all addenda issued with this solicitation by completing this addendum acknowledgment form. Check the box next to each addendum received and sign below. Failure to acknowledge addenda may result in bid disqualification. Acknowledgment: I hereby acknowledge receipt of the following addenda and have made the necessary revisions to my proposal, plans and/or specification, etc.

Addendum Numbers Received: (Check the box next to each addendum rece	ived)
✓ Addendum No. 1  ☐ Addendum No. 2  ☐ Addendum No. 3  ☐ Addendum No. 4  ☐ Addendum No. 5	☐ Addendum No. 6 ☐ Addendum No. 7 ☐ Addendum No. 8 ☐ Addendum No. 9 ☐ Addendum No. 10
I further understand that any verbal represent discussion held between Vendor's represent	ipt of addenda may be cause for rejection of this bid. Intation made or assumed to be made during any oral tatives and any state personnel is not binding. Only to the specifications by an official addendum is
CTL Engineering of West	: Virginia, Inc.
Company	
Authorized Signature	
09-02-2020	
Date	

NOTE: This addendum acknowledgement should be submitted with the bid to expedite document processing.

## STATE OF WEST VIRGINIA Purchasing Division

# **PURCHASING AFFIDAVIT**

**CONSTRUCTION CONTRACTS:** Under W. Va. Code § 5-22-1(i), the contracting public entity shall not award a construction contract to any bidder that is known to be in default on any monetary obligation owed to the state or a political subdivision of the state, including, but not limited to, obligations related to payroll taxes, property taxes, sales and use taxes, fire service fees, or other fines or fees

**ALL CONTRACTS:** Under W. Va. Code §5A-3-10a, no contract or renewal of any contract may be awarded by the state or any of its political subdivisions to any vendor or prospective vendor when the vendor or prospective vendor or a related party to the vendor or prospective vendor is a debtor and: (1) the debt owed is an amount greater than one thousand dollars in the aggregate; or (2) the debtor is in employer default.

**EXCEPTION:** The prohibition listed above does not apply where a vendor has contested any tax administered pursuant to chapter eleven of the W. Va. Code, workers' compensation premium, permit fee or environmental fee or assessment and the matter has not become final or where the vendor has entered into a payment plan or agreement and the vendor is not in default of any of the provisions of such plan or agreement.

#### **DEFINITIONS:**

"Debt" means any assessment, premium, penalty, fine, tax or other amount of money owed to the state or any of its political subdivisions because of a judgment, fine, permit violation, license assessment, defaulted workers' compensation premium, penalty or other assessment presently delinquent or due and required to be paid to the state or any of its political subdivisions including any interest or additional penalties accrued thereon.

"Employer default" means having an outstanding balance or liability to the old fund or to the uninsured employers' fund or being in policy default, as defined in W. Va. Code § 23-2c-2, failure to maintain mandatory workers' compensation coverage, or failure to fully meet its obligations as a workers' compensation self-insured employer. An employer is not in employer default if it has entered into a repayment agreement with the Insurance Commissioner and remains in compliance with the obligations under the repayment agreement.

"Related party" means a party, whether an individual, corporation, partnership, association, limited liability company or any other form or business association or other entity whatsoever related to any vendor by blood, marriage, ownership or contract through which the party has a relationship of ownership or other interest with the vendor so that the party will actually or by effect receive or control a portion of the benefit, profit or other consideration from performance of a vendor contract with the party receiving an amount that meets or exceed five percent of the total contract amount.

AFFIRMATION: By signing this form, the vendor's authorized signer affirms and acknowledges under penalty of law for false swearing (W. Va. Code §61-5-3) that: (1) for construction contracts, the vendor is not in default on any monetary obligation owed to the state or a political subdivision of the state, and (2) for all other contracts, that neither vendor nor any related party owe a debt as defined above and that neither vendor nor any related party are in employer default as defined above, unless the debt or employer default is permitted under the exception above.

## WITNESS THE FOLLOWING SIGNATURE:

Vendor's Name CTL Engineering of WV, Inc.		
Authorized Signature:	Date:	09/01/20
State of Wast Virginia		
County of Manangalia to-wit:		
Taken, subscribed, and swom to before me this 15 day of Septembe	(	, 20 <mark>20</mark> .
My Commission expires August 3 , 2023.		
	and the same of th	100

AFFIXISEAL WEREIGH MITTHE OFFICIAL SEAL NOTARY PUBLIC STATE OF WEST VIRGINIA Tricia Trevillian Miner CTL Engineering of WV, Inc. 1091 Chaplin Road Morgantown, WV 26591 My Commission Expires Aug. 3, 2023

NOTARY PUBLIC Tricio Trivillian flener

Purchasing Affidavit (Revised 01/19/2018)