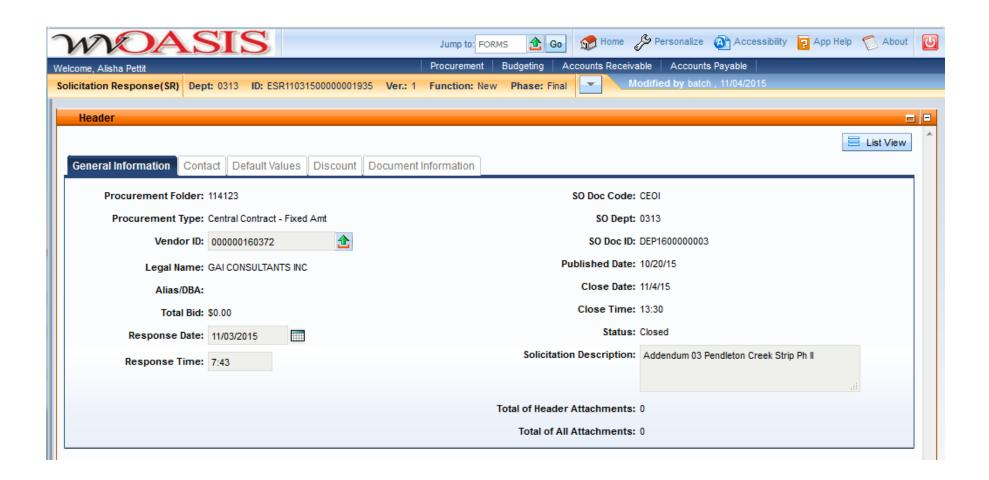


2019 Washington Street, East Charleston, WV 25305 Telephone: 304-558-2306 General Fax: 304-558-6026 Bid Fax: 304-558-3970

The following documentation is an electronically-submitted vendor response to an advertised solicitation from the *West Virginia Purchasing Bulletin* within the Vendor Self-Service portal at *wvOASIS.gov*. As part of the State of West Virginia's procurement process, and to maintain the transparency of the bid-opening process, this documentation submitted online is publicly posted by the West Virginia Purchasing Division at *WVPurchasing.gov* with any other vendor responses to this solicitation submitted to the Purchasing Division in hard copy format.





### Purchasing Division 2019 Washington Street East Post Office Box 50130 Charleston, WV 25305-0130

# **State of West Virginia Solicitation Response**

Proc Folder: 114123

Solicitation Description: Addendum 03 Pendleton Creek Strip Ph II

Proc Type: Central Contract - Fixed Amt

Date issued	Solicitation Closes	Solicitation No	Version
	2015-11-04 13:30:00	SR 0313 ESR11031500000001935	1
		SR 0313 ESR11031500000001935	1

### **VENDOR**

000000160372

GAI CONSULTANTS INC

FOR INFORMATION CONTACT THE BUYER

Beth Collins (304) 558-2157 beth.a.collins@wv.gov

Signature X FEIN # DATE

All offers subject to all terms and conditions contained in this solicitation

Page: 1 FORM ID: WV-PRC-SR-001

1 EOI Engineering Design Services		ices	\$0.00	
Comm Code	Manufacturer	Specification	Model #	
81100000				
Extended Descri	ption : *Dates of Service	are estimated for bidding purpose	s only.	

Unit Issue

Unit Price

**Ln Total Or Contract Amount** 

Qty

Line

Comm Ln Desc



## **Expression of Interest**

Engineering Services Required for the Pendleton Creek Strip Phase II Tucker County, West Virginia DEP16428

GAI Project Number: E151331.00

November 4, 2015





November 4, 2015

Project E151331.00

West Virginia Department of Environmental Protection Office of AML&R 101 Cambridge Place Bridgeport, West Virginia 26330

Expression of Interest
Engineering Services Required for the
Pendleton Creek Strip Phase II Design
DEP16428

### Gentlemen:

GAI Consultants, Inc. (GAI) welcomes the opportunity to submit our proposal in response to your Request for Expression of Interest to provide professional engineering services. These services will result in the development of mapping, engineering drawings, contract specifications, and other contract documents required for **Pendleton Creek Strip Phase II Design** project in Tucker County, West Virginia.

GAI is exceptionally well qualified to provide the State with the above referenced services offered at the most favorable terms, from both a technical and cost standpoint. The work under this contract will be performed in our Charleston and Bridgeport, West Virginia offices. **The Charleston office has provided the State with quality engineering services for the abatement of problems arising from abandoned mine lands since opening in 1985.** We have served the State on previous West Virginia Department of Environmental Protection – Abandoned Mine Land (WVDEP-AML) open-end contracts and other contracts from 1986 to the present. As a result of this long-term experience, GAI can provide the required expertise, continuity and conformance to program guidelines established by the WVDEP-AML.

GAI welcomes you to visit our facilities located at 300 Summers Street, Suite 1100, Charleston, West Virginia 25301 and 600 Market Place Avenue, Suite 301, Bridgeport, West Virginia 26330.

### GAI has:

- on staff in Charleston are three and in Bridgeport is one West Virginia registered civil and mining engineers who will review, stamp, and sign all work and contract documents.
- available staff of civil and mining engineers, CADD operators, surveyors, geologists, and biologists with extensive experience in reclamation engineering, hydrology, and geology; and
- extensive experience in surface and underground coal mining, environmental, ecological principles, stream restoration and mitigation, and contract administration.

Office of AML&R Project E151331.00 November 4, 2015

In summary, GAI will provide the most favorable terms as a result of:

- Exceptional qualifications/previous 27 years of in-state AML experience,
- Local, Charleston and Bridgeport presence with excellent access to the project site and AML offices,
- Efficient and experienced personnel.

We look forward to continuing our relationship with WVDEP-AML.

Sincerely,

**GAI Consultants, Inc.** 

Charles F. Straley, PE, PS Engineering Manager

Enclosure



## **Expression of Interest**

Engineering Services Required for the Pendleton Creek Strip Phase II Design Tucker County, West Virginia DEP16428

GAI Project Number: E151331.00

November 4, 2015

Issuing Office:

West Virginia Department of Environmental Protection
Office of Abandoned Mine Lands and Reclamation
101 Cambridge Place
Bridgeport, West Virginia 26330

Submitted By:

GAI Consultants, Inc. 300 Summers Street, Suite 1100 Charleston, West Virginia 25301

Author:

Charles F. Straley, F.E., P.S. Engineering Manager





### **TABLE OF CONTENTS**

**Table of Contents** 

Expression of Interest DEP16428

**Affidavit** 

Section 1

Attachment "B" AML Consultant Confidential Qualification Questionnaire (CCQQ) - GAI Consultants

Attachment "C" AML and Related Project Experience Matrix

Section 2

Brief Firm History and Experience

Introduction

Company Experience

Surveying and Mapping
Subsurface Investigation
Laboratory Services
Design Engineering and Contract Document Preparation

Qualifications of Personnel

Corporate Specialized Experience and Demonstrated Abilities

Management Plan & Location of Facilities
Management Plan
Project Budget Control
Schedule Control
Location of Facilities

Figure 1 - Project Management Plan

### Section 3

List of Abandoned Mine Lands Projects Completed by GAI Consultants, Inc. for the State of West Virginia





Purchasing Divison 2019 Washington Street East Post Office Box 50130 Charleston, WV 25305-0130

# State of West Virginia Centralized Expression of Interest

02 — Architect/Engr

Proc Folder: 114123

Doc Description: Pendleton Creek Strip Ph II DEP16428

Proc Type: Central Contract - Fixed Amt

 
 Date Issued
 Solicitation Closes
 Solicitation No
 Version

 2015-08-11
 2015-09-24 13:30:00
 CEOI
 0313 DEP1600000003
 1

**BID RECEIVING LOCATION** 

**BID CLERK** 

DEPARTMENT OF ADMINISTRATION

PURCHASING DIVISION

2019 WASHINGTON ST E

CHARLESTON

WV

25305

US

### **VENDOR**

Vendor Name, Address and Telephone Number:

GAI Consultants, Inc. 300 Summers Street Suite 1100 Charleston, WV 25301 (304) 926-8100

FOR INFORMATION CONTACT THE BUYER

Beth Collins (304) 558-2157 beth.a.collins@wv.gov

Signature X

FEIN# 25-126-0999

DATE November 4, 2015

All offers subject to all terms and conditions contained in this solicitation

Page: 1

FORM ID: WV-PRC-CEOI-001

INVOICE TO	17. 多类是一类是 对自由或证	SHIP TO	
ENVIRONMENTAL PROTECTI OFFICE OF AML&R	ON	ENVIRONMENTAL PROTECTION OFFICE OF AML&R	
601 57TH ST SE		601 57TH ST SE	The state of the s
CHARLESTON	WV25304	CHARLESTON	WV 25304
US		US	

Line	Comm Ln Desc	Qty	Unit Issue
1	EOI Engineering Design Services		
1			

Comm Code	Manufacturer	Specification	Model #	
81100000				

### **Extended Description:**

<sup>\*</sup>Dates of Service are estimated for bidding purposes only.

	Document Phase	Document Description	Page 3
DEP1600000003	Final	Pendleton Creek Strip Ph II D EP16428	of 3

### ADDITIONAL TERMS AND CONDITIONS

See attached document(s) for additional Terms and Conditions



Purchasing Divison 2019 Washington Street East Post Office Box 50130 Charleston, WV 25305-0130

# State of West Virginia Centralized Expression of Interest 02 — Architect/Engr

Proc Folder: 114123

Doc Description: Addendum 01 Pendleton Creek Strip Ph II

Proc Type: Central Contract - Fixed Amt

 
 Date Issued
 Solicitation Closes
 Solicitation No
 Version

 2015-09-14
 2015-10-08 13:30:00
 CEOI
 0313 DEP1600000003
 2

### **BID RECEIVING LOCATION**

**BID CLERK** 

DEPARTMENT OF ADMINISTRATION

**PURCHASING DIVISION** 

2019 WASHINGTON ST E

CHARLESTON

W۷

25305

US

### VENDOR

Vendor Name, Address and Telephone Number:

GAI Consultants, Inc. 300 Summers Street Suite 1100 Charleston, WV 25301 (304) 926-8100

FOR INFORMATION CONTACT THE BUYER

Beth Collins (304) 558-2157 beth.a.collins@wv.gov

Signature X

FEIN# 25-1260999

DATE November 4, 2015

All offers subject to all terms and conditions contained in this solicitation

Page: 1

FORM ID: WV-PRC-CEOI-001

### ADDITIONAL INFORMATION:

Addendum No. 01

This addendum is issued to modify the solicitation per the attached documentation and the following:

To correct a legal advertisement error.
 To change the question submittal deadline to September 25, 2015 at 5:00 PM, EST
 To modify the bid opening date to October 8, 2015 at 1:30 PM, EST

### No other changes.

The West Virginia Purchasing Division, for the Agency, the West Virginia Department of Environmental Protection, is soliciting Expressions of Interest for professional mapping and design services for the Pendleton Creek Strip Phase II project Tucker County, West Virginia, per the attached bid requirements and specifications.

INVOICE TO	to pull all and the property of the property o	SHIP TO	
ENVIRONMENTAL PROTE	ECTION	ENVIRONMENTAL PROTI	ECTION
601 57TH ST SE		601 57TH ST SE	
CHARLESTON	WV25304	CHARLESTON	WV 25304
us		US	

Line	Comm Ln Desc	Qty	Unit Issue	
1	EOI Engineering Design Service	S		

Comm Code	Manufacturer	Specification	Model #	
81100000				

### **Extended Description:**

### SCHEDULE OF EVENTS


Line	<u>Event</u>	Event Date
1	Tech Question Deadline at 5:00 PM, EST	2015-09-02
2	Revised Tech Question Deadline at 5:00 PM	M,2 <b>E055</b> -09-25

<sup>\*</sup>Dates of Service are estimated for bidding purposes only.

T T	Document Phase	Document Description	Page 3
DEP1600000003	Final	Addendum 01 Pendleton Creek St rip Ph II	of 3

### ADDITIONAL TERMS AND CONDITIONS

See attached document(s) for additional Terms and Conditions



# State of West Virginia Centralized Expression of Interest 02 — Architect/Engr

Proc Folder: 114123

Doc Description: Addendum 02 Pendleton Creek Strip Ph II

Proc Type: Central Contract - Fixed Amt

 
 Date Issued
 Solicitation Closes
 Solicitation No
 Version

 2015-10-06
 2015-11-04 13:30:00
 CEOI
 0313 DEP1600000003
 3

**BID RECEIVING LOCATION** 

**BID CLERK** 

**DEPARTMENT OF ADMINISTRATION** 

**PURCHASING DIVISION** 

2019 WASHINGTON ST E

**CHARLESTON** 

WV

25305

US

### **VENDOR**

Vendor Name, Address and Telephone Number:

GAI Consultants, Inc. 300 Summers Street Suite 1100 Charleston, WV 25301 (304) 926-8100

FOR INFORMATION CONTACT THE BUYER

Beth Collins (304) 558-2157 beth.a.collins@wv.gov

Signature X

FEIN# 25-1260999

DATE November 4, 2015

All offers subject to all terms and conditions contained in this solicitation

Page: 1

FORM ID: WV-PRC-CEOI-001

### ADDITIONAL INFORMATION:

Addendum No. 02

This addendum is issued to modify the solicitation per the attached documentation and the following: 1. To modify the bid opening date to November 4, 2015 at 1:30PM, EST.

No other changes.

Addendum No. 01

This addendum is issued to modify the solicitation per the attached documentation and the following:

1. To correct a legal advertisement error.

To change the question submittal deadline to September 25, 2015 at 5:00 PM, EST
 To modify the bid opening date to October 8, 2015 at 1:30 PM, EST

No other changes.

The West Virginia Purchasing Division, for the Agency, the West Virginia Department of Environmental Protection, is soliciting Expressions of Interest for professional mapping and design services for the Pendleton Creek Strip Phase II project Tucker County, West Virginia, per the attached bid requirements and specifications.

INVOICE TO		SHIP TO	
ENVIRONMENTAL PROTE	ECTION	ENVIRONMENTAL PROTE	ECTION
601 57TH ST SE		601 57TH ST SE	
CHARLESTON	WV25304	CHARLESTON	WV 25304
US		US	

Line	Comm Ln Desc	Qty	Unit Issue	
1	EOI Engineering Design Servi	ices		

Comm Code	Manufacturer	Specification	Model #	
81100000				

#### **Extended Description:**

### SCHEDULE OF EVENTS

<u>Line</u>	Event	Event Date
1	Tech Question Deadline at 5:00 PM, EST	2015-09-02
2	Revised Tech Question Deadline at 5:00 PM	, <b>2£0\$</b> \$-09-25

<sup>\*</sup>Dates of Service are estimated for bidding purposes only.

	Document Phase	Document Description	Page 3	
DEP1600000003	Final	Addendum 02 Pendleton Creek St rip Ph II	of 3	

## ADDITIONAL TERMS AND CONDITIONS

See attached document(s) for additional Terms and Conditions



Purchasing Divison 2019 Washington Street East Post Office Box 50130 Charleston, WV 25305-0130

# State of West Virginia Centralized Expression of Interest 02 — Architect/Engr

Proc Folder: 114123

Doc Description: Addendum 03 Pendleton Creek Strip Ph II

Proc Type: Central Contract - Fixed Amt

 
 Date Issued
 Solicitation Closes
 Solicitation No
 Version

 2015-10-20
 2015-11-04 13:30:00
 CEOI
 0313 DEP1600000003
 4

### **BID RECEIVING LOCATION**

**BID CLERK** 

DEPARTMENT OF ADMINISTRATION

PURCHASING DIVISION 2019 WASHINGTON ST E

CHARLESTON

W۷

25305

US

### **VENDOR**

Vendor Name, Address and Telephone Number:

GAI Consultants, Inc. 300 Summers Street Suite 1100 Charleston, WV 25301 (304) 926-8100

FOR INFORMATION CONTACT THE BUYER

Beth Collins (304) 558-2157 beth.a.collins@wv.gov

Signature X

FEIN# 25-1260999

DATE November 4, 2015

All offers subject to all terms and conditions contained in this solicitation

Page: 1

FORM ID: WV-PRC-CEOI-001

### ADDITIONAL INFORMATION:

Addendum No. 03

This addendum is issued to modify the solicitation per the attached documentation and the following:

1. To issue answers to vendor submitted questions.

The bid opening date will not change, and will remain as November 4, 2015 at 1:30 PM, EST.

No other changes.

Addendum No. 02

This addendum is issued to modify the solicitation per the attached documentation and the following:

1. To modify the bid opening date to November 4, 2015 at 1:30PM, EST.

No other changes.

Addendum No. 01

This addendum is issued to modify the solicitation per the attached documentation and the following:

1. To correct a legal advertisement error.

To change the question submittal deadline to September 25, 2015 at 5:00 PM, EST
 To modify the bid opening date to October 8, 2015 at 1:30 PM, EST

No other changes.

The West Virginia Purchasing Division, for the Agency, the West Virginia Department of Environmental Protection, is soliciting Expressions of Interest for professional mapping and design services for the Pendleton Creek Strip Phase II project Tucker County, West Virginia, per the attached bid requirements and specifications.

INVOICE TO		SHIP TO	
ENVIRONMENTAL PROTE OFFICE OF AML&R	CTION	ENVIRONMENTAL PROTECT	TION
601 57TH ST SE		601 57TH ST SE	
CHARLESTON	WV25304	CHARLESTON	WV 25304
us		US	£

Line	Comm Ln Desc	Qty	Unit Issue	
1	EOI Engineering Design Services			

Comm Code	Manufacturer	Specification	Model #	
81100000				

#### **Extended Description:**

### SCHEDULE OF EVENTS

<u>Line</u>	<u>Event</u>	Event Date
1	Tech Question Deadline at 5:00 PM, EST	2015-09-02
2	Revised Tech Question Deadline at 5:00 PM	.2E35-09-25

<sup>\*</sup>Dates of Service are estimated for bidding purposes only.

	Document Phase	Document Description	Page 3
DEP1600000003	Final	Addendum 03 Pendleton Creek St rip Ph II	of 3

### ADDITIONAL TERMS AND CONDITIONS

See attached document(s) for additional Terms and Conditions

### CERTIFICATIONAND SIGNATURE PAGE

By signing below, or submitting documentation through wvOASIS, I certify that I have reviewed this Solicitation in its entirety; understand the requirements, terms and conditions, and other information contained herein; that I am submitting this bid, offer or proposal for review and consideration; that I am authorized by the vendor to execute and submit this bid, offer, or proposal, or any documents related thereto on vendor's behalf; that I am authorized to bind the vendor in a contractual relationship; and that to the best of my knowledge, the vendor has properly registered with any State agency that may require registration.

GAI Consultants, Inc.

(Company)

Company) Charles F. Straley, P.E., P.S., Engineering Manager

(Authorized Signature) (Representative Name, Title)

(304) 926-8100, (304) 926-8180, November 4, 2015

(Phone Number) (Fax Number) (Date)

# ADDENDUM ACKNOWLEDGEMENT FORM SOLICITATION NO.:

**Instructions:** Please acknowledge receipt of all addenda issued with this solicitation by completing this addendum acknowledgment form. Check the box next to each addendum received and sign below. Failure to acknowledge addenda may result in bid disqualification.

Acknowledgment: I hereby acknowledge receipt of the following addenda and have made the necessary revisions to my proposal, plans and/or specification, etc.

Chec	k the b	ox next to each addendun	n received	)	
	[X]	Addendum No. 1	]	]	Addendum No. 6
	[X]	Addendum No. 2	[	]	Addendum No. 7
	[X]	Addendum No. 3	Į	]	Addendum No. 8
	[ ]	Addendum No. 4	[	]	Addendum No. 9
	[ ]	Addendum No. 5	[	1	Addendum No. 10

Addendum Numbers Received:

I understand that failure to confirm the receipt of addenda may be cause for rejection of this bid. I further understand that any verbal representation made or assumed to be made during any oral discussion held between Vendor's representatives and any state personnel is not binding. Only the information issued in writing and added to the specifications by an official addendum is binding.

Company
Clouds State

Authorized Signature

November 4, 2015

Date

NOTE: This addendum acknowledgement should be submitted with the bid to expedite document processing. Revised 6/8/2012

RFQ No.	DEP16428
RFQ No.	DEI 10420

# STATE OF WEST VIRGINIA Purchasing Division

## **PURCHASING AFFIDAVIT**

**MANDATE:** Under W. Va. Code §5A-3-10a, no contract or renewal of any contract may be awarded by the state or any of its political subdivisions to any vendor or prospective vendor when the vendor or prospective vendor or a related party to the vendor or prospective vendor is a debtor and: (1) the debt owed is an amount greater than one thousand dollars in the aggregate; or (2) the debtor is in employer default.

**EXCEPTION:** The prohibition listed above does not apply where a vendor has contested any tax administered pursuant to chapter eleven of the W. Va. Code, workers' compensation premium, permit fee or environmental fee or assessment and the matter has not become final or where the vendor has entered into a payment plan or agreement and the vendor is not in default of any of the provisions of such plan or agreement.

### **DEFINITIONS:**

"Debt" means any assessment, premium, penalty, fine, tax or other amount of money owed to the state or any of its political subdivisions because of a judgment, fine, permit violation, license assessment, defaulted workers' compensation premium, penalty or other assessment presently delinquent or due and required to be paid to the state or any of its political subdivisions, including any interest or additional penalties accrued thereon.

"Employer default" means having an outstanding balance or liability to the old fund or to the uninsured employers' fund or being in policy default, as defined in W. Va. Code § 23-2c-2, failure to maintain mandatory workers' compensation coverage, or failure to fully meet its obligations as a workers' compensation self-insured employer. An employer is not in employer default if it has entered into a repayment agreement with the Insurance Commissioner and remains in compliance with the obligations under the repayment agreement.

"Related party" means a party, whether an individual, corporation, partnership, association, limited liability company or any other form or business association or other entity whatsoever, related to any vendor by blood, marriage, ownership or contract through which the party has a relationship of ownership or other interest with the vendor so that the party will actually or by effect receive or control a portion of the benefit, profit or other consideration from performance of a vendor contract with the party receiving an amount that meets or exceed five percent of the total contract amount.

AFFIRMATION: By signing this form, the vendor's authorized signer affirms and acknowledges under penalty of law for false swearing (*W. Va. Code* §61-5-3) that neither vendor nor any related party owe a debt as defined above and that neither vendor nor any related party are in employer default as defined above, unless the debt or employer default is permitted under the exception above.

WITNESS THE FOLLOWING SIGNATURE:	
Vendor's Name: GAI Consultants, Inc.	
Authorized Signature: Walls Alasky	Date: November 3, 2015
State of WEST VINGINA  County of KANAWHA to-wit:	
County of KANIAWHA to-wit:	1
Taken, subscribed, and sworn to before me this. 3 day of 1	10VEWBER , 2013.
My Commission expires APRIL 11 <sup>TH</sup>	,2023
	ARY PUBLIC Joseph V
AFFIX SEAL HERE NOT	
OFFICIAL SEAL	Purchasing Affidavit (Revised 07/01/2012)
Notary Public, State of Weat Virginia	

Route 2 Box 42 Hurricane, WV 25526 My commission expires April 11, 2023

				NVIRONMENTAL I UESTIONNAIRE			
PROJECT NAME Pendleton Creek Strip Phase II Design D	DEP16428	DATE (DAY, MONTH, YEAR) 4, November 2015			FEIN 25-126099	9	
1. FIRM NAME GAI Consultants, Inc.				3. FORMER NA	FIRM	NAME	
4. HOME OFFICE TELEPHONE 412-476-2000	5. ESTABLI 1958	SHED (YEAR)		OWNERSHIP pration		(Disa	/V REGISTERED DBE dvantaged Business prise) <i>NO</i>
7. PRIMARY AML DESIGN OFFICE: AD 300 Summers Street, Suite1100, <b>Cha</b> 600 Market Place Avenue, Suite 301,	rleston, WV Bridgeport,	25301 / (304) 926-810 <b>WV</b> 26330/ 304-808-6	00 / Ste 680	ephen Gould, QEP / 25	Charleston, 1	12 Bridg	geport, 13 Pittsburgh
8. NAMES OF PRINCIPAL OFFICERS ( Stephen Gould, QEP, Vice President / S	enior Directo	r	Gary M. Anthony	ME, TITLE, & TELEPHO . DeJidas, P.E., Preside y F. Morocco, P.E., Ser	ent, 412/476-2	2000	
9. PERSONNEL BY DISCIPLINE (Bold  140 ADMINISTRATIVE  0 ARCHITECTS  26 BIOLOGIST  63 CADD OPERATORS  2 CHEMICAL ENGINEERS  124 CIVIL ENGINEERS  41 CONSTRUCTION INSPECTORS  35 DESIGNERS  0 DRAFTSMEN  TOTAL NUMBER OF WV REGISTE  *RPEs other than Civil and Mining	6 ECOL 1 ECON 9 ELEC 93 ENVIF 8 ESTIN 15 GEOI 2 HISTO 3 HYDR	OGISTS IOMISTS TRICAL ENGINEERS RONMENTALISTS MATORS LOGISTS DRIANS OLOGISTS	11 8 1 0 17 2 13 6	LANDSCAPE ARCHIT MECHANICAL ENGINE MINING ENGINEER PHOTOGRAMMETRI PLANNERS: URBAN/SANITARY ENGINEES SOILS ENGINEERS SPECIFICATION WE	NEERS RS STS (REGIONAL RRS	15 4 261 932	STRUCTURAL ENGINEERS SURVEYORS TRAFFIC ENGINEERS OTHER  TOTAL PERSONNEL  form this type of work.
GAI can field four separate teams (P.E. for this project. GAI has completed all					ridgeport office	es. Ho	wever, only one team is expected
10. HAS THIS JOINT-VENTURE WORK	ED TOGETH	IER BEFORE?   YE	S D	NO NA			

11. OUTSIDE KEY CONSULTANTS/SU Questionnaire" for each if copy is not	JB-CONSULTANTS ANTICIPATED TO BE USED. Attac	ch "AML Consultant Confidential Qualification
NAME AND ADDRESS: None	SPECIALTY:	WORKED WITH BEFORE
MOHE		Yes
		No
NAME AND ADDRESS:	SPECIALTY:	WORKED WITH BEFORE
		Yes
		No
NAME AND ADDRESS:	SPECIALTY:	WORKED WITH BEFORE
		Yes
		No
NAME AND ADDRESS:	SPECIALTY:	WORKED WITH BEFORE
		Yes
		No
NAME AND ADDRESS:	SPECIALTY:	WORKED WITH BEFORE
		Yes
		No
NAME AND ADDRESS:	SPECIALTY:	WORKED WITH BEFORE
		Yes
		No
NAME AND ADDRESS:	SPECIALTY:	WORKED WITH BEFORE
		Yes
		No
NAME AND ADDRESS:	SPECIALTY:	WORKED WITH BEFORE
		Yes
		No
NAME AND ADDRESS:	SPECIALTY:	WORKED WITH BEFORE
		Yes
		No

12. A. Is your firm's personnel experienced in Abandoned Mine Lands Remediation/Mine Reclamation Engineering?

**YES** Description and Number of Projects: GAI has completed <u>140</u> projects for the WV-AML Program (<u>20</u> in the last five years). GAI has completed over 175 projects for all AML Programs (WV, PA, VA, MD, OSM). These projects include but are not limited to design of abandoned refuse piles, abandoned portals, demolition of facilities, design of drainage control structures, mine fires and revegetation plans.

NO

B. Is your firm experienced in Soil Analysis?

YES Description and Number of Projects: GAI has completed many (over 250) projects that required soil analysis for revegetation plans, acid/base counts, foundation, stability analysis, engineering properties, etc. Most of the 140 WV-AML projects required some type of soil analysis. GAI has completed some analysis in-house and used subconsultants at other times depending on requirements.

NO

C. Is your firm experienced in hydrology and hydraulics?

YES Description and Number of Projects: GAI has completed numerous (300+) projects which involve hydrology and hydraulics including projects that were AML/mining related. Most of the 140 WV-AML projects required hydrology and hydraulic evaluations and design for drainage control structures, mine hydraulic level, mainstream event, water transmission, sediment control, etc. GAI is also experienced and trained in natural stream restoration and wetland mitigation.

NO

D. Does your firm produce its own Aerial Photography and Develop Contour Mapping?

YES Description and Number of Projects: *GAI has produced contour mapping on most of its* **140** *AML projects. We subcontract our aerial photography, if none is available. We do not anticipate aerial photography being needed to complete this project.* 

NO

- E. Is your firm experienced in domestic waterline design? (Include any experience your firm has in evaluation of aquifer degradation as a result of mining.)
- YES Description and Number of Projects: GAI has completed over <u>100</u> projects involving domestic waterline design of which <u>44</u> were for the WV-AML program. This has included aquifer degradation evaluation and waterline design, Public Service District interaction, PSC requirements, Health Department permits, etc. to include field surveys, field inspection, and public hearings and meetings. **Aquifer degradation** and **waterline design** was the primary components of these projects.

NO

F. Is your firm experienced in Acid Mine Drainage Evaluation and Abatement Design?

YES Description and Number of Projects: GAI has completed over 129 AMD evaluations and abatement designs of which 27 were for the WV-AML program; however, AMD was a consideration on most of its 140 WV-AML projects. GAI is noted and published for some of its designs and projects to include grouting programs, SAP installations and other innovative abatement designs.

NO

NAME & TITLE (Last, First, Middle Int.)		YEARS OF EXPERIENCE		
Straley, Charles F.	YEARS OF AML DESIGN EXPERIENCE:	YEARS OF AML RELATED DESIGN EXPERIENCE:	YEARS OF DOMESTIC WATERLINE DESIGN	
Project Manager	22	28	EXPERIENCE: 22	
Brief Explanation of Responsibilities				
Mr. Straley will be responsible for day-to-day project work plans to ensure the project activ completion, providing guidance and direction construction drawings, technical specification to subsurface exploration, foundation and em	ities are completed on-budget and on-time, to project staff, as well as engineering and as, calculations and cost estimates. He will	review of the work products at intermed design work. Mr. Straley will be response	ediate points and at project insible for preparation of	
EDUCATION (Degree, Year, Specialization)				
B.S. 1986 Civil Engineering				
M.S. 1988 Geotechnical Engineering				
MEMBERSHIP IN PROFESSIONAL ORGAN	IIZATIONS	REGISTRATION (Type, Year, State)		
Society of American Military Engineers		1992 Professional Engineer, WV, OH, KY, IN 1996 Professional Land Surveyor, WV		
13. PERSONAL HISTORY STATEMENT OF data but keep to essentials)	PRINCIPALS AND ASSOCIATES RESPO	NSIBLE FOR AML PROJECT DESIG	N (Furnish complete	
NAME & TITLE (Last, First, Middle Int.)		YEARS OF EXPERIENCE		
Karlan Kanarda M	YEARS OF AML DESIGN EXPERIENCE:	YEARS OF AML RELATED DESIGN EXPERIENCE:	YEARS OF DOMESTIC WATERLINE DESIGN	
Kinder, Kenneth M. Project Engineer	12	19	EXPERIENCE: 12	
Brief Explanation of Responsibilities				
Mr. Kinder will be responsible for preparation hydraulic/hydrology aspects of the project inc				
EDUCATION (Degree, Year, Specialization)				
B.S. 2003 Civil Engineering				
MEMBERSHIP IN PROFESSIONAL ORGAN	IIZATIONS	REGISTRATION (Type, Year, State) 2007 Professional Engineer, WV		

12 DEDCONAL LICTORY STATEMENT OF	DDINCIDALS AND ASSOCIATES BEEN	NEIDI E EOD AMI DDO IECT DESICI	N (Eurnich complete
<ol> <li>PERSONAL HISTORY STATEMENT OF data but keep to essentials)</li> </ol>	PRINCIPALS AND ASSOCIATES RESPO	NSIDLE FUR AWL PRUJECT DESIG	v (Furnish complete
NAME & TITLE (Last, First, Middle Int.)		YEARS OF EXPERIENCE	
Cast, First, Middle Int.)	YEARS OF AML DESIGN EXPERIENCE:		YEARS OF DOMESTIC
Turka, Robert J.		EXPERIENCE:	WATERLINE DESIGN
Senior Staff Hydrogeologist	35	44	EXPERIENCE: 12
QA/QC			
Brief Explanation of Responsibilities			•
Mr. Turka will provide QA/QC services for the remediation.	e projects. Mr. Turka will also provide expe	rtise in areas of coal refuse reclamatior	n, mine subsidence and AMD
EDUCATION (Degree, Year, Specialization)			
B.S. 1971 Earth Planetary Science			
MAT 1971 Earth Planetary Science MAT 1972 Secondary Education (Natural Sci	ience)		
TWINT TOTE Good Tadity Education (Tratalal Gol	61100)		
MEMBERSHIP IN PROFESSIONAL ORGAN	IIZATIONS	REGISTRATION (Type, Year, State)	
American Institute of Professional Geologists	•	,	
Association of Engineering Geologist		1989 Professional Geologist, PA, KY	
International Association of Engineering Geo	logists	Certified Professional Geologist	
Pittsburgh Geological Society			
National Ground Water Association			
13. PERSONAL HISTORY STATEMENT OF data but keep to essentials)	PRINCIPALS AND ASSOCIATES RESPO	NSIBLE FOR AML PROJECT DESIGN	(Furnish complete
NAME & TITLE (Last, First, Middle Int.)		YEARS OF EXPERIENCE	
( 111,  11,  11,  11,  11,  11,  11,  1	YEARS OF AML DESIGN EXPERIENCE:		YEARS OF DOMESTIC
Tanner, Matthew T.		EXPERIENCE:	WATERLINE DESIGN
Project Engineer	4	9	EXPERIENCE: 9
Brief Explanation of Responsibilities			
Mr. Tanner will be responsible for preparation			
hydraulic/hydrology aspects of the project inc	cluding but not limited to stormwater manag	ement, erosion and sediment control, a	nd mine discharge.
EDUCATION (Dagree Veer Chesialization)			
EDUCATION (Degree, Year, Specialization)			
B.S. 2005 Engineering Mechanics			
MEMBERSHIP IN PROFESSIONAL ORGAN	IIZATIONS	REGISTRATION (Type, Year, State)	
American Water Works Association		2011 Professional Engineer, WV, TN	
American Water Works Association		2011 Professional Engineer, WV, TN	_

<ol> <li>PERSONAL HISTORY STATEMENT OF data but keep to essentials)</li> </ol>	THINGS ALL AND ALL CONTROL OF THE CO		a (i dimen complete	
NAME & TITLE (Last, First, Middle Int.)		YEARS OF EXPERIENCE		
Fisher, Shane A.	YEARS OF AML DESIGN EXPERIENCE:	EXPERIENCE:	YEARS OF DOMESTIC WATERLINE DESIGN	
Project Engineer	5	12	EXPERIENCE: 5	
Brief Explanation of Responsibilities			- 1	
Mr. Fisher will be responsible for preparation hydraulic/hydrology aspects of the project inc				
EDUCATION (Degree, Year, Specialization)				
B.S. 2005 Civil Engineering Technology				
MEMBERSHIP IN PROFESSIONAL ORGAN	IIZATIONS	REGISTRATION (Type, Year, State)		
American Society of Civil Engineers		2011 Professional Engineer, WV		
13. PERSONAL HISTORY STATEMENT OF data but keep to essentials)	PRINCIPALS AND ASSOCIATES <b>RESPO</b>	NSIBLE FOR AML PROJECT DESIG	N (Furnish complete	
NAME & TITLE (Last, First, Middle Int.)		YEARS OF EXPERIENCE		
Green, Jason T. Senior Project Specialist	YEARS OF AML DESIGN EXPERIENCE:  12	YEARS OF AML RELATED DESIGN EXPERIENCE: 17	YEARS OF DOMESTIC WATERLINE DESIGN EXPERIENCE: 17	
Brief Explanation of Responsibilities				
Mr. Green will be responsible for activities the plans and details. He will also assist the Pro	at will include development of project drawin ject Engineers and Managers in their duties	ngs, transferring survey data to project	plans, and development of project	
EDUCATION (Degree, Year, Specialization)				
A.A.S., 2002, Engineering Technology				
MEMBERSHIP IN PROFESSIONAL ORGAN	IIZATIONS	REGISTRATION (Type, Year, State)		
Society of American Military Engineers		NICET Level I & II		

40 DEDOONAL LUCTORY OF ATEMENT OF DR	INCIDAL O AND ACCOUNTED BEADO	NOIDLE FOR AMI, BROJEST BESIGN	I/E milab consider	
13. PERSONAL HISTORY STATEMENT OF PR	INCIPALS AND ASSOCIATES RESPO	NSIBLE FOR AML PROJECT DESIGN	I (Furnish complete	
data but keep to essentials)				
NAME & TITLE (Last, First, Middle Int.)		YEARS OF EXPERIENCE		
	YEARS OF AML DESIGN EXPERIENCE:	YEARS OF AML RELATED DESIGN	YEARS OF DOMESTIC	
Young, Jeremy E.		EXPERIENCE:	WATERLINE DESIGN	
Engineer	3	3	EXPERIENCE: 3	
<b>3</b>				
Brief Explanation of Responsibilities	L	1		
Enter Explanation of Prosperiolismaco				
Mr. Young will be responsible for preparation of o	construction drawings, technical specific	ations calculations and cost estimates	He will perform	
hydraulic/hydrology aspects of the project, includ				
Trydradiio/Trydrology dspects of the project, includ	ing but not infliced to stormwater manag	jernerit, erosiori aria scaiment control, a	ma mine discharge.	
EDUCATION (Degree, Year, Specialization)				
EDUCATION (Degree, Fear, Specialization)				
D.C. 2012 Civil Engineering				
B.S. 2012 Civil Engineering				
MEMBERSHIP IN PROFESSIONAL ORGANIZA	TIONS	REGISTRATION (Type, Year, State)		
WEINBEROIN INTINOT EGGIOTAL GROANIZA	110110	(Type, Tear, State)		
		2012 Engineer Intern		
		2012 Engineer intern		
13. PERSONAL HISTORY STATEMENT OF PR	INCIPALS AND ASSOCIATES RESPO	NSIBLE FOR AML PROJECT DESIGN	(Furnish complete	
data but keep to essentials)				
NAME & TITLE (Last, First, Middle Int.)		YEARS OF EXPERIENCE		
· · · · · · · · · · · · · · · · · · ·	YEARS OF AML DESIGN EXPERIENCE:	YEARS OF AML RELATED DESIGN	YEARS OF DOMESTIC	
Doyle, Mike		EXPERIENCE:	WATERLINE DESIGN	
CADD Operator/Designer	6	13	EXPERIENCE: 13	
CADE Operator/Designer				
Brief Explanation of Responsibilities			•	
, , , , , , , , , , , , , , , , , , ,				
Mr. Doyle will be responsible for activities that wi	ll include development of project drawin	as, transferring survey data to project p	plans, and development of project	
details.		ge, wanerering carrey data to project p	iane, and actionspinion of project	
a ciano.				
EDUCATION (Degree, Year, Specialization)				
LDOOATION (Degree, Tear, Specialization)				
A.S. Computer Aided Drafting and Design				
A.S. Computer Aided Draiting and Design				
MEMBERSHIP IN PROFESSIONAL ORGANIZA	TIONS	REGISTRATION (Type, Year, State)		
MEMBEROIII IIVI ROI EGGIOTALE ORGANIZA	110110	(Typo, Todi, Olate)		

13. PERSONAL HISTORY STATEMENT OF PR	INCIPALS AND ASSOCIATES RESPO	NSIBLE FOR AML PROJECT DESIGN	(Furnish complete
data but keep to essentials)	_		
NAME & TITLE (Last, First, Middle Int.)		YEARS OF EXPERIENCE	
Workman, David L.	YEARS OF AML DESIGN EXPERIENCE:	YEARS OF AML RELATED DESIGN EXPERIENCE:	YEARS OF DOMESTIC WATERLINE DESIGN
CADD Operator/Designer	5	10	EXPERIENCE: 5
Brief Explanation of Responsibilities			
Mr. Workman will be responsible for activities the project details.	at will include development of project dra	awings, transferring survey data to proje	ct plans, and development of
EDUCATION (Degree, Year, Specialization)			
B.S. 2000 Industrial Engineering Technology			
MEMBERSHIP IN PROFESSIONAL ORGANIZA	TIONS	REGISTRATION (Type, Year, State)	
13. PERSONAL HISTORY STATEMENT OF PR data but keep to essentials)	INCIPALS AND ASSOCIATES RESPO	NSIBLE FOR AML PROJECT DESIGN	(Furnish complete
NAME & TITLE (Last, First, Middle Int.)		YEARS OF EXPERIENCE	
	YEARS OF AML DESIGN EXPERIENCE:	YEARS OF AML RELATED DESIGN	YEARS OF DOMESTIC
Bria, R. Scott. CADD Operator/Designer	12	EXPERIENCE: 18	WATERLINE DESIGN EXPERIENCE: 12
Brief Explanation of Responsibilities			
Mr. Workman will be responsible for activities the project details.	at will include development of project dra	awings, transferring survey data to proje	ct plans, and development of
EDUCATION (Degree, Year, Specialization)			
Certificate of Training, 1997, Ben Franklin Caree	r Center		
Certificate of Training, 1997, Ben Franklin Caree MEMBERSHIP IN PROFESSIONAL ORGANIZA		REGISTRATION (Type, Year, State)	

13. PERSONAL HISTORY STATEMENT OF PR data but keep to essentials)	RINCIPALS AND ASSOCIATES RESPO	NSIBLE FOR AML PROJECT DESIGN	(Furnish complete
NAME & TITLE (Last, First, Middle Int.)		YEARS OF EXPERIENCE	
Frech, Kerry L.	YEARS OF AML DESIGN EXPERIENCE:	YEARS OF AML RELATED DESIGN EXPERIENCE:	YEARS OF DOMESTIC WATERLINE DESIGN
Senior Staff Engineer	15	36	EXPERIENCE: 36
Brief Explanation of Responsibilities			
Mr. Frech will provide expertise in the area of hy	drology and hydraulics, including but no	t limited to stormwater management an	d modeling of drainage systems.
EDUCATION (Degree, Year, Specialization) B.S. 1977 Civil Engineering M. Eng. 1978 Environmental Engineering			
MEMBERSHIP IN PROFESSIONAL ORGANIZA	ATIONS	REGISTRATION (Type, Year, State)	
American Society of Civil Engineers American Water Resources Association		1983 Professional Engineer, WV,PA	
13. PERSONAL HISTORY STATEMENT OF PE data but keep to essentials)	RINCIPALS AND ASSOCIATES RESPO	NSIBLE FOR AML PROJECT DESIGN	(Furnish complete
NAME & TITLE (Last, First, Middle Int.)		YEARS OF EXPERIENCE	
(2003, 1.103, 1.100, 1.11)	YEARS OF AML DESIGN EXPERIENCE:	YEARS OF AML RELATED DESIGN	YEARS OF DOMESTIC
Bruhn, Robert W.		EXPERIENCE:	WATERLINE DESIGN
Director - Engineering	34	46	EXPERIENCE: 0
Brief Explanation of Responsibilities			
Mr. Bruhn will provide expertise in the areas of s	ubsurface investigation, mine fires, soil a	and rock mechanics, and subsidence.	
EDUCATION (Degree, Year, Specialization)  B.S. 1967 Geology			
M.S. 1969 Civil Engineering A.B.D. Civil Engineering			
MEMBERSHIP IN PROFESSIONAL ORGANIZA	ATIONS	REGISTRATION (Type, Year, State)	
American Society of Civil Engineers Association of Engineering Geologists		1982 Professional Engineer, PA	
Society of Mining Engineers			

data but keep to essentials)			
NAME & TITLE (Last, First, Middle Int.)		YEARS OF EXPERIENCE	
Queen, Terry W. Senior Technician	YEARS OF AML DESIGN EXPERIENCE  17	E: YEARS OF AML RELATED DESIGN EXPERIENCE: 34	YEARS OF DOMESTIC WATERLINE DESIGN EXPERIENCE: 17
Brief Explanation of Responsibilities			
	g field data including but not limited to wate tion monitoring and administration services.	r samples, soil borrow samples, refuse sa	amples, and verification of
EDUCATION (Degree, Year, Specialization 1986 Math and Physical Education Class 1992 Drafting and Design			
MEMBERSHIP IN PROFESSIONAL ORGA	ANIZATIONS	REGISTRATION (Type, Year, State)	
	7.1.1.2.1.1.0.1.0	Troxler Nuclear Densometer Certification WVDOH Portland Cement Concrete	ation
	OF PRINCIPALS AND ASSOCIATES <b>RES</b>	Troxler Nuclear Densometer Certifica WVDOH Portland Cement Concrete	ation and Compaction
13. PERSONAL HISTORY STATEMENT ( data but keep to essentials)		Troxler Nuclear Densometer Certifica WVDOH Portland Cement Concrete	ation and Compaction
13. PERSONAL HISTORY STATEMENT (data but keep to essentials)  NAME & TITLE (Last, First, Middle Int.)  Fuller, Jayme L.		Troxler Nuclear Densometer Certification WVDOH Portland Cement Concrete PONSIBLE FOR AML PROJECT DESIGNATION YEARS OF EXPERIENCE	ation and Compaction
13. PERSONAL HISTORY STATEMENT (data but keep to essentials)  NAME & TITLE (Last, First, Middle Int.)	OF PRINCIPALS AND ASSOCIATES <b>RES</b> YEARS OF AML DESIGN EXPERIENCE	Troxler Nuclear Densometer Certification WVDOH Portland Cement Concrete PONSIBLE FOR AML PROJECT DESIGN YEARS OF EXPERIENCE E: YEARS OF AML RELATED DESIGN EXPERIENCE:	ation and Compaction  N (Furnish complete  YEARS OF DOMESTIC WATERLINE DESIGN
13. PERSONAL HISTORY STATEMENT (data but keep to essentials)  NAME & TITLE (Last, First, Middle Int.)  Fuller, Jayme L.  Assistant Environmental Manager  Brief Explanation of Responsibilities	OF PRINCIPALS AND ASSOCIATES <b>RES</b> YEARS OF AML DESIGN EXPERIENCE  8  services related to natural resources, inclu	Troxler Nuclear Densometer Certifica WVDOH Portland Cement Concrete PONSIBLE FOR AML PROJECT DESIGNERS OF EXPERIENCE  YEARS OF EXPERIENCE YEARS OF AML RELATED DESIGN EXPERIENCE: 8	Ation and Compaction  N (Furnish complete  YEARS OF DOMESTIC WATERLINE DESIGN EXPERIENCE: 0
13. PERSONAL HISTORY STATEMENT ( data but keep to essentials)  NAME & TITLE (Last, First, Middle Int.)  Fuller, Jayme L.  Assistant Environmental Manager  Brief Explanation of Responsibilities  Ms. Fuller will be responsible for providing restoration or mitigation, endangered spec	OF PRINCIPALS AND ASSOCIATES RES  YEARS OF AML DESIGN EXPERIENCE  8  services related to natural resources, includies and stream restoration.	Troxler Nuclear Densometer Certifica WVDOH Portland Cement Concrete PONSIBLE FOR AML PROJECT DESIGNERS OF EXPERIENCE  YEARS OF EXPERIENCE YEARS OF AML RELATED DESIGN EXPERIENCE: 8	Ation and Compaction  N (Furnish complete  YEARS OF DOMESTIC WATERLINE DESIGN EXPERIENCE: 0
13. PERSONAL HISTORY STATEMENT ( data but keep to essentials)  NAME & TITLE (Last, First, Middle Int.)  Fuller, Jayme L.  Assistant Environmental Manager  Brief Explanation of Responsibilities  Ms. Fuller will be responsible for providing restoration or mitigation, endangered specific speci	OF PRINCIPALS AND ASSOCIATES RES  YEARS OF AML DESIGN EXPERIENCE  8  services related to natural resources, includies and stream restoration.	Troxler Nuclear Densometer Certifica WVDOH Portland Cement Concrete PONSIBLE FOR AML PROJECT DESIGNERS OF EXPERIENCE  YEARS OF EXPERIENCE YEARS OF AML RELATED DESIGN EXPERIENCE: 8	Ation and Compaction  N (Furnish complete  YEARS OF DOMESTIC WATERLINE DESIGN EXPERIENCE: 0
13. PERSONAL HISTORY STATEMENT ( data but keep to essentials)  NAME & TITLE (Last, First, Middle Int.)  Fuller, Jayme L.  Assistant Environmental Manager  Brief Explanation of Responsibilities  Ms. Fuller will be responsible for providing	OF PRINCIPALS AND ASSOCIATES RES  YEARS OF AML DESIGN EXPERIENCE  8  services related to natural resources, includies and stream restoration.  n)	Troxler Nuclear Densometer Certifica WVDOH Portland Cement Concrete PONSIBLE FOR AML PROJECT DESIGNERS OF EXPERIENCE  YEARS OF EXPERIENCE YEARS OF AML RELATED DESIGN EXPERIENCE: 8	Ation and Compaction  N (Furnish complete  YEARS OF DOMESTIC WATERLINE DESIGN EXPERIENCE: 0  n, benthic studies, wetland

Equipment: Plotte	ers	Software: AutoCAD / Civil 3D
Digita	l Planimeters	MicroStation
Digita	l Cameras	Microsoft Office Suite
Photo	copiers/Printers/Scanners	Sewer CAD
Surve	eying Stations	Water CAD
GPS	Units	Hydrocalc Hydraulics
		TR-55
		Numerous Hydrology/Hydraulic Models
		Maptech (Professional)
		REAME (Slope Stability)
		GeoPack Design
		Google Earth

15. CURRENT ACTIVITIES ON	WHICH YOUR FIRM IS THE D	ESIGNATED EN	GINEER OF RE	CORD	
PROJECT NAME, TYPE AND LOCATION	NAME AND ADDRESS OF OWNER	NATURE OF Y	YOUR FIRM'S ISIBILITY	ESTIMATED CONSTRUCTION COST	PERCENT COMPLETE
Larry Frederick Highwall & Refuse Harrison County, WV	WV Department of Environmental Protection Office of Abandoned Mine Lands and Reclamation	Preparation of I	reclamation	\$450,000	98%
Oldfield Branch (Hall) Drainage Mingo County, WV	WV Department of Environmental Protection Office of Abandoned Mine Lands and Reclamation	Preparation of I	reclamation	\$500,000	95%
City of Wheeling Landfill Closure Ohio County, WV	WV Department of Environmental Protection Landfill Closure Assistance Program	Preparation of the and closure des		\$6,000,000	30%
TOTAL NUMBER OF PROJEC	TS: 3 (primary office)		TOTAL ESTIMA	ATED CONSTRUCTION COSTS	: \$6,950,000.00

PROJECT NAME, TYPE AND LOCATION	NATURE OF FIRMS RESPONSIBILITY	NAME AND ADDRESS OF OWNER	ESTIMATED COMPLETION DATE	ESTIMATED CONS	STRUCTION COST
				ENTIRE PROJECT	YOUR FIRMS RESPONSIBILITY
None					

PROJECT NAME, TYPE AND LOCATION AND LOCATION AND LOCATION APRIGO POTAIS ARIGO POTAI	17. COMPLETED WORK WITHIN LAST 5 YE	ARS ON WHICH YOUR FIRM WAS THI	E DESIGNATED ENGINEER OF RECORD		
Amigo Portals Raleigh County, WV The scope of work involved providing closure of 19 mine portals with bat gates or mine seals, covering exposed refuse, providing stream realignment and streambank protection, and providing proper drainage control measures. We also prepared and obtained a Stormwater NPDES Permit and CCE_404 Permit.  Greystone Mine Drainage Monongalia County, WV The scope of work involved design for construction of a collection system using underdrains, a conveyance drainage system, and site reclamation.  Earling Refuse Pile Logan County, WV The scope of work involves seal the mine portal(s), bat gates, providing proper drainage control measures and site reclamation.  Reynoldsville Refuse Harrison County, WV The scope of work involved design for construction of a collection, west Virginia Division of Environmental Protection, Abandoned Mine Lands Program Charleston, West Virginia  West Virginia Division of S61K Environmental Protection, Abandoned Mine Lands Program Charleston, West Virginia  West Virginia Division of S61K Environmental Protection, Abandoned Mine Lands Program Charleston, West Virginia  West Virginia Division of S61K Environmental Protection, Abandoned Mine Lands Program Charleston, West Virginia  West Virginia Division of S61K Environmental Protection, Abandoned Mine Lands Program Charleston, West Virginia  West Virginia Division of S100K Environmental Protection, Abandoned Mine Lands Program Charleston, West Virginia  West Virginia Division of S100K Environmental Protection, Abandoned Mine Lands Program Charleston, West Virginia  West Virginia Division of S80K Environmental Protection, Abandoned Mine Lands Program Charleston, West Virginia  Charleston, West Virginia  West Virginia Division of S80K Environmental Protection, Abandoned Mine Lands Program Charleston, West Virginia  Charleston, West				YEAR	
Raleigh County, WV The scope of work involved providing closure of 19 mine portals with bat gates or mine seals, covering exposed refuse, providing stream realignment and streambank protection, and providing proper drainage control measures. We also prepared and obtained a Stormwater NPDES Permit and COE 404 Permit.  Greystone Mine Drainage Monongalia County, WV The scope of work involved design for construction of a collection system using underdraina, a conveyance drainage system, and site reclamation.  Earling Refuse Pile Logan County, WV The scope of work involved design for construction of mine portal seals, bat gates, providing proper drainage control measures and providing streambank stabilization.  Reynoldsvilla Refuse Hearting of the streambank stabilization.  Laurel Point Strip The scope of work involved design for construction of mine portal seals, backfilling  West Virginia Division of Staft 2011  West Virginia Division of Staft 2011  Environmental Protection, (Fee)  West Virginia Division of Staft 2011  West Virginia Division of Staft 2011  West Virginia Division of Staft 2011  West Virginia Division of Staft 2012  West Virginia Division of			,	2014	
The scope of work involved providing closure of 19 mine portals with bat gates or mine seals, covering exposed refuse, providing stream realignment and streambank protection, and providing proper drainage control measures. We also prepared and obtained a Stormwater NPDES Permit and COE 404 Permit.  Greystone Mine Drainage Monongalia County, WV The scope of work involved design for construction of a collection system using underdrains, a conveyance drainage system, and site reclamation.  Earling Refuse Pile Logan County, WV The scope of work involved seal the mine portal(s), bat gates, providing proper drainage control measures and site reclamation.  Reynoldsville Refuse Harrison County, WV The scope of work involved design for construction of mine portal seals, bat gates, regrading and soil covering refuse areas, subsurface drainage collection, providing proper drainage control measures and providing streambank stabilization.  Laurel Point Strip Monongalia County, WV The scope of work involved design for construction of mine portal seals, backfilling Mest Virginia Division of Storm Storm Charleston, Free Program Charleston, West Virginia  West Virginia Division of Storm Storm Charleston, Free Program Charleston, West Virginia Division of Storm Charleston, Free Program Charleston, West Virginia Protection, Free Program Charleston, West Virginia Program Charleston of \$80K 2012 YES Program Charleston of Storm Program Charlesto				2014	163
of 19 mine portals with bat gates or mine seals, covering exposed refuse, providing stream realignment and streambank protection, and providing proper drainage control measures. We also prepared and obtained a Stormwater NPDES Permit and COE 404 Permit.  West Virginia Division of \$45K \$2011 \$YES \$45K			(1 66)		
seals, covering exposed refuse, providing stream realignment and streambank protection, and providing proper drainage control measures. We also prepared and obtained a Stormwater NPDES Permit and COE 404 Permit.  Greystone Mine Drainage Monongalia County, WV The scope of work involved design for construction of a collection system using underdrains, a conveyance drainage system, and site reclamation.  Earling Refuse Pile Logan County, WV The scope of work involves seal the mine portal(s), bat gates, providing proper drainage control measures and site reclamation.  Reynoldsville Refuse Harrison County, WV The scope of work involved design for construction of mine portal seals, bat gates, regrading and soil covering refuse areas, subsurface drainage control measures and providing streambank stabilization.  Laurel Point Strip Monongalia County, WV The scope of work involved design for construction of mine portal seals, backfilling Mest Virginia Division of Environmental Protection, Abandoned Mine Lands Program Charleston, West Virginia  West Virginia Division of Stork Environmental Protection, (Fee) Abandoned Mine Lands Program Charleston, West Virginia  West Virginia Division of Stork Environmental Protection, (Fee) Abandoned Mine Lands Program Charleston, West Virginia  Charleston, West Virginia  West Virginia Division of Stork Environmental Protection, (Fee) Abandoned Mine Lands Program Charleston, West Virginia  Charleston, West Virginia  West Virginia Division of Stork Environmental Protection, (Fee) Abandoned Mine Lands Program Charleston, West Virginia  Charleston, West Virginia  Charleston, West Virginia  Charleston, West Virginia		_			
stream realignment and streambank protection, and providing proper drainage control measures. We also prepared and obtained a Stormwater NPDES Permit and COE 404 Permit.  Greystone Mine Drainage Monongalia County, WV The scope of work involved design for construction of a collection system using underdrains, a conveyance drainage system, and site reclamation.  Earling Refuse Pile Cagan County, WV The scope of work involves seal the mine portal(s), bat gates, providing proper drainage control measures and site reclamation of mine portal seals, bat gates, regrading and soil covering refuse areas, subsurface drainage collection, providing proper drainage control measures and providing streambank stabilization.  Laurel Pont Strip Monongalia County, WV The scope of work involved design for construction of mine portal seals, bat gates, regrading and soil covering refuse areas, subsurface drainage control measures and providing streambank stabilization.  Laurel Pont Strip Monongalia County, WV The scope of work involved design for construction of mine portal seals, backfilling to the strip of the str		<b>3</b>			
control measures. We also prepared and obtained a Stormwater NPDES Permit and COE 404 Permit.  Greystone Mine Drainage Monongalia County, WV He scope of work involved design for construction of a collection system using underdrains, a conveyance drainage system, and site reclamation.  Earling Refuse Pile Logan County, WV He scope of work involves seal the mine portal(s), bat gates, providing proper drainage control measures and site reclamation.  Reynoldsville Refuse Harrison County, WV He scope of work involved design for construction of mine portal seals, bat gates, regrading and soil covering refuse areas, subsurface drainage control measures and providing streambank stabilization.  West Virginia Division of laurel Protection, Abandoned Mine Lands Program Charleston, West Virginia  West Virginia Division of laurel Protection, Abandoned Mine Lands Program Charleston, West Virginia  West Virginia Division of laurel Protection, Abandoned Mine Lands Program Charleston, West Virginia  West Virginia Division of laurel Protection, Abandoned Mine Lands Program Charleston, West Virginia  West Virginia Division of laurel Protection, Abandoned Mine Lands Program Charleston, West Virginia  West Virginia Division of laurel Protection, Abandoned Mine Lands Program Charleston, West Virginia Division of laurel Protection, Abandoned Mine Lands Program Charleston, West Virginia Division of laurel Protection, Abandoned Mine Lands Program Charleston, West Virginia Division of laurel Protection, Abandoned Mine Lands Program Charleston, West Virginia					
obtained a Stormwater NPDES Permit and COE 404 Permit.  Greystone Mine Drainage Monongalia County, WV The scope of work involved design for construction of a collection system using underdrains, a conveyance drainage system, and site reclamation.  Earling Refuse Pile Logan County, WV The scope of work involves seal the mine portal(s), bat gates, providing proper drainage control measures and site reclamation.  Reynoldsville Refuse Harrison County, WV The scope of work involved design for construction of mine portal seals, bat gates, regrading and soil covering refuse areas, subsurface drainage collection, providing proper drainage control measures and providing streambank stabilization.  Reynoldsville Refuse Harrison County, WV The scope of work involved design for construction of mine portal seals, bat gates, regrading and soil covering refuse areas, subsurface drainage collection, providing proper drainage control measures and providing streambank stabilization.  West Virginia Division of Storm Charleston, West Virginia  Charleston, West Virginia  West Virginia Division of Storm Charleston, West Virginia  West Virginia Division of Storm Charleston, West Virginia  West Virginia Division of Storm Charleston, West Virginia  Charleston, West Virginia					
GCE 404 Permit. Greystone Mine Darianage Monongalia County, WV The scope of work involved design for construction of a collection system using underdrains, a conveyance drainage system, and site reclamation.  Earling Refuse Pile Logan County, WV The scope of work involves seal the mine portal(s), bat gates, providing proper drainage control measures and site reclamation.  Reynoldsville Refuse Harrison County, WV The scope of work involved design for construction of mine portal seals, bat gates, subsurface drainage control measures and providing streambank stabilization.  West Virginia Division of Story West Virginia  West Virginia Division of Story West Virginia West Virginia West Virginia West Virginia West Virginia West Virginia Challeston, West Virginia					
Greystone Mine Drainage Monongalia County, WV The scope of work involved design for construction of a collection system using underdrains, a conveyance drainage system, and site reclamation.  Earling Refuse Pile Logan County, WV The scope of work involves seal the mine portal(s), bat gates, providing proper drainage control measures and site reclamation.  Reynoldsville Refuse Harrison County, WV The scope of work involved design for construction of mine portal seals, backfilling For the scope of work involved design for construction of mine portal seals, backfilling Charleston, West Virginia  West Virginia Division of Environmental Protection, Abandoned Mine Lands Program Charleston, West Virginia  West Virginia Division of Environmental Protection, Abandoned Mine Lands Program Charleston, West Virginia  West Virginia Division of Environmental Protection, Abandoned Mine Lands Program Charleston, West Virginia  West Virginia Division of Environmental Protection, Abandoned Mine Lands Program Charleston, West Virginia  West Virginia  West Virginia  West Virginia  West Virginia  West Virginia  Charleston, West Virginia  West Virginia  West Virginia  Charleston, West Virginia					
Monongalia County, WV The scope of work involved design for construction of mine portal seals, bat gates, regrading and soil covering refuse areas, subsurface drainage control measures and providing streambank stabilization.  Laurel Point Strip Monongalia County, WV The scope of work involved design for construction of mine portal seals, backfilling Charleston, West Virginia Division of Environmental Protection, (Fee)  Mest Virginia Division of Environmental Protection, (Fee)  West Virginia Division of Environmental Protection, (Fee)  West Virginia Division of Strip Monongalia County, WV The scope of work involved design for construction of mine portal seals, backfilling Charleston, West Virginia Division of Strip Monongalia County, WV The scope of work involved design for construction of mine portal seals, backfilling Charleston, West Virginia Division of Strip Monongalia County, WV Charleston, West Virginia Division of Charleston, West Virginia Charleston, West Virginia Division of Strip Monongalia County, WV Charleston, West Virginia Division of Charleston, West Virginia Charleston, West Vi		West Virginia Division of	\$15K	2011	VES
The scope of work involved design for construction of a collection system using underdrains, a conveyance drainage system, and site reclamation.  Earling Refuse Pile Logan County, WV Environmental Protection, Abandoned Mine Lands Program Charleston, West Virginia Division of Environmental Protection, Abandoned Mine Lands Program Charleston, West Virginia Division of Environmental Protection, Abandoned Mine Lands Program Charleston, West Virginia Division of West Virginia Division Division Division Division Division Division Division				2011	123
construction of a collection system using underdrains, a conveyance drainage system, and site reclamation.  Earling Refuse Pile Logan County, WV The scope of work involves seal the mine portal(s), bat gates, providing proper drainage control measures and site reclamation.  Reynoldsville Refuse Harrison County, WV The scope of work involved design for construction of mine portal seals, bat gates, regrading and soil covering refuse areas, subsurface drainage control measures and providing streambank stabilization.  Laurel Point Strip Monongalia County, WV The scope of work involved design for construction of mine portal seals, backfilling Charleston, West Virginia	The scope of work involved design for		(1 00)		
and site reclamation.  Earling Refuse Pile Logan County, WV The scope of work involves seal the mine portal(s), bat gates, providing proper drainage control measures and site reclamation.  Reynoldsville Refuse Harrison County, WV The scope of work involved design for construction of mine portal seals, bat gates, regrading and soil covering refuse areas, subsurface drainage control measures and providing streambank stabilization.  Laurel Point Strip Monongalia County, WV The scope of work involved design for construction of mine portal seals, backfilling Charleston, West Virginia  West Virginia Division of Environmental Protection, Abandoned Mine Lands Program Charleston, West Virginia  West Virginia  West Virginia  West Virginia  West Virginia  West Virginia  Five Seach  Sank  Sank  Sank  Sank  Sank  Sank  Sank  Charleston, West Virginia					
Earling Refuse Pile Logan County, WV The scope of work involves seal the mine portal(s), bat gates, providing proper drainage control measures and site reclamation.  Reynoldsville Refuse Harrison County, WV The scope of work involved design for construction of mine portal seals, bat gates, regrading and soil covering refuse areas, subsurface drainage control measures and providing streambank stabilization.  Laurel Point Strip Monongalia County, WV The scope of work involved design for construction of mine portal seals, bat gates, regrading and soil covering refuse areas, subsurface drainage control measures and providing streambank stabilization.  Laurel Point Strip Monongalia County, WV The scope of work involved design for construction of mine portal seals, backfilling Charleston, West Virginia  West Virginia Division of service fine protection, Abandoned Mine Lands Program Charleston, West Virginia  West Virginia Division of service fine protection, Abandoned Mine Lands Program Charleston, West Virginia  West Virginia Division of service fine protection, Abandoned Mine Lands Program Charleston, West Virginia		•			
Logan County, WV The scope of work involves seal the mine portal(s), bat gates, providing proper drainage control measures and site reclamation.  Reynoldsville Refuse Harrison County, WV The scope of work involved design for construction of mine portal seals, bat gates, subsurface drainage control measures and providing streambank stabilization.  Laurel Point Strip Monongalia County, WV Monogalia County, WV Abandoned Mine Lands Program Charleston, West Virginia  Environmental Protection, Abandoned Mine Lands Program Charleston, West Virginia  Environmental Protection, Abandoned Mine Lands Program Charleston, West Virginia  Fine scope of work involved design for construction of mine portal seals, backfilling Charleston, West Virginia					
The scope of work involves seal the mine portal(s), bat gates, providing proper drainage control measures and site reclamation.  Reynoldsville Refuse Harrison County, WV Environmental Protection, Abandoned Mine Lands Program Charleston, West Virginia Division of Environmental Protection, Abandoned Mine Lands Program Charleston, West Virginia  Charleston, West Virginia Division of Fee)  Abandoned Mine Lands Program (Fee)  Charleston, West Virginia  Charleston, West Virginia  West Virginia Division of Fee)  Abandoned Mine Lands Program Charleston, West Virginia			•	2011	YES
portal(s), bat gates, providing proper drainage control measures and site reclamation.  Reynoldsville Refuse Harrison County, WV The scope of work involved design for construction of mine portal seals, bat gates, regrading and soil covering refuse areas, subsurface drainage collection, providing proper drainage control measures and providing streambank stabilization.  Laurel Point Strip Monongalia County, WV The scope of work involved design for construction of mine portal seals, backfilling  West Virginia Division of providing proper drainage collection, providing proper drainage control measures and providing streambank stabilization.  Laurel Point Strip Monongalia County, WV The scope of work involved design for construction of mine portal seals, backfilling  Charleston, West Virginia  West Virginia Division of providing proper (Fee)  Abandoned Mine Lands Program Charleston, West Virginia			(Fee)		
drainage control measures and site reclamation.  Reynoldsville Refuse Harrison County, WV The scope of work involved design for construction of mine portal seals, bat gates, regrading and soil covering refuse areas, subsurface drainage collection, providing proper drainage control measures and providing streambank stabilization.  Laurel Point Strip Monongalia County, WV The scope of work involved design for construction of mine portal seals, backfilling  West Virginia Division of Environmental Protection, Abandoned Mine Lands Program (Fee)  West Virginia Division of Environmental Protection, Abandoned Mine Lands Program Charleston, West Virginia					
reclamation.  Reynoldsville Refuse Harrison County, WV The scope of work involved design for construction of mine portal seals, bat gates, regrading and soil covering refuse areas, subsurface drainage collection, providing proper drainage control measures and providing streambank stabilization.  Laurel Point Strip Monongalia County, WV The scope of work involved design for construction of mine portal seals, backfilling  Reynoldsville Refuse West Virginia Division of Environmental Protection, West Virginia  West Virginia Division of Environmental Protection, Abandoned Mine Lands Program Charleston, West Virginia  Charleston, West Virginia		Chancsion, West Virginia			
Harrison County, WV The scope of work involved design for construction of mine portal seals, bat gates, regrading and soil covering refuse areas, subsurface drainage collection, providing proper drainage control measures and providing streambank stabilization.  Laurel Point Strip Monongalia County, WV The scope of work involved design for construction of mine portal seals, backfilling  Environmental Protection, Abandoned Mine Lands Program Charleston, West Virginia  Environmental Protection, Abandoned Mine Lands Program Charleston, West Virginia  (Fee)  Abandoned Mine Lands Program Charleston, West Virginia					
The scope of work involved design for construction of mine portal seals, bat gates, regrading and soil covering refuse areas, subsurface drainage collection, providing proper drainage control measures and providing streambank stabilization.  Laurel Point Strip  Monongalia County, WV  The scope of work involved design for construction of mine portal seals, backfilling  Abandoned Mine Lands Program  Charleston, West Virginia  West Virginia Division of \$80K 2012 YES  Environmental Protection, (Fee)  Abandoned Mine Lands Program  Charleston, West Virginia			•	2012	YES
construction of mine portal seals, bat gates, regrading and soil covering refuse areas, subsurface drainage collection, providing proper drainage control measures and providing streambank stabilization.  Laurel Point Strip  Monongalia County, WV  The scope of work involved design for construction of mine portal seals, backfilling  Charleston, West Virginia			(Fee)		
regrading and soil covering refuse areas, subsurface drainage collection, providing proper drainage control measures and providing streambank stabilization.  Laurel Point Strip West Virginia Division of \$80K 2012 YES Monongalia County, WV Environmental Protection, (Fee)  The scope of work involved design for construction of mine portal seals, backfilling Charleston, West Virginia					
subsurface drainage collection, providing proper drainage control measures and providing streambank stabilization.  Laurel Point Strip West Virginia Division of S80K 2012 YES Monongalia County, WV Environmental Protection, (Fee)  The scope of work involved design for construction of mine portal seals, backfilling Charleston, West Virginia		Charleston, West Virginia			
proper drainage control measures and providing streambank stabilization.  Laurel Point Strip West Virginia Division of S80K 2012 YES  Monongalia County, WV Environmental Protection, (Fee)  The scope of work involved design for construction of mine portal seals, backfilling Charleston, West Virginia					
providing streambank stabilization.  Laurel Point Strip  Monongalia County, WV  Environmental Protection, The scope of work involved design for construction of mine portal seals, backfilling  Charleston, West Virginia  S80K  (Fee)  Abandoned Mine Lands Program  Charleston, West Virginia					
Laurel Point Strip  Monongalia County, WV  Environmental Protection, The scope of work involved design for construction of mine portal seals, backfilling  West Virginia Division of \$80K  Environmental Protection, Abandoned Mine Lands Program Charleston, West Virginia					
The scope of work involved design for construction of mine portal seals, backfilling Charleston, West Virginia			\$80K	2012	YES
construction of mine portal seals, backfilling Charleston, West Virginia			(Fee)		
		_			
tne exposed and dangerous nighwalls,		Charleston, West Virginia			
regrading and soil covering refuse areas providing proper drainage control measures					
and providing streambank stabilization.					

Cherokee Complex McDowell County, WV The scope of work involved design for construction of structure demolition and disposal, regrading and soil covering a refuse areas, subsurface drainage collection, providing proper drainage control measures, natural stream restoration and providing streambank stabilization.	West Virginia Division of Environmental Protection, Abandoned Mine Lands Program Charleston, West Virginia	\$44K (Fee)	2012	YES
Lynch Run Highwall Harrison County, WV The scope of work involves providing seals for the collapsed portals, backfilling the highwalls, reclamation of the refuse pile, and providing proper controlled drainage including natural stream design. Construction plans and technical specifications were developed.	West Virginia Division of Environmental Protection, Abandoned Mine Lands Program Charleston, West Virginia	\$50K (Fee)	2010	YES
Wheatley Branch (Luthy) Portals Logan County, WV The scope of work involved several locations of abandoned trash piles, access road construction, twenty-nine (29) mine seals and providing proper drainage control measures. We also prepared and obtained a Stormwater NPDES Permit, WVDOH MM-109 permits and a non-reporting nationwide COE 404 permit.	West Virginia Division of Environmental Protection, Abandoned Mine Lands Program Charleston, West Virginia	\$75K (Fee)	2013	YES
Erbacon CR9 Webster County WL Feasibility Study Webster County, WV The scope of work included interviewing local residents and government officials; collecting and analyzing surface and private water supply samples; researching water quality records; designing and costing remedial measures; calculating the percentage of wells that had been degraded by mining activity; and summarizing the findings in a report.	West Virginia Division of Environmental Protection, Abandoned Mine Lands Program Charleston, West Virginia	\$15K (Fee)	2011	NA

18. COMPLETED WORK W OF WORK FOR WHIC	VITHIN LAST 5 YEARS ON WHIC CH YOUR FIRM WAS RESPONS	CH YOUR FIRM HAS BEEN A SUB-CONS IBLE)	ULTANT TO	O OTHER FIRMS (IN	DICATE PHASE								
PROJECT NAME, TYPE	NAME AND ADDRESS	ESTIMATED CONSTRUCTION COST	YEAR	CONSTRUCTED	FIRM ASSOCIATED								
AND LOCATION NA	OF OWNER	OF YOUR FIRM'S PORTION		(YES OR NO)	WITH								
IVA													
\\													
	¥		1		05								
	11												
		#I											
19. Use this space to provide Abandoned Mine Lands		scription of resources supporting your firm'	s qualificati	ons to perform work	for the West Virginia								
	•				-								
Please see attache	ed "Brief Firm History and Expe	erience" for more details of qualification	s. 										
20. The foregoing is a staten	nent of facts.												
Signature: Ploulis	- Shorty	Title: Engineering Manager		Date: November 4,	<u>2015</u>								
Printed Name: Charles F. St	raley, P.E.												

Attachment "C" Page 1 of 6

AML and RELATED PROJECT	T EXPERIEN	ICE MATRI	X																	
								PROJ	ECT EX	(PERIE	NCE F	REQUIRE	MENTS						PARTICIPATION IT	Y STAFF TION/CAPAC TY anagement essional
PROJECT	Exp. Basis C=Corp. P=Personnel *	Additional Info Provided in Section(s)	Abandoned Surface Mine Reclamation	Abandoned Deep Mine Reclamation	Portal/Shaft Closure	Hydrologic/Hydraulic Design/Eval.	Remining Evaluation	Mine/Refuse Fire Abatement	Subsidence Investigation Mitigation	Hazardous Waste Disposal	Project Specifications	Water Quality Evaluation/Mitigation/ Replacement	Construction Inspection/Management	Water Treatment	Equipment/Structure Removal	Stream Restoration	Geotechnical/Stability	Mapping	Charles F. Straley, PE	
Mingo County PSD Feasibility Study	C/P	3	Х			Х						x							M/P	
Amigo Portals	C/P	3	Х	Х	Х	Х					Х	Х				Х		Х	M/P	
Larry Frederick Highwall & Refuse	C/P	3	X	Х	Х	Х	Х		х		Х	Х			Х		Х	Х	M/P	
Oldfield Branch (Hall) Drainage	C/P	3	Х	Х	Х	Х					Х	Х					Х	Х	M/P	
Eastern Wyoming County PSD Feasibility Study	C/P	3	Х			Х						Х							M/P	
Raleigh County PSD Feasibility Study	C/P	3	Х			Х						Х							M/P	
Wheatley Branch (Lutyhy) Portals	C/P	3	Х	Х	Х	Х					Х	Х			Х		Х	Х	M/P	
Webster County Commission Diana Area Feasibility Study	C/P	3	X			X						X							M/P	
Cherokee Complex	C/P	3	Χ			Х	Χ				Х	Χ			Х	Χ	Х	Х	M/P	
Laurel Point Strip	C/P	3	Х	Χ	Х	Х					Х	Х			Х	Х	Х	Х	M/P	
Reynoldsville Refuse	C/P	3	Χ	Χ	Х	Х			Х		Х	Χ			Х	Х	Х	Х	M/P	
Earling Refuse Pile	C/P	3	Х	Χ	Х	Х					Х	Х			Х	Х	Х	Х	M/P	
Erbacon CR9 Webster County WL Feasibility Study	C/P	3	X			X						X							M/P	
Kanawha Rambling Hills Water Study	C/P	3	X			Х	_					Х		_					M/P	
Davis Creek Water Study	C/P	3	Χ			Х						Χ							M/P	

<sup>\*</sup> List whether project experience is corporate or personnel based or both
\*\* Use this area to provide specific sections or pages if needed for reference

<sup>\*\*\*</sup> List Primary Design personnel and their functional capacity for the projects listed

AML and RELATED PROJEC	T EXPERIEN	ICE MATRI	X																	
								PROJ	ECT EX	(PERIE	NCE F	REQUIRE	MENTS						PARTICIPATION IT	RY STAFF TION/CAPAC TY anagement fessional
PROJECT	Exp. Basis C=Corp. P=Personnel *	Additional Info Provided in Section(s) **	Abandoned Surface Mine Reclamation	Abandoned Deep Mine Reclamation	Portal/Shaft Closure	Hydrologic/Hydraulic Design/Eval.	Remining Evaluation	Mine/Refuse Fire Abatement	Subsidence Investigation Mitigation	Hazardous Waste Disposal	Project Specifications	Water Quality Evaluation/Mitigation/ Replacement	Construction Inspection/Management	Water Treatment	Equipment/Structure Removal	Stream Restoration	Geotechnical/Stability	Mapping	Charles F. Straley, PE	
Coalburg Water Study	C/P	3	Χ			Х						Χ							M/P	
Wallace 353 Water Study	C/P	3	Χ			Х						Χ							M/P	
Wallace 354 Water Study	C/P	3	Χ			Х						Х							M/P	
Greystone Mine Drainage	C/P	3	Χ	Х	Х	Х					Х	Χ					Х	Х	M/P	
Route 60 Drainage	C/P	3	Х	Х	Х	Χ					Х						Х	Х	M/P	
Malllory Refuse	C/P	3	Χ		Χ	Х	Х				Х				Х		Х	Х	M/P	
Lynch Run Highwall #6	C/P	3	Χ		Х	Х					Х	Χ		Х	Х	Χ	Х	Х	M/P	
Duck Creek Landslide	C/P	3	Х			Х					Χ						Х	Х	M/P	
Heizer Creek Drainage	C/P	3	Χ	Χ	Х	Х					Х						Х	Х	M/P	
Wolfpen Landslide	C/P	3	Χ	Χ	Х	Х					Х						Х	Х	M/P	
Hominy Creek	C/P	3	Χ			Х						Χ							M/P	
Logan (Marcum) Drainage	C/P	3	Х	Х	Х	Χ					Х	Χ					Х	Х	M/P	
Bud Alpoca	C/P	3				Х						Χ							M/P	
Nuriva Maben	C/P	3				Х						Χ							M/P	
Herndon Heights	C/P	3				Х						Х							M/P	
Handley/Upper Creek	C/P	3	Χ	Χ	Х	Х					Х	Χ					Х	Х	M/P	
Titus Road	C/P		Χ			Х					Х	Х		Х			Х	Х	M/P	
American Legion	C/P		Χ			Х					Х	Χ		Х			Х	Х	M/P	
Cogar	C/P			Х	Х	Х							Х						M/P	
East Branch Phase II	C/P		Х			Х					Х	Х		Х		Х	Х	Х	M/P	
West Branch Headwaters	C/P		Х	Х	Х	Х			Х			Х				Х		Х	M/P	
Lake Milton Reclamation	C/P		Х			Х					Х	Х					Х	Х	M/P	
Middleton Run Reclamation	C/P		Χ			Х					Х	Χ						Х	M/P	

<sup>\*</sup> List whether project experience is corporate or personnel based or both

\*\* Use this area to provide specific sections or pages if needed for reference

\*\*\* List Primary Design personnel and their functional capacity for the projects listed

AML and RELATED PROJEC	T EXPERIEN	ICE MATRI	X																	
								PROJ	ECT EX	(PERIE	NCE F	REQUIRE	MENTS						PARTICIPATION IT	Y STAFF TION/CAPAC TY anagement essional
PROJECT	Exp. Basis C=Corp. P=Personnel *	Additional Info Provided in Section(s)	Abandoned Surface Mine Reclamation	Abandoned Deep Mine Reclamation	Portal/Shaft Closure	Hydrologic/Hydraulic Design/Eval.	Remining Evaluation	Mine/Refuse Fire Abatement	Subsidence Investigation Mitigation	Hazardous Waste Disposal	Project Specifications	Water Quality Evaluation/Mitigation/ Replacement	Construction Inspection/Management	Water Treatment	Equipment/Structure Removal	Stream Restoration	Geotechnical/Stability	Mapping	Charles F. Straley, PE	
Latrobe (Gibson) Landslide	C/P	3		Χ	Х	Х					Х					Х	Х	Х	M/P	
Lodestar Energy	C/P		Χ	Χ	Χ	Х					Х		Χ			Χ	Х	Χ	M/P	
Ven's Run Maintenance	C/P	3	Х			Х					Х						Х	Х	M/P	
War Waterline	C/P	3										Χ							M/P	
Clarks Gap	C/P	3				Х						Χ							M/P	
War (Dash) Impoundment	C/P	3				Х											Х	Х	M/P	
Whites Run	C/P	3	Х	Χ	Х	Х	Х				Х	Χ		Х		Х			M/P	
Helen Portals	C/P	3	Х	Х	Х	Х	Χ				Х				Χ	Х			M/P	
Bearwallow Branch	C/P	3	Х	Χ	Х	Х	Х				Х					Х			M/P	
Ned's Branch Impoundment	C/P	3	Х		Х	Х					Х	Χ	Χ			Х	Х		Р	
McAlpin Phase II & III	C/P	3	Х	Х	Х	Х	Χ	Х		Х	Х	Χ		Х	Χ	Х	Х		M/P	
McAlpin Phase I	C/P	3	Х	Х	Х	Х	Χ				Х	Χ		Х	Х	Χ	Х		M/P	
Community of Preston	C/P	3				Х					Х		Χ				Х		M/P	
Kingwood 52/6	C/P	3				Х					Х		Х				Х		M/P	
Micajah Ridge	C/P	3				Х						Χ							M/P	
Glen Rogers	C/P	3				Х						Χ							M/P	
Rt. 20 / Gould	C/P	3				Х						Х							M/P	
Elkins/Buckhannon	C/P	3				Х						Χ							M/P	
Laurel Creek	C/P	3		Χ	Х	Х			Х		Х					Х	Х		M/P	
Superior	C/P	3								Χ									Р	
Wash. Heights Review	C/P	3				Х						Χ							Р	
Gaymont	C/P	3				Х						Χ							Р	
Hominy Creek	C/P	3				Χ						Χ							Р	1

<sup>\*</sup> List whether project experience is corporate or personnel based or both \*\* Use this area to provide specific sections or pages if needed for reference

<sup>\*\*\*</sup> List Primary Design personnel and their functional capacity for the projects listed

AML and RELATED PROJEC	T EXPERIEN	NCE MATRI	X																	
								PROJ	ECT EX	(PERIE	NCE F	REQUIRE	MENTS						PARTICIPATION IT THE PARTICIPA	Y STAFF IION/CAPAC IY Inagement essional
PROJECT	Exp. Basis C=Corp. P=Personnel *	Additional Info Provided in Section(s) **	Abandoned Surface Mine Reclamation	Abandoned Deep Mine Reclamation	Portal/Shaft Closure	Hydrologic/Hydraulic Design/Eval.	Remining Evaluation	Mine/Refuse Fire Abatement	Subsidence Investigation Mitigation	Hazardous Waste Disposal	Project Specifications	Water Quality Evaluation/Mitigation/ Replacement	Construction Inspection/Management	Water Treatment	Equipment/Structure Removal	Stream Restoration	Geotechnical/Stability	Mapping	Charles F. Straley, PE	
Elk Creek / Verner	C/P	3				Χ						Χ							Р	
Orlando Mining	C/P	3								Χ					Х					
Scotch Hill	C/P	3									Χ						Χ		Р	
Camp Run AMD	C/P	3	Χ	Χ	Χ	Χ					Χ	Χ		Χ	Х	Χ	Χ		Р	
Mahan	C/P	3	Х			Х					Χ					Х	Х		M/P	
Johnsons Knob	C/P	3	Х	Х	Х	Х	Х				Χ	Χ		Х	Х	Х	Х		Р	
Carolina	C/P	3	Х	Х	Х	Х	Х				Χ				Х		Х		Р	
Hutchinson	C/P	3		Х					Х		Χ						Х		M/P	
Fairmont (Grandstaff)	C/P	3		Х					Х		Χ						Х		M/P	
City of Summersville	C/P	3				Х													Р	
Reynoldsville	C/P	3				Х					Χ		Χ				Χ		M/P	
Mill Creek	C/P	3				Х					Χ			Х			Х		Р	
Majesty	C/P	3	Х	Х	Х	Х	Х	Х	Х		Χ	Χ		Х	Х	Х	Х		Р	
Wash. Hts to Jeffrey	C/P	3										Х								
Gauley River Review	C/P	3				Х													Р	
Heizer/Manila Review	C/P	3				Х													M/P	
Owings	C/P	3	Х	Х	Х	Х	Х			Χ	Х	Х		Х	Х	Х	Х		Р	
Omega	C/P	3		Χ	Х	Х					Χ	Χ				Х	Х		Р	
Mill Creek - Isom	C/P	3										Х								
Weaver-Junior	C/P	3										Х							M/P	
Reynoldsville Phase II	C/P	3										Х							Р	
Mainella	C/P	3		Х					Х		Χ						Х		M/P	
Glen Morgan	C/P	3		Х					Χ		Χ						Х		M/P	

<sup>\*</sup> List whether project experience is corporate or personnel based or both

\*\* Use this area to provide specific sections or pages if needed for reference

\*\*\* List Primary Design personnel and their functional capacity for the projects listed

AML and RELATED PROJE	CT EXPERIEN	NCE MATRI	Χ																	
								PROJ	ECT EX	(PERIE	NCE F	REQUIRE	EMENTS						PARTICIPA I' *** M=Ma	RY STAFF TION/CAPAC TY anagement ressional
PROJECT	Exp. Basis C=Corp. P=Personnel *	Additional Info Provided in Section(s) **	Abandoned Surface Mine Reclamation	Abandoned Deep Mine Reclamation	Portal/Shaft Closure	Hydrologic/Hydraulic Design/Eval.	Remining Evaluation	Mine/Refuse Fire Abatement	Subsidence Investigation Mitigation	Hazardous Waste Disposal	Project Specifications	Water Quality Evaluation/Mitigation/ Replacement	Construction Inspection/Management	Water Treatment	Equipment/Structure Removal	Stream Restoration	Geotechnical/Stability	Mapping	Charles F. Straley, PE	
Harris AMD	C/P	3		Х	Χ	Х					Х			Х					Р	
Lefthand Fork	C/P	3	Χ	Х	Χ	Χ	Χ	Х			Х				Χ	Χ	Х		Р	
Madison Street/Fairview	C/P	3		Χ		Х					Х								Р	
Summerlee	C/P	3	Χ			Х	Х				Х					Χ	Х		M/P	
Cow Creek	C/P	3		Х	Χ	Χ					Х						Х		Р	
Godby Branch	C/P	3				Х					Х						Х		Р	
New Haven Phase II	C/P	3										Χ								
Gauley River Phase II	C/P	3										Х								
Heizer and Manila Ph. II	C/P	3										Х							M/P	
Matheny Hill Phase I	C/P	3										Х							M/P	
Duncan Hill No. 2	C/P	3							Х		Х						Х		M/P	
Urso Subsidence	C/P	3		Х					Х		Х						Х		M/P	
Mill Creek Phase II	C/P	3										Χ								
Duncan Hill Subsidence	C/P	3		Х					Х		Х						Х		M/P	
Cora Mine Drainage II	C/P	3		Χ	Х	Х					Х	Х				Χ			M/P	
Covey Creek Mine	C/P	3		Χ				Х			Х						Х		Р	
Vivian	C/P	3	Х			Х	Х				Х					Χ	Х		Р	
Kimball	C/P	3	Х			Х	Х				Х					Χ	Х		Р	
Hampden Bridge	C/P	3				Х					Х					Χ				
Bear Run Refuse	C/P	3	Х			Х	Х				Х	Х		Х		Χ	Х			
Beaver Creek	C/P	3				Х					Х						Х			
Charleston Landslide	C/P	3	Х								Х						Х			
Garrison Complex	C/P	3		Χ		Х					Х						Х			

<sup>\*</sup> List whether project experience is corporate or personnel based or both
\*\* Use this area to provide specific sections or pages if needed for reference

<sup>\*\*\*</sup> List Primary Design personnel and their functional capacity for the projects listed

Attachment "C" Page 6 of 6

AML and RELATED PROJEC	T EXPERIEN	ICE MATRI	Χ																	
								PROJ	ECT EX	(PERIE	NCE F	REQUIRE	MENTS						PARTICIPAT IT *** M=Ma	Y STAFF FION/CAPAC TY Inagement essional
PROJECT	Exp. Basis C=Corp. P=Personnel *	Additional Info Provided in Section(s) **	Abandoned Surface Mine Reclamation	Abandoned Deep Mine Reclamation	Portal/Shaft Closure	Hydrologic/Hydraulic Design/Eval.	Remining Evaluation	Mine/Refuse Fire Abatement	Subsidence Investigation Mitigation	Hazardous Waste Disposal	Project Specifications	Water Quality Evaluation/Mitigation/ Replacement	Construction Inspection/Management	Water Treatment	Equipment/Structure Removal	Stream Restoration	Geotechnical/Stability	Mapping	Charles F. Straley, PE	
Cassity Fork	C/P	3				Х					Х						Х			
Mulberry Fork Landslide	C/P	3	Х								Х						Х	·		
Beckley Subsidence	C/P	3		Χ					Χ		Х						Х			
Courtright Highwall	C/P	3	Χ								Х						Χ			

<sup>\*</sup> List whether project experience is corporate or personnel based or both

\*\* Use this area to provide specific sections or pages if needed for reference

\*\*\* List Primary Design personnel and their functional capacity for the projects listed

#### Introduction

GAI Consultants, Inc., (GAI) proposes to provide engineering services to the West Virginia Department of Environmental Protection, Office of Abandoned Mine Lands and Reclamation (WVDEP - AML). These services will result in the development of mapping, engineering drawings, contract specifications, and other contract documents as may be required for the letting of the construction project for the **Pendleton Creek Strip Phase II Design** project. The project includes design of drainage conveyances, re-grading of mine spoil to eliminate highwall, establishing of access, and re-vegetation of disturbed areas.

This Expression of Interest is formatted in a clear, concise manner with the briefest description as possible conveying our expertise and knowledge. All components of the proposal follow in narrative and highlighted sections and as outlined in the AML Consultant Confidential Qualification Questionnaire (CQQ).

The highlighted sections following are:

- Company Experience
- Subcontractors Discussion on:
  - Surveying and Mapping
  - Subsurface Investigation
  - Laboratory Services
- Design Engineering and Contract Document Preparation
- Qualifications of Personnel
- Corporate Specialized Experience and Demonstrated Experience
- Management Plan and Location of Facilities

GAI's Charleston, West Virginia office is exceptionally well qualified to provide the State with the above referenced services. GAI's Charleston and Bridgeport offices have a staff of **Four Professional Engineers**, **One Professional Surveyor**, and a team of geologists/hydrologists, environmental scientists, biologists, technicians, CADD operators, word processor operators, secretaries, and draftspersons. GAI's Charleston office has served the WVDEP on **previous** AML open-end and other contracts from 1986 to the present as well as several other pre-1986 AML projects. These **projects** include:

- Subsidence investigations and stabilization plans,
- Coal refuse pile reclamation,
- Coal refuse reprocessing evaluations,
- Stream Restoration,
- Acid mine drainage (AMD) evaluation and treatment,
- Landslide investigations and repair,
- Demolition plans,
- Mine portal reclamation,
- Burning coal refuse piles, coal seams and underground mines,
- Wetlands replacement and development,
- Environmental liability assessments,
- Water quality surveys and feasibility reports,
- Water supply system reviews, and



Water supply system designs.

GAI also provides engineering services to the mining industry including:

- Stream Restoration,
- Design of coal refuse disposal piles including impoundment structures,
- Hydrologic/hydraulic design of erosion and sediment control devices,
- Soil analysis and revegetation plans,
- Coal refuse reprocessing evaluations including mining and reclamation plans,
- Construction monitoring services,
- Design of excess overburden disposal fills, both conventional and durable rock fills,
- Detailed reclamation plans,
- Detailed subsurface/geotechnical investigations for foundation, subsidence, slope stability, and reserve analysis,
- Mine closure plans/post-reclamation land use,
- Permitting for deep and surface mine applications, NPDES, U.S. Army Corps of Engineers Section 404 permits, West Virginia Public Lands permits, air pollution control permits, etc.,
- Probable hydrologic consequences (PHC) statement preparation,
- Reclamation/environmental liability assessments in conjunction with property transfers, and
- Subsidence control plans.

As a result of this experience, GAI will provide the required expertise to complete reclamation projects in a timely, economical, and efficient manner and will not require any subconsultants to be utilized on this project. Our direct knowledge of the AML program guidelines and personnel will also benefit the State.

GAI will perform the work under this contract in our **Charleston and Bridgeport, West Virginia** offices.



## Company Experience

GAI Consultants, Inc. provides consulting services in geotechnical engineering, civil engineering, environmental engineering, mining-related design engineering, geology, hydrogeology, environmental science, economics, transportation systems and land-use planning, urban and site engineering, structural engineering, engineering mechanics, agronomy, anthropology and archaeology, and various related professional disciplines. The firm has experienced steady growth in both size and capabilities; and for the past seventeen years has been **rated among the top 500 engineering** and environmental firms in the nation by Engineering News Record (ENR).

GAI Consultants, Inc., is a full service civil, environmental and mining engineering firm headquartered in suburban Pittsburgh, Pennsylvania, with offices in Charleston and Bridgeport, West Virginia; Canton, Ohio; Richmond, Virginia, and several other offices. Established in 1958, GAI and its subsidiaries comprise an organization of over 900 engineers, scientists, and support personnel. With our in-house soils laboratories, surveying services and competent staff of professionals, GAI offers a comprehensive approach to engineering problems requiring a wide range of interdisciplinary skills. In the past 50+years, we have designed and monitored the construction of numerous facilities and have conducted thousands of related geotechnical and hydrological investigations, many of which involved reclamation of abandoned mine lands. By successfully completing so many reclamation projects, GAI has obtained "expertise" status on an international basis for many type projects. For example, GAI completed a very large investigation into delineating the extent of the world's largest mine fire in the country of India. GAI was selected for the country of India mine fire project based upon qualifications only.

GAI's Charleston, West Virginia office opened in 1985 and Bridgeport in 2014. Since opening, our West Virginia offices have experienced steady growth. Currently, the Charleston and Bridgeport offices have four registered professional engineers and other experienced disciplines on staff. Clients served by the Charleston and Bridgeport offices include mining and industrial companies; federal, state, and local governmental agencies; engineers and architects; and private developers.

GAI has successfully served the WVDEP on previous AML contracts from 1986 to the present. We propose to utilize most of the same Charleston and Pittsburgh staff. See attached CCQQ.

#### **Surveying and Mapping**

To provide cost efficient and timely services for this contract, surveying services will be conducted by GAI's in-house surveyors. GAI routinely performs the following types of surveys which are relevant to the work possibly associated with this project.

- Aerial mapping control surveys including horizontal and vertical control and reference monuments,
- Topographic and planimetric surveys,
- Construction surveys including work layout staking, establishment of baselines and cross sections, profiles, etc.,
- Construction quantity measurement surveys,
- Detailed as-built documentation surveys,
- Property surveys including both surface and mineral estates, and
- Oil and gas surveying.

GAI presently operates several survey crews. GAI has made a commitment to provide timely surveying services.

GAI's survey crew utilizes Total Stations and GPS surveying equipment. This is complimented by data collectors and Autocad workstations to generate plan views, profiles, cross sections and other engineering



drawings. These CAD-generated drawings can then be utilized by GAI's CAD-drafting/design department for design using Civil 3D.

All surveys conducted by GAI are completed under the supervision of a West Virginia licensed land surveyor. Surveying will also be performed under the general direction of a West Virginia registered professional engineer, the GAI project engineer and project manager. All surveys and mapping are completed to the standards as outlined by the National Map Standards, as well as other applicable quality standards to include AML specifications.

## **Subsurface Investigation**

Based upon the information provided in the Expression of Interest, GAI will use a subsurface investigation subcontractor. We have relationships with several drilling firms to provide an economical and available contractor to complete the project. Borrow area investigations will be conducted by GAI personnel, as has been the case in past projects.

## **Laboratory Services**

GAI has relationships with several laboratories to perform the required laboratory services.

They have the capability to analyze natural materials such as soil and rock, manufactured materials such as concrete and steel, and industrial waste materials. The soils and industrial waste analysis capabilities include classification tests, moisture content, grain size analysis, Atterberg limits, specific gravity, unit weight determinations, and chemical analyses. The characteristic test capabilities include relative density equipment for sample particle sizes to 3 inches in diameter; apparatus for constant- and falling-head permeability measurements in both horizontal and vertical directions, and for moisture-density relationships for both modified and standard densities. The compressibility of materials can be determined in a 2.5-inch diameter, one-dimensional consolidometer or a 2.5-inch diameter, one-dimensional Anteus consolidometer with back pressure and pore pressure capability. Also, volumetric consolidation can be determined isotropically or anisotropically. The strength parameters of soils and industrial/coal waste materials can be determined by unconfined compression, direct shear, or triaxial shear tests. The rock-testing capabilities include classification by visual inspections and petrographic analysis, unconfined compression, direct shear, and triaxial shear tests. GAI also maintains several nuclear densometer testing gauges to monitor field compaction.

Based upon the information provided in the Expression of Interest, GAI is not proposing the use of any other laboratory services.

## **Design Engineering and Contract Document Preparation**

GAI has extensive experience in design engineering and the preparation of contract documents for AML reclamation and related projects. GAI prides itself in development of **simple**, **yet innovative**, **cost-efficient designs** that are easily implemented in the field during construction. Our experience gained on various types of West Virginia AML projects during the past 25 plus years will ensure this quality engineering continues.

GAI has prepared **over 93** construction packages for WVDEP-AML since 1985. Other West Virginia AML projects completed by GAI did not result in the preparation of construction drawings such as water quality surveys and feasibility reports and landslide investigations where it was determined that the problems were not mining related. GAI is completely familiar with WVDEP's guidelines for preparing construction drawings, technical specifications, and supporting documents. We are able to draw on a large collection of typical construction details contained within our computer aided drafting (CAD) library



for the above types of AML projects. GAI also has various master specifications which we are able to draw from to create project specific specifications.

During the design engineering phase of our projects, GAI develops alternatives for the reclamation program and schedules meetings with WVDEP-AML to review options and select a mutually acceptable plan. We feel that this approach results in a more workable plan at an ultimately lower cost. We also perform a constructability review of each construction package by technical staff familiar with actual methods of construction. This review also expedites the overall reclamation plan.



## Qualifications of Personnel

GAI has a staff of over 900 technical support personnel. GAI's staff is particularly well suited to investigate problems associated with abandoned mine lands. We propose to utilize a staff of engineers (civil and mining), geologists, biologists, surveyors, and CADD operators to conduct the investigatory and design work backed by a group of management professionals.

Mr. Charles F. Straley, P.E., P.S. will serve as a Project Manager. Mr. Straley has managed and participated in the design and development of reclamation plans and feasibility studies for over **fifty (50)** abandoned mine land projects for the WVDEP, Abandoned Mine Lands and Reclamation Program. Mr. Straley has a complete understanding of WVDEP - AML guidelines, specifications, and project expectations. He has a good working relationship with many of the AML staff.

**Mr. Kenneth W. Kinder, P.E., CFM** will serve as a Project Engineer. Mr. Kinder has participated in the design and development of reclamation plans and feasibility studies for abandoned mine land projects for the WVDEP, Abandoned Mine Lands and Reclamation Program. Mr. Kinder has a complete understanding of WVDEP - AML guidelines, specifications, and project expectations.

**Mr. Matthew T. Tanner, P.E.** will serve as a Project Engineer. Mr. Tanner has participated in the design and development of reclamation plans and feasibility studies for **eight (8)** abandoned mine land projects for the WVDEP, Abandoned Mine Lands and Reclamation Program. Mr. Tanner has a complete understanding of WVDEP - AML guidelines, specifications, and project expectations.

**Mr. Shane A. Fisher, P.E.** will serve as a Project Engineer. Mr. Fisher is experienced in performing various site development, highway and environmental projects. He has experience in preparing various permitting document for various agencies. Mr. Fisher has a complete understanding of WVDEP guidelines, specifications, and project expectations.

**Mr. Jason T. Green** will serve as a Technical Specialist. Mr. Green has participated in the design and development of reclamation plans and feasibility studies for over **twenty (20)** abandoned mine land projects for the WVDEP, Abandoned Mine Lands and Reclamation Program. Mr. Green has a complete understanding of WVDEP - AML guidelines, specifications, and project expectations.

All have relevant direct experience with mine reclamation, grading/drainage, feasibility studies, water study and design, stream restoration, and preparation of construction documents.

A team of staff engineers, geologists/hydrologists, environmental scientists, biologists, technicians, CADD operators, word processor operators, secretaries, and draftspersons will provide the expertise and manpower to complete the project. For special needs we can call on planners, land use specialists, natural resource specialists, soil scientists, archaeologists, architectural historians, and structural and material engineers.



# Corporate Specialized Experience and Demonstrated Abilities

GAI has provided a wide variety of services to governmental agencies related to the reclamation of AML problems. GAI has served the WVDEP on open-end and other contracts from 1986 to the present. We have also completed numerous projects for the Office of Surface Mining, Reclamation and Enforcement (OSMRE) and AML programs in Pennsylvania, Ohio, Maryland, and Virginia.



## Management Plan & Location Of Facilities

## **Management Plan**

GAI's proposed project management plan is presented on Figure 1. The work will be performed in **GAI's Charleston and Bridgeport, West Virginia Offices** which will allow ready access to the project area. Assistance, if and when needed will be provided by staff located in the Pittsburgh, Pennsylvania office of GAI. GAI's Charleston and Bridgeport locations are also convenient with respect to the WVDEP's offices.

GAI's professional, technical and support staff have extensive experience on AML and related design projects and are extremely well qualified to serve the WVDEP on this contract. GAI stands ready to commit the personnel and resources required to complete the project in a timely, technically sound and cost efficient manner.

Project Management will be provided by Mr. Charles F. Straley, P.E., P.S. as shown in Figure 1. Mr. Straley will be responsible for the day to day management and performance of the project. He will review the work directive and prepare the scope of work and cost proposal. A written proposal including a detailed cost estimate (man-hours and expenses associated with the project) will then be prepared and submitted to the WVDEP for their review. Upon WVDEP's approval of the proposal, the Project Manager will arrange for the start of the work. Included will be project staffing, arrangement and detailing of the scope of services to be provided by GAI, and review of project budget and schedule. The Project Manager will generally supervise the work in progress and review work products at intermediate points and finally prior to submittal to the WVDEP and will be responsible for maintaining liaison with the WVDEP Project Manager including project status reports, as required.

QA/QC services of deliverables will be performed by Mr. Robert J. Turka, P.G. He will use his 30+ years of experience to provide quality deliverables.

Day-to-day project activities will be performed under the direction of the Project Manager by one of the **Project Engineers (Messrs. Kenneth W. Kinder, P.E., CFM, Matthew T. Tanner, P.E., and Shane A. Fisher, P.E.)** as shown in Figure 1. They will be responsible for guidance of the GAI staff. Their main activities will include development of detailed step-by-step project work plans to ensure the project activities are completed on-budget and on-time, review of the work products at intermediate points and at project completion, providing guidance and direction to project staff, as well as engineering and design work.

GAI's large experienced staff permits us to respond quickly, provides flexibility, and permits high level input to the project's staff from in-house experts. However, our method of staffing projects, as evidenced by our performance on prior projects for WVDEP-AML, is to assign a small team with total responsibility for completion of the work to the client's satisfaction and budget. Where necessary the team can draw on the expertise available within GAI's large staff.



## **Project Budget Control**

The Project Manager will be responsible for monitoring the project budget. GAI's staff submits time sheets on a weekly basis. All charges including labor hours and other project expenses to a particular project are compiled in our data center and are distributed to the Project Manager by Wednesday of the following week. In this manner, we can keep close track of our project costs.

#### **Schedule Control**

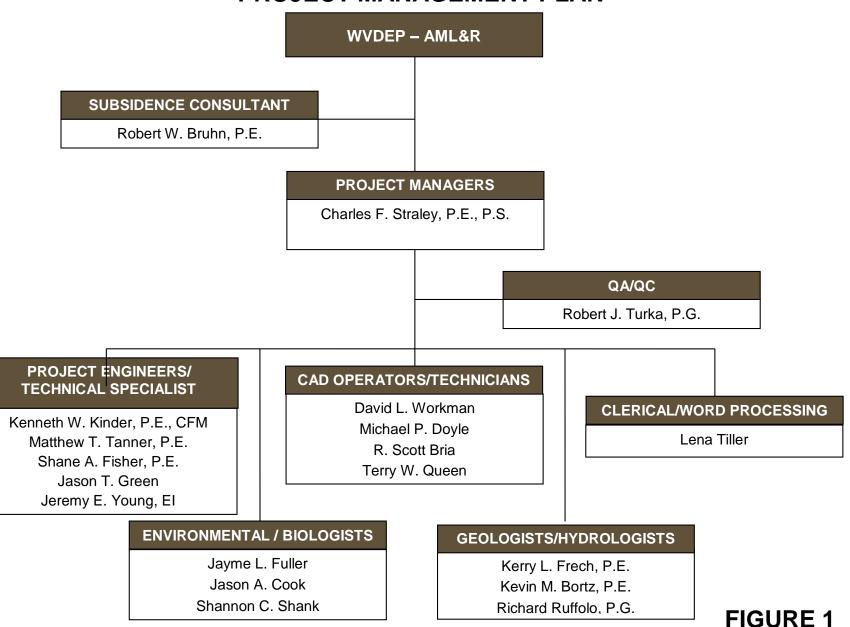
Direct responsibility for schedule control lies with the Project Manager. Initially, the Project Manager will review the work directive schedule requirements to see if they can be complied with given the anticipated scope of work. As the project progresses, the Project Manager will monitor progress and compare it with the established schedule on a weekly basis. In this manner, the Project Manager can make staff adjustments to maintain the project schedule. If circumstances develop that make it impossible to maintain the project schedule, the Project Manager will contact the WVDEP Project Manager to develop a mutually acceptable adjustment to the schedule.

### **Location of Facilities**

GAI proposes to complete work under this contract in our **Charleston and Bridgeport, West Virginia offices**. We feel that our close proximity to the WVDEP's offices and the project area will allow the project to be completed in a timely, efficient manner.



# PROJECT MANAGEMENT PLAN





# ABANDONED MINE LAND PROJECTS WEST VIRGINIA DIVISION OF ENVIRONMENTAL PROTECTION

Project No.: E131074.00

Title: Mingo County PSD Feasibility Study (ID#405)

Location: Mingo County, West Virginia

Tasks: The scope of work included interviewing local residents and government officials;

collecting and analyzing of the previous water system' supplies; researching water quality records; designing and costing remedial measures; and summarizing the findings in a

report

Project No.: E130389.00
Title: Amigo Portals

Location: Raleigh County, West Virginia

Tasks: The scope of work involved providing closure of 19 mine portals with bat gates or mine

seals, covering exposed refuse, providing stream realignment and streambank protection,

and providing proper drainage control measures. We also prepared and obtained a Stormwater NPDES Permit and COE 404 permit.

Project No.: E130298.00

Title: Larry Frederick Highwall & Refuse

Location: Harrison County, West Virginia

Tasks: The scope of work involved providing closure of 3 mine portals mine seals, regrading and

reseeding an exposed refuse, revegetation of a highwall bench, and providing proper drainage control measures. We also prepared and obtained a Stormwater NPDES

Permit.

Project No.: E130024.00

Title: Oldfield Branch (Hall) Drainage Location: Mingo County, West Virginia

Tasks: The scope of work involved providing mine seals or bat gates for four mine entries,

landslide mitigation with a retaining wall, and providing proper drainage control measures.

We also prepared and obtained a Stormwater NPDES Permit and COE 404 permit.

Project No.: E121133.00

Title: Eastern Wyoming County PSD Feasibility Study (ID#401)

Location: Wyoming County, West Virginia

Tasks: The scope of work included interviewing local residents and government officials;

collecting and analyzing surface and private water supply samples; researching water quality records; designing and costing remedial measures; calculating the percentage of wells that had been degraded by mining activity; and summarizing the findings in a report.



Project No.: E120015.00

Title: Raleigh County PSD Feasibility Study (ID#397)

Location: Raleigh County, West Virginia

Tasks: The scope of work included interviewing local residents and government officials;

collecting and analyzing surface and private water supply samples; researching water quality records; designing and costing remedial measures; calculating the percentage of wells that had been degraded by mining activity; and summarizing the findings in a report.

Project No.: E111210.00

Title: Wheatley Branch (Luthy) Portals Location: Logan County. West Virginia

Tasks: The scope of work involved several locations of abandoned trash piles, access road

construction, twenty-nine (29) mine seals and providing proper drainage control

measures. We also prepared and obtained a Stormwater NPDES Permit, WVDOH MM-

109 permits and a non-reporting nationwide COE 404 permit.

Project No.: E110258.00

Title: Webster County Commission Diana Area Feasibility Study (ID#383)

Location: Webster County, West Virginia

Tasks: The scope of work included interviewing local residents and government officials;

collecting and analyzing surface and private water supply samples; researching water quality records; designing and costing remedial measures; calculating the percentage of wells that had been degraded by mining activity; and summarizing the findings in a report.

Project No.: E101392.01

Title: Cherokee Complex

Location: McDowell County, West Virginia

Tasks: The scope of work involved providing regrading and soil covering of the refuse pile,

providing natural stream restoration and streambank protection, structure demolition, and

providing proper drainage control measures. We also prepared and obtained a

Stormwater NPDES Permit and COE 404 permit.

Project No.: E100722.00
Title: Laurel Point Strip

Location: Monongalia County, West Virginia

Tasks: The project consisted of 2 sites. The scope of work involved regrading and soil covering

refuse pile, constructing access roads, providing streambank stabilization, sealing the mine portal(s), backfilling highwalls, landslide reclamation, providing proper drainage control measures and revegetating the areas. Construction plans and technical

specifications were developed. We also prepared and obtained a Stormwater NPDES

Permit and WVDOH permits.



Project No.: E100423.00

Title: Reynoldsville Refuse

Location: Harrison County, West Virginia

Tasks: The project consisted of 11 sites. The scope of work involved providing regrading and soil

covering refuse piles, construct access roads, provide streambank stabilization, sealing mine portal(s), bat gates, demolition of mining structures, filling of vertical shafts, regrade sink hole areas, provide proper drainage control measures, and revegetate the areas. Construction plans and technical specifications were developed. We also prepared and

obtained a Stormwater NPDES Permit and WVDOH permits.

Project No.: E100281.00

Title: Earling Refuse Pile

Location: Logan County, West Virginia

Tasks: The scope of work included regarding the refuse pile, provide streambank stabilization,

stream restoration, seal the mine portal(s), bat gates, and provide proper drainage control measures. Construction plans and technical specifications were developed. We also

prepared and obtained a Stormwater NPDES Permit.

Project No.: E100291.00

Title: Erbacon CR9 Webster County WL Feasibility Study (ID#376)

Location: Webster County, West Virginia

Tasks: The scope of work included interviewing local residents and government officials;

collecting and analyzing surface and private water supply samples; researching water quality records; designing and costing remedial measures; calculating the percentage of wells that had been degraded by mining activity; and summarizing the findings in a report.

Project No.: E091306.01

Title: Kanawha Rambling Hills Water Study

Location: Kanawha County, West Virginia

Tasks: The scope of work included interviewing local residents and government officials;

collecting and analyzing surface and private water supply samples; researching water quality records; designing and costing remedial measures; calculating the percentage of wells that had been degraded by mining activity; and summarizing the findings in a report.

Project No.: E091306.02

Title: Davis Creek Water Study
Location: Kanawha County, West Virginia

Tasks: The scope of work included interviewing local residents and government officials;

collecting and analyzing surface and private water supply samples; researching water quality records; designing and costing remedial measures; calculating the percentage of wells that had been degraded by mining activity; and summarizing the findings in a report.



Project No.: E091306.03

Title: Coalburg Water Study

Location: Kanawha County, West Virginia

Tasks: The scope of work included interviewing local residents and government officials;

collecting and analyzing surface and private water supply samples; researching water quality records; designing and costing remedial measures; calculating the percentage of wells that had been degraded by mining activity; and summarizing the findings in a report.

Project No.: E091306.04

Title: Wallace 353 Water Study

Location: Harrison and Wetzel Counties, West Virginia

Tasks: The scope of work included interviewing local residents and government officials;

collecting and analyzing surface and private water supply samples; researching water quality records; designing and costing remedial measures; calculating the percentage of wells that had been degraded by mining activity; and summarizing the findings in a report.

Project No.: E091306.05

Title: Wallace 354 Water Study
Location: Harrison County, West Virginia

Tasks: The scope of work included interviewing local residents and government officials;

collecting and analyzing surface and private water supply samples; researching water quality records; designing and costing remedial measures; calculating the percentage of wells that had been degraded by mining activity; and summarizing the findings in a report.

Project No.: E091252.00

Title: Greystone Mine Drainage Location: County, West Virginia

Tasks: The scope of work involves providing seals for the collapsed portals, backfilling the

highwalls, reclamation of the refuse pile, and providing proper controlled drainage including natural stream design. Construction plans and technical specifications were

developed.

Project No.: E08194.00

Title: Route 60 Drainage

Location: Favette County, West Virginia

Tasks: The scope of work involves providing seals for the collapsed portals, design of controlled

drainage, and design of a pneumatic concrete wall for a rock highwall. Construction plans

and technical specifications were developed.

Project No.: E081338.00

Title: Lynch Run Highwall #6
Location: Gilmer County, West Virginia

Tasks: The scope of work involves providing seals for the collapsed portals, backfilling the

highwalls, reclamation of the refuse pile, and providing proper controlled drainage including natural stream design. Construction plans and technical specifications were

developed.



Project No.: E081094.00

Title: Mallory Refuse Pile

Location: Logan County, West Virginia

Tasks: The scope of work involves regarding the refuse pile, sealing the mine portal(s), and

design of drainage control measures. Construction plans and technical specifications

were developed.

Project No.: E080494.00

Title: **Duck Creek (Jenkins) Landslide**Location: Harrison County, West Virginia

Tasks: The scope of work involves the design of stabilization measures for the slide and design

of seepage and stormwater drainage controls. Construction plans and technical

specifications were developed.

Project No.: E080354.02

Title: Wolfpen (McBurney) Landslide Location: Kanawha County, West Virginia

Tasks: The scope of work involves stabilizing a slope, providing seals for collapsed portals, and

providing controlled drainage. Construction plans and technical specifications were

developed.

Project No.: E08054.01

Title: Heizer Creek (Lett-Zitselberger) Drainage

Location: Putnam County, West Virginia

Tasks: The scope of work involves stabilizing a slope, providing seals for collapsed portals, and

providing controlled drainage. Construction plans and technical specifications were

developed.

Project No.: E070607.00

Title: Hominy Creek Area Waterline Extension Feasibility Study

Location: Nicholas County, West Virginia

Tasks: The scope of work included interviewing local residents and government officials:

collecting and analyzing surface and private water supply samples; researching water quality records; designing and costing remedial measures; calculating the percentage of wells that had been degraded by mining activity; and summarizing the findings in a report.

Project No.: E060330.10

Title: Logan (Marcum) Drainage Emergency Project

Location: Logan County, West Virginia

Tasks: The scope of work involves emergency evaluation and investigation to develop a method

to collect and discharge the seepage from the coal seam and conveyance to a

downstream drainage system. Construction plans and specifications were developed.



Project No.: E060185.10

Title: Bud/Alpoca Waterline Extension Feasibility Study

Location: Wyoming County, West Virginia

Tasks: The scope of work included interviewing local residents and government officials;

collecting and analyzing surface and private water supply samples; researching water quality records; designing and costing remedial measures; calculating the percentage of wells that had been degraded by mining activity; and summarizing the findings in a report.

Project No.: E060184.10

Title: Nuriva/Maben Waterline Extension Feasibility Study

Location: Wyoming County, West Virginia

Tasks: The scope of work included interviewing local residents and government officials;

collecting and analyzing surface and private water supply samples; researching water quality records; designing and costing remedial measures; calculating the percentage of wells that had been degraded by mining activity; and summarizing the findings in a report.

Project No.: E060183.10

Title: Herndon Heights Waterline Extension Feasibility Study

Location: Wyoming County, West Virginia

Tasks: The scope of work included interviewing local residents and government officials:

collecting and analyzing surface and private water supply samples; researching water quality records; designing and costing remedial measures; calculating the percentage of wells that had been degraded by mining activity; and summarizing the findings in a report.

Project No.: E050470.10

Title: Handley/Upper Creek Drainage Project

Location: Kanawha County, West Virginia

Tasks: The reclamation plan included dewatering the underground impoundment(s) and creating

diversion ditches to redirect the drainage around structures to the nearby stream. Regrading the areas behind the retaining wall, revegetating, and providing proper

drainage for all disturbed areas is also included in the plan.

Project No.: E050287.10

Title: Latrobe (Gibson) Landslide Emergency Project

Location: Logan County, West Virginia

Tasks: The scope of work involved emergency evaluation and investigation to develop

alternatives to reduce slopes, eliminate instability, and provide for controlled drainage. Once an alternative was selected, construction plans and specifications were developed.

Project No.: E050212.10

Title: Ven's Run Maintenance Project Location: Harrison, County, West Virginia

Tasks: The scope of work involves stabilizing the slopes and provide for controlled drainage. It is

GAI's initial approach to the abatement of the landslide is to provide a proposed reclamation plan that will grade the slide in place as much as practical and not conduct a total removal of

material.



Project No.: E050126.10

Title: War Waterline Extension Feasibility Study

Location: McDowell County, West Virginia

Tasks: The scope of work included interviewing local residents and government officials;

collecting and analyzing surface and private water supply samples; researching water quality records; designing and costing remedial measures; calculating the percentage of wells that had been degraded by mining activity; and summarizing the findings in a report.

Project No.: E050123.10

Title: Clark's Gap Waterline Extension Feasibility Study

Location: Mercer and Wyoming Counties, West Virginia

Tasks: The scope of work included interviewing local residents and government officials;

collecting and analyzing surface and private water supply samples; researching water quality records; designing and costing remedial measures; calculating the percentage of wells that had been degraded by mining activity; and summarizing the findings in a report.

Project No.: 2004-134-10

Title: War (Dash) Impoundment
Location: McDowell County, West Virginia

Tasks: The scope of work included providing aerial mapping and ground survey for verification of

two sites consisting of a small impoundment, several mine portals, and coal refuse disposal. In addition, stability analyses were performed on various scenarios for the

elimination of the impoundment including subsurface investigation.

Project No.: 2003-485-10

Title: Whites Run Highwall and Portal Location: Randolph County, West Virginia

Tasks: The scope of work consist of preparing construction documents for the reclamation of

6,000 linear feet of highwall, three deep mine portals, a coal refuse spoil area, and treatment of acid mine drainage (AMD). The treatment of the AMD will utilize passive treatment techniques. The project also includes re-establishment of a stream by natural

stream techniques.

Project No.: 2003-439-10 Title: **Helen Portals** 

Location: Raleigh County, West Virginia

Tasks: The scope of work included the preparation of construction documents for four sites,

consisting of abandoned mine portals, unstable refuse piles, small impoundment, and demolition of a mining related structure. The project also included re-establishing a

stream by natural stream techniques.



Project No.: 2003-174-10

Title: Ned's Branch Impoundment (Phase II)

Location: Mingo County, West Virginia

Tasks: The scope of work included this preparation of construction documents for reclamation of

the failed impoundment. The scope of work included regrading of refuse, eliminating impoundment capability, sealing of mine portals, stream restoration, highway relocation

and construction management services for the above activities.

Project No: 2003-154-10

Title: Bearwallow Branch Refuse Pile Location: McDowell County, West Virginia

Tasks: The scope of work included the preparation of construction documents for reclamation of

seven sites. The various sites consist of unstable refuse piles, abandoned mine portals,

small impoundments, and miscellaneous structures.

Project No.: 2002-282-10

Title: Community of Preston - State Route 72 Waterline

Location: Preston County, West Virginia

Tasks: The scope of work included the preparation of construction documents for a water

transmission line. The total length of waterline is approximately 1.1 miles.

Project No.: 2002-144-10

Title: Anchor Road Waterpumping, Storage and Distribution Feasibility Study

Location: Logan County, West Virginia

Tasks: The scope of work included interviewing local residents and government officials;

collecting and analyzing surface and private water supply samples; researching water quality records; designing and costing remedial measures; calculating the percentage of wells that had been degraded by mining activity; and summarizing the findings in a report.

Project No.: 2002-143-10

Title: Standard, Paint Creek, Collinsdale Waterline Extension Feasibility Study

Location: Kanawha County, West Virginia

Tasks: The scope of work included interviewing local residents and government officials;

collecting and analyzing surface and private water supply samples; researching water quality records; designing and costing remedial measures; calculating the percentage of wells that had been degraded by mining activity; and summarizing the findings in a report.

Project No.: 2002-138-10

Title: McAlpin Eroding Dump - Phase II
Location: Raleigh County, West Virginia

Tasks: The scope of work included the preparation of construction documents for eleven sites.

The sites consisted of ten coal refuse piles (one of which is burning), numerous mine openings (both collapsed and open), old mine buildings, possible AMD, and various mine

related debris.



Project No.: 2001-489-10

Title: McAlpin Eroding Dump - Phase I Location: Raleigh County, West Virginia

Tasks: The scope of work included the preparation of construction documents for six sites. The

sites consisted of six coal refuse piles, numerous mine openings (both collapsed and

open), old mine buildings, possible AMD, and various mine related debris.

Project No.: 96-554-27

Title: Kingwood 52/6 Water Supply Extension

Location: Preston County, West Virginia

Tasks: The scope of work included the preparation of construction documents for a water

transmission line. Included in the distribution system are a 96,000 gallon water storage and a booster pump station. The total length of waterline is approximately 13 miles.

Project No.: 96-554-26

Title: Micajah Ridge - Herndon Heights/Itman Waterline Extension Feasibility Study

Location: Wyoming County, West Virginia

Tasks: The scope of work included interviewing local residents and government officials;

collecting and analyzing surface and private water supply samples; researching water quality records; designing and costing remedial measures; calculating the percentage of wells that had been degraded by mining activity; and summarizing the findings in a report.

Project No.: 96-554-25

Title: Water Feasibility Study, Glen Rogers Study Area

Location: Wyoming County, West Virginia

Tasks: Work included interviewing local residents and government officials; collecting and

analyzing surface and private water supply samples; researching water quality records; designing and costing remedial measures; calculating the percentage of wells that had been degraded by mining activity; and suppositions the investigation in a report

been degraded by mining activity; and summarizing the investigation in a report.

Project No.: 96-554-24

Title: Rt. 20 / Gould Community Waterline Extension Feasibility Study

Location: Upshur County, West Virginia

Tasks: The scope of work included interviewing local residents and government officials;

collecting and analyzing surface and private water supply samples; researching water quality records; designing and costing remedial measures; calculating the percentage of wells that had been degraded by mining activity; and summarizing the findings in a report.

Project No.: 96-554-23

Title: Water Feasibility Study, Elkins/Buckhannon Study Area

Location: Upshur County, West Virginia

Tasks: Work included interviewing local residents and government officials; collecting and

analyzing surface and private water supply samples; researching water quality records; designing and costing remedial measures; calculating the percentage of wells that had

been degraded by mining activity; and summarizing the investigation in a report.



Title: Laurel Creek Subdivision Subsidence

Location: Raleigh County, West Virginia

Tasks: Preparation of construction documents for the Laurel Creek Subdivision Subsidence

project in Beckley, West Virginia. Project involved subsurface investigation (including borehole camera work); sampling of mine water; injection plan layout for grouting under

over 40 residences; surface water drainage structure, preparation of technical

specifications, drawings, and engineer's cost estimate; and participation in pre-bid and

pre-construction meetings.

Project No.: 96-554-21

Title: Superior (PocaLand) Complex Location: McDowell County, West Virginia

Tasks: The assessment included a site reconnaissance, asbestos observations and sample

analysis, lead-based paint observations and analysis, and limited surficial soil sample analysis. The assessment was concluded in a report to aid in evaluating the existing subsurface soil quality in the area to better understand the costs involved during

reclamation efforts.

Project No.: 96-554-20

Title: Washington Heights to Jeffrey Waterline Extension

Location: Boone County, West Virginia

Tasks: The project involved a technical review plans and specifications presented by the

WVAWC as part of the Boone County Public Service District: Regional Water Supply System. The plans included a total of seven contracts. The scope of work was to identify areas of the contracts that were within project limits set by a Phase II Water Feasibility Study conducted for the WVDEP and to determine the amount of the contract costs that were the responsibility of the WVDEP. Included were field reconnaissance, review of

plans, hydraulic calculations, and cost estimating.

Project No.: 96-554-19

Title: Water Feasibility Study, Gaymont, Edmond, and Winona Study Area

Location: Favette County, West Virginia

Tasks: Work included interviewing local residents and government officials; collecting and

analyzing surface and private water supply samples; researching water quality records; designing and costing remedial measures; calculating the percentage of wells that had

been degraded by mining activity; and summarizing the investigation in a report.

Project No.: 96-554-17

Title: Water Feasibility Study, Hominy Creek Study Area

Location: Nicholas County, West Virginia

Tasks: Work included interviewing local residents and government officials; collecting and

analyzing surface and private water supply samples; researching water quality records; designing and costing remedial measures; calculating the percentage of wells that had

been degraded by mining activity; and summarizing the investigation in a report.



Title: Elk Creek / Verner Waterline Extension Feasibility Study

Location: Logan County, West Virginia

Tasks: The scope of work included interviewing local residents and government officials;

collecting and analyzing surface and private water supply samples; researching water quality records; designing and costing remedial measures; calculating the percentage of wells that had been degraded by mining activity; and summarizing the findings in a report.

Project No.: 96-554-15

Title: Orlando Mining Facility
Location: Gilmer County, West Virginia

Tasks: The scope of work included preparation of a report identifying the results from an

investigation/evaluation of the facilities and equipment at the site. The investigation included determining the value, usefulness and/or condition of the facilities and

equipment.

Project No.: 96-554-14

Title: Scotch Hill / Miller Hill Water Supply Extension

Location: Preston County, West Virginia

Tasks: The scope of work included the preparation of construction documents for a water

transmission line beginning at the existing hydropneumatic booster station. Included in the distribution system is 96,000 gallon water storage. The total length of waterline is

approximately 7.5 miles.

Project No.: 96-554-13

Title: Camp Run AMD

Location: Barbour County, West Virginia

Tasks: The scope of work included the preparation of construction documents for two sites. The

sites consisted of ten to fifteen mine portals and mine drainage seep locations, one pond (to be drained), concrete tramway abutments (and debris), coal refuse, and various areas

of saturated soil from mine drainage (one of which is sliding).

Project No.: 96-554-12

Title: Mahan Tipple and Refuse Maintenance

Location: Favette County, West Virginia

Tasks: The scope of work included the preparation of construction documents for the repair of a

sliding reclaimed coal refuse pile. The project consisted of installing a rock toe buttress

and drainage channels



Title: **Johnsons Knob** 

Location: Fayette County, West Virginia

Tasks: The scope of work included the preparation of construction documents for four sites. The

sites consisted of five coal refuse piles totaling approximately twenty acres, numerous mine openings (consisting of auger hole and portals, both collapsed and open), six old mine buildings, possible AMD, and various mine related debris (including two old

conveyors and a collapsed tipple).

Project No.: 96-554-10
Title: Carolina Refuse

Location: Marion County, West Virginia

Tasks: The project consisted of two sites. The sites consisted of a refuse pile totaling

approximately three acres, various non-mine related debris, and two concrete mine shafts

with some various debris.

Project No.: 96-554-09

Title: Omega Mine Complex Project
Location: Monongalia County, West Virginia

Tasks: The project involved writing a final report to the Electric Power Research Institute to

include a comparison of the pre- and post-injection water quality data, the results of a post-construction benthic survey, and the results of an analysis of data from injection

operations.

Project No.: 96-554-08

Title: Omega Mine Complex Completion
Location: Monongalia County, West Virginia

Tasks: The scope of work included the preparation of construction documents for a booster

station upgrade as part of the Omega Mine Complex project. Hydraulic analyses were performed, new pumps were selected, and a demonstration was made that the new pumps had higher efficiencies than the old pumps. Construction documents for the

booster station upgrade and pressure reducing assembly were prepared.

Project No.: 96-554-06

Title: **Hutchinson Subsidence** Location: Fairmont, West Virginia

Tasks: Preparation of construction documents for the Hutchinson Subsidence project in Fairmont,

West Virginia. Project involved subsurface investigation (including borehole camera work); sampling of mine water; injection plan layout for grouting under three residences; preparation of technical specifications, drawings, and engineer's cost estimate; and

participation in pre-bid and pre-construction meetings.



Title: Fairmont (Grandstaff) Subsidence

Location: Fairmont, West Virginia

Tasks: Evaluation of potential subsidence effects for the Grandstaff Subsidence project in

Fairmont, West Virginia. Project involved subsurface investigation (including borehole camera work); sampling of mine water; and preparation of a report describing the findings

of the above investigations.

Project No.: 96-554-04

Title: City of Summersville (Rt. 39)
Location: Nicholas County, West Virginia

Tasks: The project included the review of another consultants water feasibility study report and

determination if the findings of the report were accurate.

Project No.: 96-554-03

Title: Reynoldsville, Wallace, and Clarksburg Water Supply Extension Project

Location: Harrison County, West Virginia

Tasks: The project included a feasibility/rate analysis, design of 9,400 feet of 8-inch water line,

33,000 feet of 6-inch water line, 12,200 feet of 2-inch water line, a 96,000 gallon (nominal) water storage tank, and other appurtenances, selection, surveying, and geotechnical investigation of a water storage tank site, and preparation of construction documents,

regulatory permit applications, and an engineer's report.

Project No.: 96-554-02

Title: Mill Creek Regional Water Supply Extension Project

Location: Logan County, West Virginia

Tasks: Preparation of construction documents for the construction of water transmission lines, a

water distribution system, two water storage tanks, a booster station, two hydropneumatic tanks, and a water treatment plant. The total length of water line to be constructed was

approximately 34 miles.

Project No.: 96-554-01

Title: Majesty Mine Complex

Location: Barbour County, West Virginia

Tasks: Preparation of construction documents for the reclamation of the Majesty Mine Complex.

The Majesty Mine Complex was an abandoned mine site which included old mine structures, open mine portals, unreclaimed refuse piles and an extensive highwall,

existing wetlands and ponds, and numerous seeps producing acid mine drainage (AMD).



Project No.: 93-198-25

Title: Phase II Water Feasibility Study, Washington Heights to Jeffrey Study Area

Location: Boone County, West Virginia

Tasks: Phase II water feasibility study for private water supplies in the Washington Heights to

Jeffrey Study Area in Boone County, West Virginia. Work included interviewing local residents and government officials; collecting and analyzing surface and private water supply samples; researching water quality records; designing and costing remedial measures; calculating the percentage of wells that had been degraded by mining activity; and summarizing the findings in a report. Work was completed on a "fast track" schedule.

Project No.: 93-198-24

Title: Evaluation of Construction Documents, Gauley River Water Line Extension

Location: Fayette and Nicholas Counties, West Virginia

Tasks: Evaluation of construction documents for the Gauley River Water Line Extension, to be

funded by AML. Evaluation included a review of technical specifications and drawings; evaluation of hydraulics; completion of letter summarizing the evaluation; and meetings to

discuss the evaluation.

Project No.: 93-198-23

Title: Evaluation of Construction Documents, Heizer/Manila Creek

**Water Line Extension** 

Location: Putnam County, West Virginia

Tasks: Evaluation of construction documents for the Heizer/Manila Creek Water Line Extension,

to be funded by AML. Evaluation included a review of technical specifications and drawings; evaluation of hydraulics; completion of letter summarizing the evaluation; and

meetings to discuss the evaluation.

Project No.: 93-198-22

Tasks:

Title: Owings Mine Complex

Location: Harrison County, West Virginia

(1) Evaluation of water quality and potential passive AMD treatment system design at the Owings Mine Complex Site. Project included identification of monitoring points (streams and AMD discharges); sampling and analysis of monitoring points for a 3month period; preparation of a report summarizing the findings; and conceptual design of passive AMD treatment system including costs.

(2) Preparation of construction documents including subsurface investigation; surveying; refuse processing evaluation; grading and drainage design for four refuse piles and various other refuse areas; design of seals for eighteen mine portals; and preparation of technical specifications, drawings, and engineer's cost estimate.



Project No.: 93-198-21

Title: Omega Mine Complex

Location: Monongalia County, West Virginia

Tasks: Preparation of construction documents for the Omega Mine Complex project in

Monongalia County, West Virginia. The project involved the injection of coal combustion byproduct grouts into mine workings to help alleviate the generation of AMD. Work included subsurface investigation; surveying; grout mix evaluation; acid-base accounting analysis of overburden and coal; and preparation of drawings, technical specifications and

engineer's cost estimate.

Project No.: 93-198-20

Title: Mill Creek - Isom Community
Location: Logan County, West Virginia

Tasks: Design of water system to service approximately 800 residents of the Mill Creek-Isom

Community in Logan County, West Virginia. Work included sizing of water treatment plant, 4 water tanks, 4 booster stations, 1 pressure reducing valve, and approximately 23 miles of water line. Construction cost was estimated at approximately \$5,500,000.

Project No.: 93-198-19

Title: Phase II Water Feasibility Study, Weaver-Junior Study Area

Location: Randolph and Upshur Counties, West Virginia

Tasks: Phase II water feasibility study for private water supplies in the Weaver-Junior Study Area

in Randolph and Upshur Counties, West Virginia. Work included interviewing local residents and government officials; collecting and analyzing surface and private water supply samples; researching water quality records; designing and costing remedial measures; calculating the percentage of wells that had been degraded by mining activity;

and summarizing the investigation in a report.

Project No.: 93-198-18

Title: Phase II Water Feasibility Study, Reynoldsville, Wallace, and

Clarksburg Study Area

Location: Harrison County, West Virginia

Tasks: Phase II water feasibility study for private water supplies in the Reynoldsville, Wallace,

and Clarksburg Study Area in Harrison County, West Virginia. Work included interviewing local residents and government officials; collecting and analyzing surface and private water supply samples; researching water quality records; designing and costing remedial measures; calculating the percentage of wells that had been degraded by mining activity;

and summarizing the investigation in a report.



Project No.: 93-198-17

Title: Mainella Subsidence

Location: Marion County, West Virginia

Tasks: Preparation of construction documents for the Mainella Subsidence project in Fairmont,

West Virginia. Project involved subsurface investigation (including borehole camera work); sampling of mine water; injection plan layout for grouting under three residences; preparation of technical specifications, drawings, and engineer's cost estimate; and participation in pre-bid and pre-construction meetings. Approximately 15 injection holes

were proposed at an estimated construction cost of approximately \$138,000.

Project No.: 93-198-15

Title: Glen Morgan Subsidence
Location: Raleigh County, West Virginia

Tasks: Preparation of construction documents for the Glen Morgan Subsidence project near

Beckley, West Virginia. Project included subsurface investigation (including borehole camera work); base mapping development; sampling of mine water; injection plan layout for grouting under one residence; preparation of technical specifications, drawings, and engineer's cost estimate; and participation in pre-bid and pre-construction meetings.

Estimated construction cost was approximately \$164,000.

Project No.: 93-198-14
Title: **Harris AMD** 

Location: Harrison County, West Virginia

Tasks: Preparation of construction documents for the Harris AMD site in Harrison County, West

Virginia. Project included subsurface investigation; surveying; sampling of mine discharges; design of channels, wet seals, and drain pipes; preparation of technical specifications, drawings and engineer's cost estimate; and participation in pre-bid and pre-

construction meetings. Bid construction cost was approximately \$65,000.

Project No.: 93-198-13

Title: Lefthand Fork (See) Burning Refuse

Location: Logan County, West Virginia

Tasks: Preparation of construction documents for Lefthand Fork (See) Burning Refuse project.

Project included subsurface investigation including temperature probe readings;

surveying; refuse processing evaluation; grading and drainage design for regrading of refuse pile; delineation of burning refuse areas; design of excess material disposal site; completion of IBR for relocating existing bonded haul road; preparation of technical specifications, drawings, and engineer's cost estimate; and participation in pre-bid and

pre-construction meetings. Bid construction cost was approximately \$940,000.

Project No.: 93-198-12

Title: Madison Street/Fairview Route 218 Portals

Location: Marion County, West Virginia

Tasks: Work performed on this project was an extension of activities as described on Project No.

88-460-21.



Project No.: 93-198-11

Title: Summerlee Refuse - Post Construction Water Quality

Location: Fayette County, West Virginia

Tasks: Water sample collection, analysis, and evaluation at the reclaimed Summerlee Refuse

site. Findings were summarized in a report.

Project No.: 93-198-10

Title: Cow Creek - Sarah Ann Water Supply Extension Project

Location: Logan County, West Virginia

Tasks: Preparation of construction documents for the Cow Creek - Sarah Ann Water Supply

Extension project in Logan County, West Virginia. Project included subsurface investigation; design of three water tanks, three booster stations, one master meter assembly, and approximately 19 miles of waterline; preparation of technical specifications, drawings, and engineer's cost estimate; and participation in pre-bid and pre-construction

meetings. Bid construction cost was approximately \$4,800,000.

Project No.: 93-198-09

Title: Godby Branch Water Supply Extension

Location: Logan County, West Virginia

Tasks: Preparation of construction documents for the Godby Branch Water Supply Extension

project. Project included subsurface investigation; surveying; design of water tank, booster station, and approximately 2.5 miles of water line; preparation of technical specifications, drawings, and engineer's cost estimate; and participation in pre-bid and

pre-construction meetings. Bid construction cost was approximately \$680,000.

Project No.: 93-198-08

Title: Phase II Water Feasibility Study, New Haven Study Area

Location: Fayette County, West Virginia

Tasks: Phase II water feasibility study for private water supplies in the New Haven Study Area in

Fayette County, West Virginia. Work included interviewing local residents and

government officials; collecting and analyzing surface and private water supply samples; researching water quality records; designing and costing remedial measures; calculating the percentage of wells that had been degraded by mining activity; and summarizing the findings in a report. Conceptual design of water system included sizing a water treatment

plant, 1 booster station, 5 water tanks, and approximately 87 miles of water line.

Estimated construction cost was approximately \$13,800,000.

Project No.: 93-198-07

Title: Phase II Water Feasibility Study, Gauley River Study Area

Location: Fayette and Nicholas Counties, West Virginia

Tasks: Phase II water feasibility study for private water supplies in the Gauley River Study Area in

Fayette and Nicholas Counties, West Virginia. Work included interviewing local residents and government officials; collecting and analyzing surface and private water supply samples; researching water quality records; designing and costing remedial measures; calculating the percentage of wells that had been degraded by mining activity; and

summarizing the investigation in a report.



Project No.: 93-198-06

Title: Phase II Water Feasibility Study, Heizer and Manila Creek Community

Location: Putnam County, West Virginia

Tasks: Phase II water feasibility study for private water supplies in the Heizer and Manila Creek

Community in Putnam County, West Virginia. Work included interviewing local residents and government officials; collecting and analyzing surface and private water supply samples; researching water quality records; designing and costing remedial measures; calculating the percentage of wells that had been degraded by mining activity; and

summarizing the findings in a report.

Project No.: 93-198-05

Title: Phase I Water Feasibility Study, Reynoldsville, Wallace,

& Clarksburg Study Area

Location: Harrison County, West Virginia

Tasks: Phase I water feasibility study of the Reynoldsville, Wallace, & Clarksburg Study Area in

Harrison County, West Virginia to evaluate the potential for pre-1977 mining activity to have degraded the water supplies of residents. Work included interviews, record searches, field reconnaissance, and preparation of remedial action cost estimates. A

report summarizing the findings was submitted.

Project No.: 93-198-04

Title: Phase I Water Feasibility Study, Weaver-Junior Study Area

Location: Randolph and Upshur Counties, West Virginia

Tasks: Phase I water feasibility study of the Weaver-Junior Study Area in Randolph and Upshur

Counties, West Virginia to evaluate the potential for pre-1977 mining activity to have degraded the water supplies of residents. Work included interviews, record searches, field reconnaissance, and preparation of remedial action cost estimates. A report

summarizing the findings was submitted.

Project No.: 93-198-03

Title: Phase I Water Feasibility Study, Matheny Hill Study Area

Location: Harrison County, West Virginia

Tasks: Phase I water feasibility study of the Matheny Hill Study Area in Harrison County, West

Virginia to evaluate the potential for pre-1977 mining activity to have degraded the water supplies of residents. Work included interviews, record searches, field reconnaissance, and preparation of remedial action cost estimates. A report summarizing the findings was

submitted.

Project No.: 93-198-02

Title: **Duncan Hill Subsidence No. 2**Location: Harrison County, West Virginia

Tasks: Completed subsidence evaluation investigation at the Duncan Hill Subsidence No. 2

project site in Clarksburg, West Virginia. Work included subsurface investigation; mapping development; surveying; records review; water sampling; and preparation of a report summarizing the findings. The report did not recommend stabilization for the structures in the project area, due to a lack of evidence that subsidence was causing

problems.



Project No.: 93-198-01

Title: Urso Subsidence
Location: Fairmont, West Virginia

Tasks: Field reconnaissance, resident interviewers, videotape surveys of existing conditions,

subsurface investigation, surveying, and subsequent evaluation to determine if mine subsidence was affecting structures within a several block area of Fairmont. Ultimately, stabilization program was limited to 5.4 acre area with approximately 28 residences and businesses. Construction documents, including drawings, technical specifications, and engineer's cost estimate were prepared. Proposed construction included approximately 140 injection holes and 18,000 cubic yards of injection material. Construction cost was

estimated at approximately \$1,200,000.

Project No.: 88-460-24

Title: Phase I Water Feasibility Studies

Location: Brooke County, along Gauley River in Fayette County & Nicholas Counties, and New

Haven area (around Hico) in Fayette County, West Virginia.

Tasks: Preliminary investigation of 3 separate communities to evaluate the possibility that pre-

1977 mining activity degraded water supplies. The investigation included a review of mining records, existing water quality data, and conductance of resident interviews to assess possible impacts. Separate reports were prepared for each community, documenting findings and providing a cost estimate for extending public water supply

systems.

Project No.: 88-460-23

Title: Phase II Water Feasibility Study, Mill Creek Study Area

Location: Boone, Lincoln, and Logan Counties, West Virginia

Tasks: Phase II water feasibility study for private water supplies in the Boone County Community,

Lincoln County Community, and Logan County Community all encompassed in the Mill Creek Study Area. Work included interviewing local residents and government officials; collecting and analyzing surface and private water supply samples; researching water quality records; designing and costing remedial measures; calculating the percentage of wells that had been degraded by mining activity; and summarizing the findings in separate reports for each community. Estimated construction cost for extending a public water supply to residents of the Mill Creek Study Area was approximately \$15,400,000 and included 1 water treatment plant, 1 booster station, 7 water storage tanks, and

approximately 40 miles of water line.

Project No.: 88-460-22

Title: Phase II Water Feasibility Study, Godby Branch Community

Location: Logan County, West Virginia

Tasks: Phase II water feasibility study for private water supplies in the Godby Branch Community

in Logan County, West Virginia. Work included interviewing local residents and government officials; collecting and analyzing surface and private water supply samples; researching water quality records; designing and costing remedial measures; calculating

the percentage of wells that had been degraded by mining activity; and summarizing the

findings in a report.



Project No.: 88-460-21

Title: Madison Street/Fairview Route 218 Portals

Location: Marion County, West Virginia

Tasks: Preparation of construction documents for the Madison Street/Fairview Route 218 Portals

project. Work included subsurface investigation; surveying; design of wet mine seals and associated drains at multiple sites; preparation of technical specifications, drawings, and engineer's cost estimate; and participation in pre-bid and pre-construction meetings.

Project No.: 88-460-20

Title: Summerlee Refuse Project Location: Fayette County, West Virginia

Tasks: Preparation of construction documents for the Summerlee Refuse pile project. Project

included subsurface investigation; surveying; water quality sampling; grading and drainage design for regrading and revegetation of 60 acre refuse pile, 2 impoundments, and 2 ponds; preparation of technical specifications, drawings, and engineer's cost

estimate; and participation in pre-bid and pre-construction meetings.

Project No.: 88-460-19

Title: Putnam County Phase I Water Studies

Location: Two communities in Putnam County, West Virginia

Tasks: Preliminary investigation of the Manila Creek and Heizer Creek areas of Putnam County

to determine the possibility of pre-1977 mining activity degrading water supplies. Study included review of historical mining records, geological data, and resident interviews to assess possible impacts. Report prepared documenting findings and a cost estimate for

extending public water supply system.

Project No.: 88-460-18

Title: Boone County Phase I Water Studies

Location: Various communities in Boone County, West Virginia

Tasks: Preliminary investigation of the Greenview/Big Branch, Ramage/Six Mile Creek,

Secoal/Jeffrey/Obes Branch, Hewett Creek/Missouri Fork, and Meadowfork communities of Boone County to determine the possibility of pre-1977 mining activity degrading water supplies. Study included review of historical mining records, geological data, and resident interviews to assess possible impacts. Reports prepared documenting findings and cost

estimates for extending public water supply systems.

Project No.: 88-460-17

Title: **Duncan Hill Subsidence** Location: Clarksburg, West Virginia

Tasks: Field reconnaissance, resident interviews, videotape surveys of existing conditions,

subsurface investigation, borehole video camera surveys, and surveying to determine whether subsidence was affecting numerous homes, water tank, and YMCA over a 16 acre area. Development of report documenting that damages to water tank and YMCA

were not subsidence related. Preparation of stabilization plan including plans,

specifications, etc. for residential area.



Project No.: 88-460-16

Title: Phase II Logan Water Feasibility Study

Location: Logan County, West Virginia

Tasks: Investigation to determine the percentage of residents in the Cow Creek, Crooked Creek

and Upper Rum Creek communities whose ground water supplies had been degraded by pre-1977 mining activity. Field reconnaissance, mine map and mine permit records search, interviews, water sampling and analysis, and classification via piper diagrams

were conducted.

Project No.: 88-460-15

Title: Cora Mine Drainage No. II Location: Logan County, West Virginia

Tasks: Mine drainage abatement project included drilling and water analysis with subsequent

design of several mine seals with piping and channels to convey flow to the receiving

stream. Project included boring and jacking pipeline under railroad.

Project No.: 88-460-14

Title: Covey Creek Mine

Location: Logan County, West Virginia

Tasks: Field reconnaissance, historical records review, and subsurface investigation to determine

extent of mine fire and to develop options for remediation.

Project No.: 88-460-13

Title: Logan Phase I Water Study Location: Logan County, West Virginia

Tasks: Preliminary investigation of the Clothier, Cow Creek, Crooked Creek, Godby Branch,

Godby Heights, Upper Rum Creek, and Whitman Creek/Holden communities to determine

the possibility of pre-1977 mining activity degrading the water supplies of the

communities. Field reconnaissance, interviews, and mining and water quality record searches were conducted, and a remedial cost estimate was provided with reports

summarizing the findings for each community.

Project No.: 88-460-12

Title: Vivian Refuse Pile Location: Vivian, West Virginia

Tasks: Subsurface investigation, surveying, and design for reclamation of a large coal refuse pile

and two mine entries. Plans, specifications, cost estimate, coal refuse reprocessing evaluation, and supporting documents for regrading over 150,000 cubic yards of refuse,

surface water control, mine seals, and riprap toe protection were completed.



Project No.: 88-460-11

Title: Kimball Refuse Piles Location: Kimball, West Virginia

Tasks: Subsurface investigation, surveying and design for reclamation of 3 coal refuse piles and

six mine entries. Design included replacement of a water well and related supply piping for the town of Kimball. Completed preparation of plans, specifications, cost estimate, coal refuse reprocessing report, West Virginia Department of Health permit for new well, and other supporting documents for reclaiming this large site with over ½ million cubic

yards of regrading.

Project No.: 88-460-10 & 88-460-09
Title: Hampden (Smith) Bridge
Location: Mingo County, West Virginia

Tasks: Design of metal arch culvert to replace a bridge to allow access to a landslide repair

project. Development of plans and specifications were on a fast-track schedule.

Project No.: 88-460-08

Title: Bear Run Refuse

Location: Gilmer County, West Virginia

Tasks: Field reconnaissance to establish project limits, develop reclamation options, and collect

water quality information to design a wetlands reclamation project. Subsurface investigation, surveying, and development of aerial mapping for 160 acres were

conducted. Plans, specifications, cost estimate, reprocessing evaluation and report, and permit application assistance to develop reclamation plan for 13 former coal refuse disposal ponds/impoundments and 3 refuse piles were completed. Plan included

developing and enhancing wetlands.

Project No.: 88-460-07

Title: Beaver Creek Waterline Extension

Location: Barbour and Randolph Counties, West Virginia

Tasks: The project included design of a 1.5 mile, 6-inch diameter water line extension including

fire hydrants, stream crossings, and service to 13 residents. Preparation of plans,

specifications, cost estimate, and supporting documents were completed.

Project No.: 88-460-06

Title: Charleston (Ratcliffe) Landslide Location: Kanawha County, West Virginia

Tasks: The project included subsurface investigation; research of mine mapping; and

determination if the slide was due to mining.

Project No.: 88-460-05

Title: Garrison Complex

Location: Garrison, Boone County, West Virginia

Tasks: Subsurface investigation, surveying, and design for the removal of a railroad embankment

posing a water impounding hazard were conducted. Project also included several mine



entries and surface water runoff control channels. Plans, specifications, cost estimate, and supporting documents were prepared.

Project No.: 88-460-04

Title: Cassity Fork Water Supply Extension

Location: Randolph County, West Virginia

Tasks: The project consisted of a water study to document existing water quality and impacts due

to mining, subsurface investigations, surveying, and design of an 8-mile waterline

extension including booster station, reservoir, pressure reducing valves, and provision for fire flow. Preparation of plans, specifications, cost estimate and supporting documents,

and a review of contractor submittals during construction were conducted.

Project No.: 88-460-03

Title: Mulberry Fork (Stover) Landslide
Location: Fayette County, West Virginia

Tasks: The project included subsurface investigation and design of corrective measures for a

landslide.

Project No.: 88-460-02

Title: Beckley (Queen Street) Subsidence

Location: Beckley, West Virginia

Tasks: Subsurface investigation to determine if mine subsidence was responsible for damages

experienced by a home was conducted. Preparation of a report documenting that

subsidence was not responsible for the observed damage was completed.

Project No.: 88-460-01

Title: **Courtright Highwall**Location: Bridgeport, West Virginia

Tasks: Work performed on this project was an extension of activities as described for 86-181-23.

Project No.: 86-181-23

Title: **Courtright Highwall**Location: Bridgeport, West Virginia

Tasks: The project included a subsurface investigation to determine extent of landslide and

whether mining related, field surveying to establish topographic mapping and control, and subsequent design of landslide repair alternatives. Design ultimately selected included a reinforced slope using stabilizing grid. Landslide contained 400,000 cubic yards of

material.

Project No.: 86-181-22

Title: Jonben (Haga) Subsidence

Location: Jonben, West Virginia

Tasks: Subsidence control on an emergency basis including sinkhole backfilling and drainage

control. Project included drilling to determine the extent of mining and subsidence, field surveying to develop topographic mapping, and development of a backfilling and drainage

plan.



Project No.: 86-181-21

Title: Belle (Malcolm) Landslide

Location: Belle, West Virginia

Tasks: Landslide stabilization including excavation of slide mass, sealing of several mine entries,

and drainage controls. Project included drilling, sampling, and piezometer installation and

monitoring to develop project plans and specifications.

Project No.: 86-181-20

Title: Holden (Padgett) Subsidence
Location: Whitman Junction, West Virginia

Tasks: The project included subsurface investigation to determine extent of mine workings,

development of stabilization plan including drainage channels/pipes, and mine seals.

Construction documents were prepared, and participation in pre-bid and pre-construction

meetings was completed.

Project No.: 86-181-19

Title: **Minden Mine Fire**Location: Minden, West Virginia

Tasks: The project included subsurface investigation to determine source and extent of

underground fire.



## ABANDONED MINE LAND PROJECTS WEST VIRGINIA DEPARTMENT OF ENERGY

Project No.: 86-181-18

Title: Williamson (Elias) Landslide - Emergency

Location: Williamson, West Virginia

Tasks: Subsurface investigation and determination of whether or not a landslide threatening 1

home was mining related with subsequent development of plans for a retaining wall were

conducted.

Project No.: 86-181-17

Title: Kitchen/Gibson Landslide - Emergency

Location: Boone County, West Virginia

Tasks: Subsurface investigation and determination of whether or not a landslide threatening 4

homes was mining related were conducted.

Project No.: 86-181-16

Title: **Doug Gray Subsidence** Location: Fairmont, West Virginia

Tasks: Subsidence control by injecting grout to fill mine voids. Project included exploratory

drilling and sampling including both vertical and angle borings with the subsequent development of a grouting program to support homes and businesses in Fairmont, West

Virginia.

Project No.: 86-181-15

Title: St. John's Road Subsidence Location: Brooke County, West Virginia

Tasks: Subsurface investigation and development of specifications and construction drawings for

remedial work on mine subsidence affecting 30 acres and 50 homes were conducted.

Project No.: 86-181-14

Title: **High Coal Tipple** 

Location: Boone County, West Virginia

Tasks: The project included development of specifications and construction drawings for remedial

work on 16 mine portals and an abandoned tipple and its several associated structures.

Project No.: 86-181-12

Title: Route 19/28 Subsidence

Location: Harrison County, West Virginia

Tasks: The project included subsurface investigation and development of construction

specifications and drawings, and topographic mapping for remedial work on mine

subsidence affecting a road.



Project No.: 86-181-10

Title: Omar Refuse Piles

Location: Logan County, West Virginia

Tasks: The project included subsurface investigation and development of specifications and

construction drawings for remedial work on regrading 5 refuse piles with over 330,000

cubic yards of earthwork, and sealing 6 mine portals and a large vertical shaft.

Project No.: 86-181-09

Title: Mt. Hope (Sawyer) Subsidence Location: Fayette County, West Virginia

Tasks: The project included subsurface investigation and development of construction

specifications and drawings, and topographic mapping for remedial work on mine

subsidence affecting 1 home.

Project No.: 86-181-08

Title: Morgantown Airport Drainage Location: Morgantown, West Virginia

Tasks: The project included subsurface investigation and development of construction

specifications and drawings, and some topographic mapping for remedial work on mine subsidence effecting a day care center and an airport access road, and for closure of 4

mine portals below the end of a runway.

Project No.: 86-181-07

Title: Logan Drainage Project Location: Logan, West Virginia

Tasks: The project included subsurface investigation and development of construction

specifications and drawings, and some topographic mapping for remedial work on 4 mine portals, a mine seep, and 400 feet of abandoned conveyor with its headhouse and loadout

platform.

Project No.: 86-181-06

Title: **Huffman Street Subsidence** Location: Fairmont, West Virginia

Tasks: The project included subsurface investigation and development of construction

specifications and drawings for remedial work on mine subsidence affecting 20 homes.

Project No.: 86-181-05

Title: Switzer/Adams/Robinson Drainage

Location: Logan County, West Virginia

Tasks: The project included subsurface investigation and development of construction

specifications, drawings, and topographic mapping for remedial work on 3 mine portals, including the design of an energy dissipator with associated piping under railroad and

state highway.



Project No.: 86-181-04

Title: Follansbee (Hultsburg) Drainage Location: Brooke County, West Virginia

Tasks: The project included subsurface investigation and development of construction

specifications and drawings for remedial work on acid mine drainage problems.

Project No.: 86-181-03

Title: Fairmont East Subsidence Location: Fairmont, West Virginia

Tasks: The project included subsurface investigation and development of construction

specifications and drawings for remedial work on mine subsidence affecting 125 homes

on 20 acres.

Project No.: 86-181-02 Title: **Fairmont IV** 

Location: Fairmont, West Virginia

Tasks: The project included subsurface investigation to determine if subsidence of 3 homes was

related to mining and subsequent development of construction specifications and

drawings for remedial work on the subsidence.

Project No.: 86-181-01 Title: **Hawkins AMD** 

Location: Harrison County, West Virginia

Tasks: The project included subsurface investigation and development of construction

specifications, drawings and topographic mapping for remedial work on acid mine drainage emanating from mine portals following a "blow-out" and causing a large

saturated area above 5 homes.

Project No.: 86-107

Title: Kistler Refuse and Mine Fire Extinguishment Program

Location: Logan County, West Virginia

Tasks: The project included subsurface investigation and development of construction

specifications and drawings for extinguishment through grout injection, and subsequent

construction monitoring.

Project No.: 85-354

Title: Rebrook Street Drainage Location: Clarksburg, West Virginia

Tasks: The project included subsurface investigation and development of construction

specifications and drawings for remedial work on acid mine drainage from 2 mine portals which was effecting a house and its garage, and subsequent construction monitoring.



Project No.: 85-289

Title: Hurricane Fork/Five-Mile Fork Burning Coal Seams

Location: Kanawha County, West Virginia

Tasks: The project included subsurface investigation and development of costs which would be

associated with extinguishment.

Project No.: 84-192

Title: **Duck Creek Landslide**Location: Gilmer County, West Virginia

Tasks: The project included subsurface investigation, development of construction specifications

and drawings, and construction monitoring for remedial work on a landslide resulting from

uncompacted strip bench spoils.



## ABANDONED MINE LAND PROJECTS WEST VIRGINIA DEPARTMENT OF NATURAL RESOURCES

Project No.: 85-113

Title: Kingmont Complex Reclamation
Location: Marion County, West Virginia

Tasks: The project included development of specifications and construction drawings for sealing

4 mine portals and demolishing a steel river truss and buildings associated with an

abandoned deep-mine complex.

Project No.: 84-289

Title: Fairmont No. 2 Subsidence Location: Fairmont, West Virginia

Tasks: The project included report with recommendations after a subsurface investigation to

determine whether or not subsidence of 3 homes was mining related, and subsequent

development of specifications and construction drawings.

Project No.: 84-265 and 266

Title: Green's Run Highwall and Marrara Spoil Area Reclamation Projects

Location: Preston County, West Virginia

Tasks: The project included subsurface investigation with test-pits and development of

specifications and construction drawings for reclaiming 30 acres of strip mine with 3

highwalls, 6 refuse piles, and 2 access roads.

