# ΝΟΤΙΟΕ

Due to a mechanical error in one of the Purchasing Division's official time clocks on Tuesday, March 20 to Thursday, March 22, 2012, the stamp noted on some bids may have the correct day and time; however, the month that is noted is "February," but should have read "March."



# EXPRESSION OF INTEREST FOR PROFESSIONAL ENGINEERING DESIGN SERVICES AND CONSTRUCTION MONITORING SERVICES FOR THE LILBERN PRITT HIGHWALL PROJECT RFQ NO. DEP15596

Prepared for:

# West Virginia Department of Environmental Protection

Department of Environmental Protection Office of Abandoned Mine Lands and Reclamation 601 57<sup>th</sup> Street, SE Charleston, West Virginia 25304

Prepared by:

# Potesta & Associates, Inc.

125 Lakeview Drive Morgantown, West Virginia 26508 Phone: (304) 225-2245 Fax: (304) 225-2246 E-mail: potesta@potesta.com

## CONTACT: Mr. Dana Burns, Vice President

Signature: \_ Names 4

Project No. 0101-12-0115



March 22, 2012

2012 FEB 22 AM 11: 03



POTESTA

# TABLE OF CONTENTS

1.0	QUA 1.1	LIFICATIONS 1 Corporate History and Experience 1
	1.1	Experience, Qualifications, and Performance Data of Primary Staff
	1.3	Experience, Qualifications, and Performance Data of Other Staff
	1.4	Management Plan and Location of Facilities
2.0	CLO	SING

## **APPENDICES**

Insurance and Worker's Compensation Certificates	APPENDIX A
DEP15596 Signature Sheets and Affidavit	APPENDIX B
AML Consultant Confidential Qualification Questionnaire	APPENDIX C
AML and Related Project Experience Matrix	APPENDIX D
Service Briefs	APPENDIX E
Project Abstracts	
Project Organization Chart	APPENDIX G
Project Organization Chart	

## EXPRESSION OF INTEREST FOR PROFESSIONAL ENGINEERING DESIGN SERVICES AND CONSTRUCTION MONITORING SERVICES FOR THE LILBERN PRITT HIGHWALL PROJECT RFQ NO. DEP15596

#### 1.0 QUALIFICATIONS

#### 1.1 Corporate History and Experience

Potesta & Associates, Inc. (POTESTA) proposes to provide professional engineering design services and construction monitoring services to the West Virginia Department of Environmental Protection, Office of Abandoned Mine Lands & Reclamation (WVDEP, AML). These services will consist of preparation of a reclamation plan, preparation of contract documents (plans, specifications, bid forms, calculations, briefs, etc.), attendance at pre-bid and pre-construction conferences, construction monitoring, providing a revised Engineer's Cost Estimate, review of plans and specifications and other miscellaneous services as may be required for the Lilbern Pritt Highwall Project located in Barbour County, West Virginia. The project will consist of:

- Constructing and installing sediment and erosion control measures.
- Preparing sites by clearing and grubbing.
- Upgrading 2,500 feet of access road and upgrading 12,800 feet of access road.
- Excavating and draining three portals and installing wet seals.
- Constructing drainage channels, spillways, and underdrains to carry water safely off-site.
- Eliminating the highwalls and refuse by backfilling with available spoil, refuse and borrowed soil to establish approximate original contour.
- Removing and properly disposing of all trash and waste found on-site.
- Revegetating and conditioning of all areas disturbed during construction.

POTESTA is an engineering and environmental consulting firm providing professional services to deliver innovative, cost-effective solutions to complex problems. Our firm is multi-disciplinary and has a diversified practice covering engineering (civil, chemical, environmental, geotechnical, mechanical, and mining), permitting, site characterization and remediation, and general

environmental consulting. Civil/site, geotechnical and mining engineering are areas of extensive expertise at POTESTA. We have worked on numerous engineering projects (ranging from site grading and drainage plans for university dorms and commercial/presidential developments, to power plant foundations to mine layouts/reclamation of abandoned mine lands) throughout the region. Our 17 registered professional engineers have over 300 years of experience among them and are supported by a large group of engineers, designers, surveyors and a landscape architect. Regulatory liaison and environmental compliance are areas of exceptional strength for POTESTA as the President of the company is a former director of the West Virginia Department of Natural Resources, and a Vice President is a former director of the West Virginia Division of Environmental Protection.

Our clients include state, local, and federal government agencies, mining companies, manufacturers, utility companies, waste management companies, chemical companies, architects, attorneys, financial institutions, insurance companies, land developers, and construction companies.

We carry a full line of insurance coverage including general liability, errors and omissions, and workers' compensation; Insurance and Workers Compensation Certificates are included in **Appendix A**. We also have quality control procedures to assist in providing our clients with quality projects.

POTESTA offers the following professional services.

- 404 Permit Preparation and Negotiation
- Acid Mine Drainage Control
- Asbestos Inspection
- Benthic and Biological Studies
- CADD Services (AutoCAD 2007, Various Software Design Packages, Digitizing and Plotting)
- Chemical Engineering
- Civil Engineering
- Clean Air Act Compliance
- Construction Monitoring
- Corporate Environmental Management
- Design of Slurry Impoundments and Refuse Disposal Sites
- Dewatering Plans
- Environmental Engineering
- Environmental Impact Studies
- Environmental Site Assessments
- Environmental Audits
- Environmental Engineering
- Erosion and Sedimentation Control Plans
- Expert Witness and Litigation Support
- Feasibility Studies
- Foundation Design
- Geological Services
- Geotechnical Engineering

- Ground and Surface Water Sampling
- Groundwater Investigation and Remediation
- Groundwater Protection Plans
- Hazardous Waste Management
- Hydrologic and Hydraulic Evaluations
- In-Situ and Ex-Situ Biostimulation/Bioaugmentation
- Landfill Design and Land Use and Natural Resource Planning
- Landfill Closure Plans
- Land Use and Natural Resource Planning
- Mining Engineering
- Multimedia Sampling (Air, Fly Ash, Rock, Soil, Water)
- Pollution Prevention and Waste Minimization Planning
- Permitting (Air, FERC, Fly Ash Haulback, Mining, NPDES, Quarry and Solid and Hazardous Waste)
- Post Reclamation Land Uses
- Pre-Blast and Pre-Subsidence Surveys
- Preparation of Construction Documents (Calculations Brief, Construction Drawings, Contractor's Bid Sheet, Engineer's Cost Estimate, QA/QC Manual and Technical Specifications)
- Reclamation Design and Planning

- Reclamation Liability Assessments
- Regulatory Liaison Services
- Risk-Based Environmental Assessment
- SARA Title III, TIER II and Form R Inventory and Reporting
- Sewer Line Design
- Site Characterization and Remediation Planning
- Site Design/Planning
- Soil Science/Agronomy
- Spill Prevention Control and Countermeasure Plans
- Stabilization and Closure of Waste Impoundments
- Stormwater Management and Permitting
- Stream Benthic Macro-Invertebrate Surveys and Toxicity Evaluations

- Stream and Water Restoration
- Subsidence Studies
- Subsurface Explorations
- Surface and Groundwater Monitoring, Statistical Analysis and Reporting
- Surveying (Traditional and Global Positioning System)
- UST Closure and Site Remediation
- UST Installation Monitoring
- Waste Facility Permitting and Design
- Waste Disposal Design
- Water Line Design
- Water/Wastewater Treatment Design
- Wetland Investigation and Delineation, Mitigation Design and Monitoring

POTESTA has the following staff in our Morgantown, West Virginia office:

- 6 Engineers, Including 5 Professional Engineers
- 5 Scientists (Biologists, Ecologists, Environmental Scientists, Etc.)
- 2 CADD Operators/Designers
- 1 Support and Other Staff

POTESTA has the following staff in our Charleston, West Virginia office:

- 15 Engineers, Including 11 Professional Engineers
- 19 Scientists (Biologists, Ecologists, Environmental Scientists, Etc.)
- 3 Geologists/Hydrogeologists/Geological Scientist
- 1 Hydrologist
- 8 Surveyors
- 5 CADD Operators/Designers
- 7 Technicians/Construction Monitors
- 1 Chemist
- 23 Support and Other Staff

POTESTA, since starting in 1997, has grown to over 100 employees in three offices. Included are 17 registered professional engineers (R.P.E.'s), three registered professional licensed land surveyors (P.L.S.'s), and two PhD's whose specialties include aquatic biology and water quality. POTESTA has assembled a team that has historically served WVDEP, AML on numerous AML projects. In fact our staff has worked on over 80 AML projects for WVDEP (and more in other states) on four different WVDEP, AML contracts dating back into the mid 1980's. We have an ongoing workload with WVDEP, AML.

POTESTA will perform the work for this project from our Morgantown, West Virginia office. We can draw upon support from our Charleston office which also has experience with AML projects. The Morgantown office's proximity to WVDEP's Philippi office will facilitate immediate response

to your needs and allow meetings to be attended promptly. POTESTA emphasizes that we will make a priority commitment to this project.

POTESTA has completed projects involving civil, structural, geological, hydrological and reclamation engineering; land use and natural resource planning; soil science/agronomy; hydrology/geology;stream and water restoration; and post reclamation land uses. We also have open ended statewide contracts with the West Virginia Division of Highways (WVDOH) for environmental remediation and asbestos inspection services. In addition, we have the preeminent staff in West Virginia for addressing issues regarding water quality and regulatory issues since (a) two of our principals are former heads of the state environmental regulatory agency and one was also chief of the water quality regulatory agency, and, (b) we have two PhD's and numerous others with master's degrees whose specialty is water quality. As a result, POTESTA will provide the required expertise to complete this AML project in a timely, economical, and efficient manner.

POTESTA has assembled a successful team of employees that have historically worked on WVDEP, AML projects. In fact, our staff has 100+ years experience working on WVDEP, AML projects and AML projects in other states. Our staff's direct knowledge of the AML program guidelines and personnel, our familiarity with the applicable state regulations, and our commitment to success will benefit WVDEP, AML.

POTESTA has 10+ employees with experience on WVDEP, AML projects. POTESTA employees have worked on and have experience in the following WVDEP, AML projects:

- Assessment of Contamination (e.g., PCB's, asbestos)
- Demolition of Structures
- ♦ Diversion of Stormwater
- Identifying and Controlling Acid Mine Drainage
- ♦ Landslides
- ♦ Mine Fires
- Passive Acid Mine Drainage Treatment
- Reclamation of Refuse Piles
- Sealing Mine Portals
- ♦ Stream Relocations
- Subsidence Assessment and Remediation
- ♦ USCOE Permitting
- Water Line Design
- ♦ Water Supply Feasibility Studies and Design
- Inventory of Residential Water Supplies
- Wetland Assessments

POTESTA has completed several AML projects and projects similar to a WVDEP, AML type project. These include water line design and construction administration and observation, design and permitting of refuse piles and slurry impoundments, evaluating mine drainage from pre-SMCRA sites, reclamation designs for WVDEP, LCAP, landslides, stream monitoring, development of

grading plans, mine reclamation liability assessments, watershed assessments including evaluation of impact from AMD including AMD from pre-SMCRA sites, detention pond designs, wetland studies, mine site design and permitting and design of numerous storm water structures.

Appendix B contains the executed Request for Quotation form and Purchasing Affidavit form.

The following describes POTESTA's qualifications necessary for this project:

POTESTA proposes to utilize our own survey crews on this project. POTESTA will perform all of the surveying required for this contract using in-house personnel. POTESTA has three licensed professional surveyors with over 40 years of combined surveying experience. Our surveyors are experienced in all aspects of surveying such as topographic mapping, boundary and property surveys, and construction surveys for layout of work, record drawings, and quantity measurements. We have three survey crews and the capability to add a fourth crew if necessary.

POTESTA's surveyors use state-of-the-art "Field to Finish" equipment such as total station instruments, Trimble R-8 Glonass, data collectors, AutoCAD 2010, Autodesk Land Desktop and Autodesk Civil 3D design software, computer hardware for data management, and a Hewlett Packard Designjet 5500 color ink jet plotter.

POTESTA is equipped with modern surveying instruments allowing efficient data processing and accurate gathering of field information. Total station instruments equipped with data collectors are utilized for complete field-to-office automation allowing for high levels of productivity in the field. The latest versions of software are then used to process survey data and create drawings or required end products.

POTESTA utilizes state of the art computers and hardware, networked through Windows NT, for interfacing of drafting and surveying departments. Thus, drawing and surveying data files can be shared efficiently.

Surveys and mapping are completed to the standards as outlined by the National Map Standards as well as other applicable quality standards.

Additional information on POTESTA's corporate history and experience is included in the AML Consultant Confidential Qualification Questionnaire included in **Appendix C**.

# 1.2 Experience, Qualifications, and Performance Data of Primary Staff

Primary staff POTESTA commits to this contract and their roles are as follows:

Mr. Dana L. Burns, PE, Vice President at POTESTA, will serve as principal-in-charge for this project. Mr. Burns has served as project manager or principal-in-charge on three open end contracts for WVDEP, AML from 1986 through 1997 totaling over 65 projects. In addition, Mr. Burns has served as the principal-in-charge for numerous other WVDEP, AML projects since 2003.

Mr. Burns' experience includes over 31 years of civil and environmental engineering and related projects including water line extensions, sealing portals, regrading refuse, site assessments, mine fires, preliminary feasibility evaluations, detailed design, and preparation of construction drawings, specifications, and bid documents. Mr. Burns will ensure that the AML workload is properly supported.

Mr. David B. Sharp, PE, will serve as a project manager/design team leader. Mr. Sharp is the Branch Manager of POTESTA's Morgantown office. Mr. Sharp is a registered professional engineer in Maryland, West Virginia, Pennsylvania, Ohio, and Kentucky. Mr. Sharp has over 16 years of experience with engineering and environmental consulting projects throughout the region. Mr. Sharp obtained his bachelor's and master's degrees from West Virginia University and has spent a large part of his career involved with geotechnical engineering, construction observation/management, and municipal projects. Mr. Sharp has worked on and managed numerous projects involving mine permitting, mine reclamation, acid mine drainage, hydrology, geotechnical stability analysis, and many other components that would typically be encountered on an abandoned mine reclamation project. Many of these projects have included preliminary planning and assessments as well as geotechnical engineering, assessments of potential treatment technologies, and preparation of bidding and construction documents.

Mr. Brian Burns, PE, will serve as a project engineer and the primary contact for the Lilbern Pritt Highwall Project. Mr. Burns has over seven years full time experience and has worked on several WVDEP-AML projects, as well as projects with similar scope for other public and private entities, including acid mine drainage treatment. Tasks related to AML type work include sealing portals, regrading refuse areas, storm water design, geotechnical subsurface explorations, civil/site design, permitting, as well as detailed design and preparation of construction drawings, technical specifications, bid documents and construction pre-bid meetings. Additional to AML reclamation work, acid mine drainage treatment projects involving passive treatment systems including open limestone channels, limestone leach beds, steel slag leach beds, and aerobic wetlands have been completed by Mr. Burns serving in various responsibilities, from support to project management.

## NOTE: Since POTESTA has 15 professional engineers (P.E.), a combined significant track record with AML projects, POTESTA believes it can handle a substantial AML workload. Hence, POTESTA can adequately staff the Lilbern Pritt Highwall Project.

POTESTA has additional project engineers in Messrs. Scott Copen and Chad Griffith.

Mr. Scott Copen, PE, has over ten years of full time experience. He has an extensive background in water resources including, hydrologic and hydraulic analysis, groundwater monitoring and modeling, civil/site design, natural stream channel design, and wetland design. He has been responsible for the preparation of contract documents and technical specifications, construction oversight, pay estimate preparation, and related items on multiple projects.

Mr. Chad Griffith, PE, has worked as a project manager for multiple surface mining permits. Mr. Griffith has over seven years of engineering experience and his work has involved civil design aspects including drainage structures, storm water control, and haul road design to name a few.

Messrs. Mark Kiser, P.E., and Terence Moran, P.E., will serve as project advisors if needed. Mr. Kiser has over 27 years experience in civil and environmental engineering projects including evaluation, design, preparation of plans and specifications, and construction administration. He has worked on over 65 AML projects as well as extensive experience with the coal industry. Mr. Kiser performs constructability reviews on our projects during and after design.

Mr. Moran has served as project manager/project engineer or assisted with over 60 AML projects in West Virginia and Virginia. Mr. Moran has 21 years experience in civil and environmental engineering projects, including evaluation, design, preparation of plans and specifications, and construction administration. Mr. Moran has co-authored multiple papers, including one on the abatement of AMD at the Omega Mine site and another on evaluating AMD of AML sites during preaquisition site assessments. Messrs. Kiser and Moran have worked on AML projects that addressed such technical issues as AMD, sealing portals, regrading refuse, diverting stormwater, landslides, subsidence and water supply. Messrs. Kiser and Moran are both familiar with requirements of AML projects and will ensure that WVDEP is satisfied with POTESTA's work by ensuring that proper QA/QC and timeliness are adhered to.

Abbreviated personal history statements of primary staff and more detailed descriptions of staff experience are presented in the AML Consultant Confidential Qualification Questionnaire in **Appendix C**, and the AML and Related Project Experience Matrix in **Appendix D**.

## 1.3 Experience, Qualifications, and Performance Data of Other Staff

POTESTA has a staff of over 100 technical and support personnel. Combined with our team of highly experienced subcontractors, POTESTA is exceptionally well suited to: (1) complete surveying and mapping; (2) perform geotechnical services including subsurface exploration and laboratory analysis; (3) design drainage diversion structures such as mine seals, reinforced concrete caps over vertical openings, channels and culverts, perform regrading plans for the refuse areas, and design dewatering plans, if necessary; (4) develop engineering drawings, contract specifications, permit applications and other contract documents; and (5) attend a pre-bid meeting and preconstruction conference as may be required for the Lilbern Pritt Highwall Project. POTESTA can conduct all design engineering work required for this project with present personnel.

POTESTA's project managers will be supported by a team of engineers, scientists, surveyors, hydrologists, geologist/hydrogeologists, biologists, CADD operators, and other support personnel from POTESTA's staff. Included are geotechnical scientists and geotechnical engineers such as Mr. Chris Grose and Mr. Patrick Ward, P.E., who have both worked on numerous AML projects; project engineers such as Jason Gandee, Robert Ammirato, P.E., Jarrett smith, P.E., Kenneth Kinder, P.E.; Mr. Vince Ammirato, P.E., a civil engineer with an emphasis in structural engineering who has extensive experience in design of reinforced concrete and steel structures;

Mr. Bill Drinkard, P.E., a mining engineer whom has worked on numerous projects involving earthwork, site drainage, AMD, mine land reclamation, calculations, plans and specifications and construction administration; Mr. Victor Dawson, P.L.S., who has worked on developing mapping or performing construction layout on projects dating back into the late 1980's; and POTESTA's team of CADD Operators whom have also worked on AML projects.

Abbreviated personal history statements of key personnel are presented in the AML Consultant Confidential Qualification Questionnaire presented in **Appendix C**. Additional information is included in Section 1.4 "Management Plan and Location of Facilities."

Our corporate and staff's experience involves civil (including water supply systems), structural, geological, hydrological, environmental, mining, geotechnical, and reclamation engineering; land use and natural resource planning; soil science/agronomy; hydrology/geology; surface/underground coal mining; environmental and ecological principles in land reclamation, stream and water restoration, and post reclamation land uses; and contract administration. Our capabilities, qualifications and expertise in design of AML projects are further exemplified in Appendix E - Service Briefs and Appendix F- Project Abstracts.

POTESTA provides multi-disciplinary services and can perform all of the professional services required under this contract.

## 1.4 Management Plan and Location of Facilities

## Management Plan

POTESTA's proposed project organization chart including key staff and subcontractors is contained in **Appendix G**. Work will be performed at POTESTA's Morgantown, West Virginia office or on-site as may be required. Our Morgantown office will be supported, if needed, by our Charleston office.

POTESTA's professional, technical, and support staff have extensive experience on water supply and WVDEP, AML projects. We are well qualified to serve WVDEP on this project. We stand ready to commit the personnel and resources required to complete this project in a timely, technically sound, and cost-efficient manner. POTESTA's large staff size will allow us to work on this project on an accelerated schedule if necessary.

POTESTA's principal-in-charge will be responsible for contract management (administration) and shall coordinate and direct all aspects of the project. The principal-in-charge will review the proposed project, assign a project manager, assemble a project team and appoint key staff to develop a proposed scope of work. The principal-in-charge and project manager will visit the site with WVDEP, AML to review site conditions and the proposed services to be completed and guide the preparation of a detailed proposal and cost estimate. A written proposal including a detailed scope of work and an associated manhour and cost estimate will then be prepared and submitted to WVDEP, AML for review. The project manager will review the proposal with the WVDEP, AML including a

Expression of Interest for RFQ No. DEP15596 (0101-12-0115), March 22, 2012

task-by-task discussion of work items and the related costs. Upon WVDEP, AML's approval of the proposal, the project manager will arrange for the start of project activities. The principal-in-charge will provide the project manager the required staff necessary to complete the project activities, will review the project budget and schedule during performance of the project, and will provide a final QA/QC review of the documents prior to submittal to the WVDEP, AML. Mr. Dana Burns, P.E. will serve as the principal-in-charge on this project. Day-to-day project activities for this project will be performed under the direction of our project manager, Mr. David Sharp, P.E. Mr. Brian Burns, P.E. will serve as a "backup" project manager for quality assurance/quality control. The project manager will develop a detailed step-by-step project work plan so that the project activities are completed in a correct manner, on-budget, and on-time. They will also review work products at intermediate points and prior to project completion. They will conduct project status reports which may include weekly meetings, memos, or telephone calls with the WVDEP, AML project manager as required. The project manager will supervise the day to day work in progress, will coordinate with POTESTA's subcontractors to provide necessary services, and review work products at intermediate points and prior to submittal to the WVDEP, AML.

POTESTA will utilize the appropriate classification of staff to conduct activities required for the project. Our large, experienced staff allows us to respond quickly, provides flexibility, and will provide for the opportunity of high level input from in-house experts on complex multi-disciplinary projects. Our normal method of staffing projects is to assign a small project team with total responsibility for completion of the work to the client's satisfaction and budget. Where necessary, the team can draw on the expertise available within POTESTA's large staff. POTESTA offers a large staff with the efficiency and rates normally associated with a small firm.

WVDEP, AML has indicated that 60 days are required for submittal of deliverables for the Lilbern Pritt Highwall Project. We stand ready to meet your timeframe.

## **Project Budget Control**

The project manager will be responsible for monitoring the project budget and keeping the principal-in-charge informed of its status. POTESTA's staff enters time into POTESTA's Timetrax computer system on a daily and/or weekly basis. POTESTA's project managers can access Timetrax at any time, thus allowing real-time control of project costs. In addition, field representatives routinely keep track of subcontractor costs on a daily basis. Thus we can, in effect, keep track of the total project costs on a weekly basis. Our subcontractors commonly invoice at monthly intervals and there is seldom a discrepancy between our field representative's pay items and our subcontractor's invoice.

#### **Schedule** Control

Direct responsibility for schedule control lies with the project manager. Initially, the project manager will review schedule requirements (understood to be 60 days for submittal of preliminary design documents) to see how they can be achieved given the anticipated scope of work. As the project progresses, the project manager will monitor progress and compare it with the established schedule

on a weekly basis keeping the principal-in-charge aware of the schedule's status. In this manner, the principal-in-charge can make staff adjustments to allow the project manager to maintain the project schedule. If circumstances develop that make it impossible to maintain the project schedule, the project manager will contact the WVDEP project manager to develop a mutually acceptable adjustment to the schedule and/or work plan.

#### Location of Facilities

POTESTA will complete the work under this contract in our Morgantown, West Virginia office. Our subcontractors are located in the Morgantown area or other strategic locations and are quite familiar with the coalfields of West Virginia where the Lilbern Pritt Highwall Project is located.

## Quality Assurance/Quality Control

Submittals to the WVDEP will be reviewed and commented on by the project manager and the principal-in-charge prior to submittal to the WVDEP. Both the project managers and the principal-in-charge have worked on numerous WVDEP, AML projects, and thus understand the level of detail and expectations for WVDEP, AML projects. POTESTA utilizes standardized Quality Assurance/Quality Control (QA/QC) practices such as consistency checks, color coding of checked copies/calculations, and review of method of measurements versus quantity tallies to insure QA/QC expectations are met.

## 2.0 CLOSING

We look forward to continuing to serve WVDEP, AML on the Lilbern Pritt Highwall Project and bring it to completion. Our commitment is to provide quality service, rapid response and project completion, and to exceed your expectations for services performed under this project. We believe the track record of our professionals demonstrates our ability and commitment.

						85			
A	CORD CER	TI	FIC	ATE OF LIAB		NSUR		141	(MM/D0/YYYY)
	THIS CERTIFICATE IS ISSUED AS A CERTIFICATE DOES NOT AFFIRMA BELOW. THIS CERTIFICATE OF IN DEDEEDENTATIVE OF DEDUCTOR	MA	TTER	OF INFORMATION ONLY A	ND CONFERS	NO RIGHTS	UPON THE CERTIFIC	TE HO	E DALIAICO
-	MPORTANT: If the certificate holde	r is a	THE C	DITIONAL INSURED, the po	licy/les) must l	he endorsed	If SUBPOGATION IS		
- 1	he terms and conditions of the polic ertificate holder in lieu of such endo	V. CO	rtain I	policies may require an endo	orsement. A st	atement on t	his certificate does not	confer	rights to the
	DÜCER			CC	ME: Mary Be	th Chapman			
	mmercial Lines - (304) 346-0611			PH	ONE C. No. Ext): (304)	347-0662	FAX (AJC, No	; (304)	347-0605
	ells Fargo Insurance Services of West V	/irgin	ia Inc.	E-I AD		beth.chapmar	@wellsfargo.com		
	e Hillcrest Drive East						RDING COVERAGE		NAIC #
-	arleston, WV 25311-1697			INS		enix Insurance			25623
	testa & Associates, Inc.			INS		elers Indemn			25658
	2 MacCorkle Avenue SE					nington Casua			41483
					WRERD: AME	rican Safety I	ndemnity Co.		25433
	arleston, WV 25304				URER F :				
	VERAGES CEF	RTIFI	CATI	ENUMBER: 3997154			<b>REVISION NUMBER:</b>	See bel	w
CE	HIS IS TO CERTIFY THAY THE POLICIES DICATED. NOTWITHSTANDING ANY R ERTIFICATE MAY BE ISSUED OR MAY KOLUSIONS AND CONDITIONS OF SUCH	PER	REME	NT, TERM OR CONDITION OF THE INSURANCE AFFORDED LIMITS SHOWN MAY HAVE BEE	ANY CONTRAC BY THE POLICIE EN REDUCED BY	T OR OTHER ES DESCRIBE PAID CLAIMS	DOCUMENT WITH RESPE	OT TO	
SR	TYPE OF INSURANCE	INSR	WYD	POLICY NUMBER	(MM/DD/YYYY)	POLICY EXP (MM/DD/YYYY)	LIMO	rs	
٩	COMMERCIAL GENERAL LIABILITY			6802343N448	3/7/12	3/7/13	EACH OCCURRENCE	s s	1,000,0
	CLAIMS-MADE X OCCUR	1			-		PREMISES (Ea occurrence) MED EXP (Any one person)	\$	5,0
							PERSONAL & ADV INJURY	\$	1,000,0
		1				e 6	GENERAL AGGREGATE	\$	2,000,0
	GENL AGGREGATE LIMIT APPLIES PER:			۲			PRODUCTS - COMP/OP AGG	\$	2,000,0
	X POLICY PRO- JECT X LOC							\$	
3	AUTOMOBILE LIABILITY			BA2343N448	3/7/12 ·	3/7/13	COMBINED SINGLE LIMIT (Ea accident)	s	1,000,0
	X ANY AUTO ALL OWNED SCHEDULED			*:			BODILY INJURY (Per person)	\$	
	AUTOS AUTOS					2	BODILY INJURY (Per accident)	\$	
ł	HIRED AUTOS AUTOS						PROPERTY DAMAGE (Per accident)	\$	
+	× Comp/Collision						\$100 ded Comp	\$	Comp/Collisi
ł	X UMBRELLA LIAB X OCCUR EXCESS LIAB			CUP2583T455	3/7/12	3/7/13	EACH OCCURRENCE	\$	4,000,0
ł	DED X RETENTION \$ 10,000						AGGREGATE	\$\$	4,000,0
	WORKERS COMPENSATION AND EMPLOYERS' LIABILITY			UB2584T347	3/7/12	3/7/13	X WC STATU- TORY LIMITS ER		
	ANY PROPRIETOR/PARTNER/EXECUTIVE	N/A		Covered States: WV & VA	, in the	.[	EL. EACH ACCIDENT	\$	1,000,00
	(Mandatory in NH)						EL. DISEASE - EA EMPLOYEE	\$	1,000,00
	If yes, describe under DESCRIPTION OF OPERATIONS below						E.L. DISEASE - POLICY LIMIT	\$	1,000,00
	Professional (Claims Made) Pollution Liability			PPL018828-12-05 PPL018828-12-05	3/15/12 3/15/12	3/7/13 3/7/13	3,000,000/\$10,000 ded. 3,000,000/\$5,000 ded.		
	UPTION OF OPERATIONS / LOCATIONS / VEHICL ence of Coverage	es (a	ttach A	CORD 101, Additional Remarks Sched	ule, If more space is	required}	а 14		·· · ·
	000 B								
			ø	ě – Z					
	a	3		•		640 2	e		
R	TIFICATE HOLDER		4	CAN	CELLATION				
vid	ence of Coverage		•	TH	OULD ANY OF T E EXPIRATION CORDANCE WIT	DATE THE	SCRIBED POLICIES BE CA REOF, NOTICE WILL B PROVISIONS.	NCELLE E DELI	D BEFORE VERED IN
3	2 2 2 2 2 2 2 2 2 2 2 2 2 2 2 2 2 2 2					•			
					ORIZED REPRESEN				

	Post Office B	of Administrati Division aton Street Ea	ast	Г	SBET		TTENTION OF:
	F <b>Q COPY</b> E NAME/ADDRE testa & Asso 12 MacCorkle arleston, WV	ciates, Avenue,	126	DEPART OFFICE 601 57		SE	26-0499
DATE PRINT	ED TER	ims of sale	ŚHIP VIA		F.O.B,		FREIGHT TERMS
01/30/		0010		BID OPE	NING TIME	01:	30PM
BID OPENING DATE:	03/22/ QUANTITY	UOP CAT NO					<b>ÁMOUNT</b>
0001	1 LILBERN PRIT	JB T HIGHWA	906-29 LL DESIGN				

#### EXPRESSION OF INTEREST

THE WEST VIRGINIA PURCHASING DIVISION, FOR THE AGENCY, THE WEST VIRGINIA DEPARTMENT OF ENVIRONMENTAL PROTECTION, IS SOLICITING EXPRESSIONS OF INTEREST FOR PROFESSIONAL ENGINEERING DESIGN SERVICES AND CONSTRUCTION MONITORING SERVICES AT THE LILBERN PRITT HIGHWALL PROJECT IN BARBOUR COUNTY, WEST VIRGINIA, PER THE FOLLOWING BID REQUIREMENTS AND ATTACHED SPECIFICATIONS.

BANKRUPTCY: IN THE EVENT THE VENDOR/CONTRACTOR FILES FOR BANKRUPTCY PROTECTION, THE STATE MAY DEEM THIS CONTRACT NULL AND VOID, AND TERMINATE SUCH CONTRACT WITHOUT FURTHER ORDER.

ANY INDIVIDUAL SIGNING THIS BID IS CERTIFYING THAT: (1) HE OR SHE IS AUTHORIZED BY THE BIDDER TO EXECUTE THE BID OR ANY DOCUMENTS RELATED THERETO ON BEHALF OF THE BIDDER, (2) THAT HE OR SHE IS AUTHORIZED TO BIND THE BIDDER IN A CONTRACTUAL RELATIONSHIP, AND (3) THAT THE BIDDER HAS PROPERLY REGISTERED WITH ANY STATE AGENCIES THAT MAY REQUIRE REGISTRATION.

	SEE REVERSE SIDE FOR	TERMS AND C	ONDITION	\$		1		
SIGNATURE	Luno	TELEPHONE			DATE	March	22,	2012
TITLE Vice President	FEIN 311509066			ADDRESS CH	10715			BOVE

WHEN RESPONDING TO RFQ, INSERT NAME AND ADDRESS IN SPACE ABOVE LABELED 'VENDOR'

		Purchasing D 2019 Washin Post Office B	of Administratio Division gton Street Eas	st	GUY I	DEP15 DEP15 ADDRESSCOR NISBET 558-880	596	2 2 25 TO ATTENTION OF	
	Potes 7012	COPY NAME/ADDRE sta & Assoc MacCorkle leston, WV	ciates, In Avenue, S	P	DEPAN OFFI 601 CHAR	RONMENT RTMENT CE OF A 57TH ST LESTON, 304	OF ML&R REET SE WV		
0 BID OPEN	DATE PRINTED 1/30/20 ING DATE: NE		MS OF SALE	SHIP VIA	BID O	and dealers and	D.B. TIME PRICE	FREIGHT TERM	19

			CALL AND AND A										1
	*****	THIS	IS	тне	EN	0 OF	RFQ	DEP15	596	*****	TOTAL:		_
										•			
1													
	1												
						TEPTP	THEFT	SPRIM THE S	ONO TO				
SIGNATURE	$\langle \rangle$	9	R			VERSE	BIDE FOR	TERMS AND C	304)	342-14	DATE	March 22, 2012	200000
TITLE	Jana		EIN	2115		66				ADDRE		S TO BE NOTED ABOVE	
Vice H	President		TOF	3115 FO II	VSEF	T NA		ADDRESS	S IN S	PACE ABO	VE LABEL	ED 'VENDOR'	

٠

## STATE OF WEST VIRGINIA **Purchasing Division PURCHASING AFFIDAVIT**

West Virginia Code §5A-3-10a states: No contract or renewal of any contract may be awarded by the state or any of its political subdivisions to any vendor or prospective vendor when the vendor or prospective vendor or a related party to the vendor or prospective vendor is a debtor and the debt owed is an amount greater than one thousand dollars in the aggregate.

#### DEFINITIONS:

"Debt" means any assessment, premium, penalty, fine, tax or other amount of money owed to the state or any of its political subdivisions because of a judgment, fine, permit violation, license assessment, defaulted workers' compensation premium, penalty or other assessment presently delinquent or due and required to be paid to the state or any of its political subdivisions, including any interest or additional penalties accrued thereon.

"Debtor" means any individual, corporation, partnership, association, limited liability company or any other form or business association owing a debt to the state or any of its political subdivisions. "Political subdivision" means any county commission; municipality; county board of education; any instrumentality established by a county or municipality; any separate corporation or instrumentality established by one or more counties or municipalities, as permitted by law; or any public body charged by law with the performance of a government function or whose jurisdiction is coextensive with one or more counties or municipalities. "Related party" means a party, whether an individual, corporation, partnership, association, limited liability company or any other form or business association or other entity whatsoever, related to any vendor by blood, marriage, ownership or contract through which the party has a relationship of ownership or other interest with the vendor so that the party will actually or by effect receive or control a portion of the benefit, profit or other consideration from performance of a vendor contract with the party receiving an amount that meets or exceed five percent of the total contract amount.

EXCEPTION: The prohibition of this section does not apply where a vendor has contested any tax administered pursuant to chapter eleven of this code, workers' compensation premium, permit fee or environmental fee or assessment and the matter has not become final or where the vendor has entered into a payment plan or agreement and the vendor is not in default of any of the provisions of such plan or agreement.

Under penalty of law for false swearing (West Virginia Code §61-5-3), it is hereby certified that the vendor affirms and acknowledges the information in this affidavit and is in compliance with the requirements as stated.

## WITNESS THE FOLLOWING SIGNATURE

Vendor's Name: Potesta & Associat Authorized Signature:	es, IncDate:DAte:DAte:DAte:DAte:
State of West Virginia	
County of Kanawha , to-wit:	
Taken, subscribed, and sworn to before me this 22 da	y of, 20 <u>12</u> .
My Commission expires February 14	
AFFIX SEAL HERE	NOTARY PUBLIC Shonda Rtenson
OFFICIAL SEAL STATE OF WEST VIRGINIA NOTARY PUBLIC Rhonda L. Henson 1978 Wolf Pen Drive Charleston, WV 25312 My Commission Expires Feb. 14, 2014	Purchasing Affidavit (Revised 12/15/09)

WEST AMT. C	ST VIRGINIA DEPARTMENT CONSULTANT CONFIDENTIAL	ENVIRONMENTAL	PROTECTION QUESTIONNAIRE Attachment "B"
PROJECT NAME Lilbern Pritt Highwall	DATE (DAY, M	дк) 1, 2012	FEIN 311509066
	2. HOME OFFICE BU 7012 MacCori	SINESS ADDRESS kle Åvenue, <i>SE</i> West Virginia 25304	3. FORMER FIRM NAME N/A
	5. ESTABLISHED (YEAR) 1997	TYPE OWNERSHIE Individual	ion 6a. WV REGISTERED DBE (Disadvantaged Business Enterprise) NO
CE:	ADDRESS/ TELEPHONE/ PERSON	IN CHARGE/ NO. AML DE 4) 342-1400 / Dana L.	SIGN PERSONNEL EACH OFFICE Burns / 87
7012 MacCOTKIE AVENUE, 24, UNALLESCON, 8. NAMES OF PRINCIPAL OFFICERS OR MEMBERS Ronald R. Potesta, President Dana L. Burns, Vice President and Trea	OF FIRM surer	. NAME, TITLE, & N/A	TELEPHONE NUMBER - OTHER PRINCIPALS
9. PERSONNEL BY DISCIPLINE	סווכ		
16       ADMINISTRATIVE         ARCHITECTS         10       BIOLOGIST         8       CADD OPERATORS         1       CHEMICAL ENGINEERS         17       CIVIL ENGINEERS         17       CIVIL ENGINEERS         6       CONSTRUCTION INSPECTORS         1       DESIGNERS         1       DESIGNERS	3ECOLOGISTS1ECONOMISTSELECTRICAL ENGINEERS1ENVIRONMENTAL ENGINEERS3GEOLOGISTS4HISTORIANS1HYDROLOGISTS1TOXICOLOGIST	1       LANDSCAPE       ARCHJ         1       MECHANICAL       ENGJ         2       MINING       ENGINE         2       PHOTOGRAMMETRIS       URBAN         1       SANITARY       ENGINE         3       SOILS       ENGINEERS         2       SPECIFICATION       V         7       ENVIRONMENTAL       V	TFECTS <u>1</u> STRUCTURAL ENGINEER INEERS <u>10</u> SURVEYORS ERS <u>1</u> TRANSPORTATION ENGINEERS STS <u>1</u> INFORMATION TECHNOLOGIST N/REGIONAL <u>1</u> SAFETY/INDUSTRIAL HYGIENE SERS <u>2</u> CHEMIST STRIAL HYGIENE STRIAL HYGIENE STRIAL HYGIENE STRIAL STRIAL HYGIENE STRIAL STRIAL HYGIENE
NUMBER OF WV REGI other than Civil ise and perform t	STERED PROFESSIONAL ENGINE and Mining must provide su his type of work.		11 102 TOTAL PERSONNEL that qualifies them to
10. HAS THIS JOINT-VENTURE WORKED TOGETHER	KED TOGETHER BEFORE?	T XES INO N	N/A

11. OUT? 7 KEY CONSULTANTS/SUB-CONSULTANTS Ques Junaire".	ANTICIPATED TO USED. Attach	"AML Consultant Confidential Quali ation
NAME AND ADDRESS: Divital Graphic Manufact	SPECIALTY:	WORKED WITH BEFORE
Utguar Oraphic Mapping 172 Imboden Drive, Suite 13 Winchester, Virginia 22603	Aerial Photography and Mapping	<u>X</u> Yes No
NAME AND ADDRESS:	SPECIALTY:	WORKED WITH BEFORE
Brushy Fork Road Bridgeport, West Virginia 26330	Environmental and Coal Related Laboratory	X Yes
		NO
NAME AND ADDRESS: Test Boring Services	SPECIALTY:	WORKED WITH BEFORE
140 Mong Road Scenery Hill, Pennsylvania 15360	Soil and Rock Boring	X Yes
		No
NAME AND ADDRESS: CTL of WV. Inc.	SPECIALTY:	WORKED WITH BEFORE
510 C Street South Charleston. West Virginia 25303	Soils and Concrete Testing	<u>X</u> Yes
		No
NAME AND ADDRESS:	SPECIALTY:	WORKED WITH BEFORE
		Yes
		No
NAME AND ADDRESS:	SPECIALTY:	WORKED WITH BEFORE
		Yes
		No
NAME AND ADDRESS:	SPECIALTY:	WORKED WITH BEFORE
		Yes
NAME AND ADDRESS:	SPECIALTY:	WORKED WITH BEFORE
		Yes
NAME AND ADDRESS:	SPECIALTY:	WORKED WITH BEFORE
		Yes
		No

<ul> <li>NO</li> <li>B. Is your firm experienced in Soil Analysis?</li> <li>B. Is your firm experienced in Soil Analysis?</li> <li>Description and Number of Frojects: POTESTA's staff is experienced in all aspects of soil analysis, projects involving soil science, including slope stability and revegeration. FORESTA is projects involving soil science, including slope stability and revegeration. FORESTA is projects involving soil science, including slope stability and revegeration. FORESTA is projects involving soil science, including slope stability and revegeration. FORESTA is projects involving soil science in soil analysis as it relates to this project. POTESTA's principal engineers have experienced in soil analysis as it relates to the involved matrials to generate acidity, and analysis of coal refuse the potential of revergetation requirements, acid-base accounting of rock samples to evaluate the potential of restorated materials to generate acidity, and analysis of coal refuse to determine the potential of restorated materials to generate acidity, and analysis of coal refuse to determine the potential of restorated materials to generate acidity, and analysis of coal refuse to determine the potential of restorated materials to generate acidity, and analysis of coal refuse the potential of restorated materials to generate acidity, and analysis of coal refuse the potential of restorated materials to generate acidity, and analysis of coal refuse the potential of restorates the potential of restorated materials to generate acidity and brances?</li> <li>No</li> <li>C. Is your firm produce its own Aerial Photography and Develop contour mapping for use with determine the runoy of stables channes, unducts; and materials and revelopment projects in the timolycol sizing channels, unducts; and materials and the staff fourthely development projects in the stable channe, which develop the contour mapping development, but complete the ground control nestorance mapping development, but complete the</li></ul>
five years. NO

E Is your firm experienced in domestic waterline 'ssign? (Include any experience your firm has in evaluation of aquifer degradation as a result mining.) VES Description and Number of Projects: POTESTA's staff is exceptionally experienced at domestic waterline design. POTESTA's staff has worked on waterline designs and water treatment plant designs for municipalities, WVDEP AML, and private utilities. POTESTA's staff includes one project manager, Terence C. Moran, PE, who has managed design of numerous AML waterlines, including terest manager, terence C. Moran, PE, who has managed design of numerous AML waterlines, including contanger, terest statest and 30+ mile/2,800 GPM Water Treatment Plant Mill Creek Regional Water Supply project. We are also exceptionally well qualified to evaluate aquifer degradation, including aquifer degradation by AML sites. Our staff has worked on 80+ evaluations of aquifer degradation. POTESTA has performed over 40 water line design projects totaling several hundred miles of installed water line.	NO F. Is your firm experienced in Acid Mine Drainage Evaluation and Abatement Design?	YES Description and Number of Projects: POTESTA has completed numerous projects addressing acid mine drainage evaluation and abatement design. POTESTA's staff has worked on 30+ projects involving AMD evaluation and 10+ projects involving AMD abatement design. In both cases, many of the projects involved AML sites. We have worked extensively with Anker Energy, Dominion Generation, and the WVDOH, among others with acid-base accounting evaluations and the subsequent development of plans to prevent/abate AMD generation. Additionally, we worked extensively with Elk Run Coal Company to devise a plan to limit AMD generation and to treat the remaining AMD.	ON	
--	---	--	----	--

AL HISTORY STATEMENT OF	PRINCIPALS AND ASSOCIATE ESPON	ESPONSIBLE FOR AML PROJECT DESIGN (Furnish compl-	(Furnish compl.
date jut keep to essentials)			
NAME & TITLE (Last, First, Middle Int.)		YEARS OF EAFERIENCE	VEADS OF DOMFSTIC
	YEARS OF AML DESIGN EXPERIENCE:	YEARS OF AML RELAIEU DESIGN EXPERIENCE:	
Vice President	22	31	EXPERIENCE: 20
Brief Explanation of Responsibilities	S		
Mr. Burns will serve as principal-in-charge Mr. Burns has served as the project manager 1986 through 1997, totaling over 60 projects project will be identified. He will coordin	0 0	exp red wes	perience with AML type projects. contracts for WVDEP, AML from to efficiently complete this st Virginia.
EDUCATION (Degree, Year, Specialization) MS, 1979, Civil Engineering with F BS, 1978, Civil Engineering	ation) with Environmental Engineering Emphasis	Emphasis	
NUSTRONT TN PROFESSIONAL ORGANIZATIONS	LONS	REGISTRATION (Type, Year, Sta	State)
MEMBERSHIF IN FROME COAL Association West Virginia Coal Association American Society of Civil Engineers West Virginia Association of Consulting Engineers	s lting Engineer	PE, 1985, WV PS, 1995, WV	
American Consulting Engineering Counci	TUNO	DESDONSTRIF FOR AML DROTFCT DESIGN	(Furnish complete
13. PERSONAL HISTORY STATEMENT OF PKINCLPAUS Asts hut been to essentials)	AND ASSUCTATES		
A BTET D		YEARS OF EXPERIENCE	
NAME & IIILE (Last, Filst, Middle III) Kiser, D. Mark Chief Rndineer	YEARS OF AML DESIGN EXPERIENCE: 19	YEARS OF AML RELATED DESIGN EXPERIENCE: 26	YEARS OF DOMESTIC WATERLINE DESIGN EXPERIENCE: 20
Brief Explanation of Responsibilities			
As Chief Engineer, with significant experidrainage channelization, he will serve as QA/QC for the various draft submissions ar	experience in coal refuse we as a project manager. ons and final construction	stabilization design and mine portal closures and Mr. Kiser will also provide constructability reviews documents.	rtal closures and tructability reviews and
EDUCATION (Degree, Year, Specialization)	tion)		
BS, 1984, Civil Engineering			
MEMBERSHIP IN PROFESSIONAL ORGANIZATIONS	SNOLL	REGISTRATION (Type, Year, State) PE, 1990, WV PE, 1998, IN PE, 1998, SC Licensed Remediation Specialist,	State) 1 Specialist, 1998, WV

13. PER 'AL HISTORY STATEMENT OF PRI dat, nut keep to essentials)	PRINCIPALS AND ASSOCIATE ESPON	ESPONSIBLE FOR AML PROJECT DESIGN (Furnish compl'	I (Furnish comple
		YEARS OF EXPERIENCE	
Terence C.	YEARS OF AML DESIGN EXPERIENCE: 18	AML CE:	YEARS OF DOMESTIC WATERLINE DESIGN EXPERIENCE: 21
TOTT STIT TOTTO			
Brief Explanation of Responsibilities	10		
Mr. Moran will serve as project manager subconsultants. Mr. Moran has served a between 1989 and 1999. More recently, l including water studies and reclamation will also serve as one of the principal		c coordinating interaction between the WVDEP, design team members, and is a project engineer/project manager for over 60 AML projects in West Virginia he has served as principal engineer and project manager for WVDEP-AML projects plans. He will set the schedule and ensure it is met on a weekly basis. He designers of the reclamation design solution.	e WVDEP, design team members, and for over 60 AML projects in West Virginia and project manager for WVDEP-AML projects ansure it is met on a weekly basis. He solution.
EDUCATION (Degree, Year, Specialization)	ion)		
MS, 1989, Civil Engineering BS. 1987. Civil Engineering			
P IN PROFESSI	SNOI	REGISTRATION (Type, Year, S	State)
American Society of Civil Engineers	neers	PE, 1996, WV PE, 1998, VA	
13. PERSONAL HISTORY STATEMENT OF PRI data but keep to essentials)	PRINCIPALS AND ASSOCIATES RESPON	RESPONSIBLE FOR AML PROJECT DESIGN	N (Furnish complete
TTTT F ITSCH Biv		YEARS OF EXPERIENCE	
X IIIII (1994)	YEARS OF AML DESIGN EXPERIENCE:	YEARS OF AML RELATED DESIGN	YEARS OF DOMESTIC WATERLINE DESIGN
Taylor, Patrick A. Senior Engineer	20	20	EXPERIENCE: 15
Brief Explanation of Responsibilities	ß		
Mr. Taylor will serve as a project engineer, including technical specifications, bid forms, and cost estimates consisting of emergency slide remediation, refuse fill slurry pond reclamation. Mr. Taylor also served as a surface mining permitting, design and reclamation.	includi t estime efuse fi rved as ation.	ng completing field work, design, and prefites. Mr. Taylor has project engineer experia and slurry pond reclamation, abandoned a branch manager for a private consulting	design, and preparation of drawings, ect engineer experience in AML projects ttion, abandoned portal closures, and .vate consulting firm responsible for
EDUCATION (Degree, Year, Specialization)	ion)		
MS, 2006, Engineering Management BS, 1988, Civil Engineering	nt		
MEMBERSHIP IN PROFESSIONAL ORGANIZATIONS	SNOI	REGISTRATION (Type, Year, S	State)
American Society of Civil Engineering	neering	PE, 1994, WV	

13. PERLUJAL HISTORY STATEMENT OF PRI data but keep to essentials)	PRINCIPALS AND ASSOCIATEL LESPON	LESPONSIBLE FOR AML PROJECT DESIGN	(Furnish comple
		YEARS OF EXPERIENCE	
Gandee, Jason G. Project Engineer	YEARS OF AML DESIGN EXPERIENCE: 2+	YEARS OF AML RELATED DESIGN EXPERIENCE: 2	YEARS OF DOMESTIC WATERLINE DESIGN EXPERIENCE:
 Brief Explanation of Responsibilities	v)		
As project engineer, Jason will field verify evaluate soil borrow areas, perform hydrolog: specifications. Mr. Gandee has worked on fiv	project mapping, ic and hydraulic d ve AML projects ov	y, acquire utility information, develop c design calculations, develop contract over the last year.	develop grading plans, contract drawings and
EDUCATION (Degree, Year, Specialization)	ion)		
BS, 2007, Civil Engineering Tec	Technology		
MEMBERSHIP IN PROFESSIONAL ORGANIZATIONS	IONS	REGISTRATION (Type, Year, Sta	State)
<ol> <li>PERSONAL HISTORY STATEMENT OF PRI data but keep to essentials)</li> </ol>	PRINCIPALS AND ASSOCIATES RESPON	RESPONSIBLE FOR AML PROJECT DESIGN	(Furnish complete
NAME & TITLE (Last, First, Middle Int.)		YEARS OF EXPERIENCE	
Potesta, Ronald R. President	YEARS OF AML DESIGN EXPERIENCE:	YEARS OF AML RELATED DESIGN EXPERIENCE:	YEARS OF DOMESTIC WATERLINE DESIGN EXPERIENCE:
Brief Explanation of Responsibilities			
As President, Mr. Potesta directs the WVDEP.	full resources of the	firm to meet the complete requirements	ents of this project for
EDUCATION (Degree, Year, Specialization)	ion)		
MS, 1975, Economics with a Concent BS, 1971, Business Administration	Concentration in Mineral Economics, tration	cs, Econometrics, and Micro Economics	conomics
MEMBERSHIP IN PROFESSIONAL ORGANIZATIONS Commissioner, Ohio River Valley Water Sani Commission; Board of Directors, WV Chapter Conservancy; National Institute for Chemic Environmental Institute; WV Manufacturers	IONS Y Water Sanitation , WV Chapter of the Nature e for Chemical Studies; WV nufacturers Association	REGISTRATION (Type, Year, Sta	State)

ATTENDA CTATEMENT OF PRINCIPALS AND ASSOCIATES	ESPONSIBLE FOR AML PROJECT DESIGN	(Furnish comple d
s)		
TTLE (Last, Fir	YEARS OF EXPERIENCE YEARS OF AML RELATED DESIGN	YEARS OF DOMESTIC
10 I.	EXPERIENCE:	
Brief Explanation of Responsibilities		
Dr. McCoy will serve as a back-up principal-in-charge. In additi natural science division of the company. He will coordinate requ completion of this reclamation design.	ırge. In addition, Dr. McCoy manages the ent coordinate required environmental support se	entire environmental and c services for the
EDUCATION (Degree, Year, Specialization)		
PhD, 1981, Aquatic Ecology MS, 1974, Biological Science BS, 1972, Zoology		
MEMBERSHIP IN PROFESSIONAL ORGANIZATIONS	REGISTRATION (Type, Year, St	State)
13. PERSONAL HISTORY STATEMENT OF PRINCIPALS AND ASSOCIATES RESPO data but keep to essentials)	RESPONSIBLE FOR AML PROJECT DESIGN	I (Furnish complete
	YEARS OF EXPERIENCE	
	YEARS OF AML RELATED DESIGN EXPERIENCE: 20	YEARS OF DOMESTIC WATERLINE DESIGN EXPERIENCE: 12
Brief Explanation of Responsibilities		
Mr. Grose will coordinate the drilling and geotechnical analysis for sites for soil cover, and investigation and design of solutions for s recommendations for mine seals.	slope stability design, ubsurface hydrogeology w	identification of borrow rithin the deep mines and
EDUCATION (Degree, Year, Specialization)		
MS, 1990, Geological Engineering BS, 1988, Civil Engineering		
IONAL ORGANI	REGISTRATION (Type, Year, State)	State) Snecialist 1998. WV
Association of Engineering Geology Society of American Military Engineers	LICENSEQ KEMEGIALITON	

HISTORY STATEMENT OF	PRINCIPALS AND ASSOCIATE. ESPON	LESPONSIBLE FOR AML PROJECT DESIGN (Furnish comple	(Furnish comple
data but keep to essentials)			
NAME & TITLE (Last, First, Middle Int.)		YEARS OF EXPERIENCE	
	YEARS OF AML DESIGN EXPERIENCE:	YEARS OF AML RELATED DESIGN	YEARS OF DOMESTIC WATTERLINE DESIGN
Ammirato, Vincent J. Senior Engineer	я	LAFERLENCE:	EXPERIENCE: 8
Brief Explanation of Responsibilities	S		
Mr. Ammirato will provide structural Columbia Gas in plant design and pip this project may have.	ride structural engineering that may be required for this design and pipeline distribution will be well suited for	ed for this project. His suited for the possible s	: extensive background with structural requirements
EDUCATION (Degree, Year, Specialization)	cion)		
BS, 1970, Civil Engineering			
MEMBERSHIP IN PROFESSIONAL ORGANIZATIONS	SNOT	REGISTRATION (Type, Year, Stu PE, 1980, WV PE, 1992, PA	State)
		1992, 1993,	
13. PERSONAL HISTORY STATEMENT OF PR data but keep to essentials)	PRINCIPALS AND ASSOCIATES RESPO	RESPONSIBLE FOR AML PROJECT DESIGN	(Furnish complete
		YEARS OF EXPERIENCE	
atric. Engin	YEARS OF AML DESIGN EXPERIENCE: 6	YEARS OF AML RELATED DESIGN EXPERIENCE: 12	YEARS OF DOMESTIC WATERLINE DESIGN EXPERIENCE: 4
Brief Explanation of Responsibilities	S		
re as a project m refuse piles,	engineer and has extensive exper mine drainage, and subsidence p	censive experience on WVDEP, AML projects, havin subsidence projects in the early to mid-1990's.	having served as a 990's.
EDUCATION (Degree, Year, Specialization)	cion)		
vil Engineering vil Engineering	(Geotechnical)		
MEMBERSHIP IN PROFESSIONAL ORGANIZATIONS	LIONS	REGISTRATION (Type, Year, St	State)
		PE, 1997, WV	

13. PEK. MAL HISTORY STATEMENT OF PRI data but keep to essentials)	PRINCIPALS AND ASSOCIATE. AESPONSIBLE	ISIBLE FOR AML PROJECT DESIGN (Furnish compl.	(Furnish compl. e
NAME & TTTLE (Last First Middle Int.)		YEARS OF EXPERIENCE	
	YEARS OF AML DESIGN EXPERIENCE:	YEARS OF AML RELATED DESIGN	YEARS OF DOMESTIC
Kohler, Dennis J. Staff Scientist	σ	SKFEKLENCE: 36	EXPERIENCE:
Brief Explanation of Responsibilities	- w		
Mr. Kohler will serve as a project scie extensive experience with the coal mini responsible for reclamation of surface	ntist for issues ng, having worked operations for ov	regarding reclamation, including revegetation. Mr. I for the coal industry for numerous years and being rer 15 years.	etation. Mr. Kohler has ars and being directly
EDUCATION (Degree, Year, Specialization)	ion)		
BS, 1977, Environmental Science	e and Resource Management		
MEMBERSHIP IN PROFESSIONAL ORGANIZATIONS	SNOI	REGISTRATION (Type, Year, St	State)
13. PERSONAL HISTORY STATEMENT OF PR. data but keep to essentials)	PRINCIPALS AND ASSOCIATES RESPON	RESPONSIBLE FOR AML PROJECT DESIGN	(Furnish complete
		YEARS OF EXPERIENCE	
Litwinowicz, Senior Scien	YEARS OF AML DESIGN EXPERIENCE:	YEARS OF AML RELATED DESIGN EXPERIENCE: 30	YEARS OF DOMESTIC WATERLINE DESIGN EXPERIENCE:
Brief Explanation of Responsibilities	S		
	ect geologist, including obsei	including observation of subsurface exploration activities	tion activities and
assistance on evaluation of other georogic activities			
EDUCATION (Degree, Year, Specialization)	cion)		
BS, 1980, Geology and Mineralogy	ХБо		
MEMBERSHIP IN PROFESSIONAL ORGANIZATIONS	IONS	REGISTRATION (Type, Year, St	State)
American Association of Petroleum Geologists	leum Geologists	Certified Petroleum Geologist,	ologist, 1984

HISTORY STATEMENT OF	PRINCIPALS AND ASSOCIATE. AESPON	RESPONSIBLE FOR AML PROJECT DESIGN	(Furnish compl. e
data but		VEADS OF EXPERIENCE	
NAME & TITLE (Last, First, Middle Int.)	VEARS OF AML DESIGN EXPERIENCE:	H	YEARS OF DOMESTIC
Dawson, Victor M. Survey Supervisor		EXPERIENCE: 28	WATERLINE DESIGN EXPERIENCE: 12
Brief Explanation of Responsibilities			
Mr. Dawson will coordinate required su topographic surveys, boundary surveys significant existing drainage courses and create topographic mapping for AMI	urveying for aerial m and/or property and not clearly defined i projects.	if needed, establish survey of boring loca mapping. Mr. Dawson v	<pre>I, establish construction benchmarks, i boring locations and profiling Mr. Dawson will reduce survey data</pre>
EDUCATION (Degree, Year, Specialization)	ion)		
AS, 1983, Surveying			
MEMBERSHIP IN PROFESSIONAL ORGANIZATIONS	SNOI	REGISTRATION (Type, Year, Stu	State)
American Congress Surveying and Mapping American Congress Surveying and Mapping West Virginia Association of Land Surve North Carolina Society of Surveyors South Carolina Society of Surveyors	g and Mapping of Land Surveyors Surveyors Surveyors	PS, 1988, NC PS, 1989, SC PS, 1993, WV	
HISTORY STATEMENT OF	PRINCIPALS AND ASSOCIATES RESPONSIBLE	NSIBLE FOR AML PROJECT DESIGN	(Furnish complete
data but		YEARS OF EXPERIENCE	
NAME & TITLE (Last, First, Middle int.) Sankoff, Michael B. CADD Designer/Supervisor	YEARS OF AML DESIGN EXPERIENCE: 10	YEARS OF AML RELATED DESIGN EXPERIENCE: 23	YEARS OF DOMESTIC WATERLINE DESIGN EXPERIENCE: 12
Drief Prolanation of Responsibilities	ŭ		
ankoff will provide the CADD y data to provide sufficient	support in preparation of construction drawings mapping to complete the design.	ruction drawings for the project.	ect. He will reduce
EDUCATION (Degree, Year, Specialization)	ion)		
BS, 1987, Industrial Management AS, 1986, Drafting and Design Eng AS, 1986, Mechanical Engineering	l Management and Design Engineering Technology l Engineering Technology		
MEMBERSHIP IN PROFESSIONAL ORGANIZATIONS	SNOL	REGISTRATION (Type, Year, St	State)

		NUTSAG WOALOAG DAR GOG GIGINOUS	(Envieh comple
13. PERLUNAL HISTORY STATEMENT OF PRI data but keep to essentials)	PRINCIPALS AND ASSOCIATES JESPON	NETER FOR WIT FRONT TESTON	- Auron Institution IV
C TTTT (Tact Div		YEARS OF EXPERIENCE	
TABL' FILSC' MITCHIN	YEARS OF AML DESIGN EXPERIENCE:	YEARS OF AML RELATED DESIGN	YEARS OF DOMESTIC WATTERLINE DESTGN
Ammirato, Robert J. Engineer	4	7 7	EXPERIENCE: 7
Brief Explanation of Responsibilities	ω		
Mr. Ammirato will serve as a project engine calculations, layout, drawing preparation, work. He has extensive experience in wate Mr. Ammirato was the project engineer on ou	neer for the project 1, design, technical cer supply and waste our Borderland (Mati	ies will incl forms, cost € permitting,	ude hydraulic stimates, and field and regulations.
EDUCATION (Degree, Year, Specialization)	ion)		
BS, 1999, Mechanical Engineering	Бц		
MEMBERSHIP IN PROFESSIONAL ORGANIZATIONS	SNOI	REGISTRATION (Type, Year, St	State)
		PE, 2010, WV	
HISTORY STATEMENT OF	PRINCIPALS AND ASSOCIATES RESPONSIBLE	NSIBLE FOR AML PROJECT DESIGN	(Furnish complete
data but keep		YEARS OF EXPERIENCE	
NAME & TLTLE (Last, First, Midale Line.)	YEARS OF AML DESIGN EXPERIENCE:	YEARS OF AML RELATED DESIGN	YEARS OF DOMESTIC
Kinder, Kenneth K. Staff Engineer	4	EXFERTENCE:	EXPERIENCE: 6
Brief Explanation of Responsibilities	- vi		
Mr. Kinder has extensive experience coal ash disposal facilities and pre	experience in hydrologic and hydraulic d ies and preparation of cost estimates.	design as well as subsurface $\epsilon$	subsurface explorations, design of
EDUCATION (Degree, Year, Specialization)	ion)		
BS, 2003, Civil Engineering			
MEMBERSHIP IN PROFESSIONAL ORGANIZATIONS	SNOI	REGISTRATION (Type, Year, St	State)
		PE, 2008, WV	

13. PEK. MAL HISTORY STATEMENT OF PRI data but keep to essentials)	PRINCIPALS AND ASSOCIATE. AESPON	AESPONSIBLE FOR AML PROJECT DESIGN (Furnish comple	(Furnish complete
NAME & TITLE (Last, First, Middle Int.)		YEARS OF EXPERIENCE	
	YEARS OF AML DESIGN EXPERIENCE:	YEARS OF AML RELATED DESIGN	YEARS OF DOMESTIC
Smith, Jarrett M. Staff Engineer	Ω	L	EXPERIENCE: 7
Brief Explanation of Responsibilities	Ŋ		
Mr. Smith has been involved extensively with preparation of NPDES stormwater construction grading plans and quantity/cost estimates. I AML project.	>	development of hydrologic and hydraulic calculations including permits. He also has significant expertise in the development (r. Smith was the project engineer on our Taylorville (Cantrell)	ns including e development of site le (Cantrell) Drainage
EDUCATION (Degree, Year, Specialization)	ion)		
BS, 2002, Civil Engineering			
MEMBERSHIP IN PROFESSIONAL ORGANIZATIONS	SNOI	REGISTRATION (Type, Year, Stu	State)
National Society of Professional Engineers	al Engineers	PE, 2008, WV	
13. PERSONAL HISTORY STATEMENT OF PRI data but keep to essentials)	PRINCIPALS AND ASSOCIATES RESPONSIBLE	NSIBLE FOR AML PROJECT DESIGN	(Furnish complete
NAME & TITLE (Last, First, Middle Int.)		YEARS OF EXPERIENCE	
Burns, Brian L. Staff Engineer	YEARS OF AML DESIGN EXPERIENCE: 2	YEARS OF AML RELATED DESIGN EXPERIENCE: 4	YEARS OF DOMESTIC WATERLINE DESIGN EXPERIENCE: 6
Brief Explanation of Responsibilities	ŝ		
Mr. Burns has extensive experience with site handling and treatment.	rith site grading plans and stormwater management.	Не	also has experience with AMD
EDUCATION (Degree, Year, Specialization)	ion)		
BS, 2004, Civil Engineering			
MEMBERSHIP IN PROFESSIONAL ORGANIZATIONS	SNOL	REGISTRATION (Type, Year, St.	State)
		PE, 2009, WV	

	PALS AND ASSOCIATE. AESPONSIBLE	SIBLE FOR AML PROJECT DESIGN	(Furnish complet
data but keep to essentials)			
LTLE (Last. Fir		YEARS OF EXPERIENCE	
	OF AML DESIGN EXPERIENCE:	YEARS OF AML RELATED DESIGN	YEARS OF DOMESTIC WATTERLINE DESIGN
Griffith, Chad Staff Engineer	1	E EVERNED:	EXPERIENCE: 6
Brief Explanation of Responsibilities			
Mr. Griffith has extensive experience with mine plans and permitting.	site grading plans and	stormwater management. He a	also has experience with
EDUCATION (Degree, Year, Specialization)			
BS, 2004, Civil Engineering			
MEMBERSHIP IN PROFESSIONAL ORGANIZATIONS		REGISTRATION (Type, Year, St.	State)
		PE, 2009, WV	
	IPALS AND ASSOCIATES RESPONSIBLE	ISIBLE FOR AML PROJECT DESIGN	(Furnish complete
adra Dur Accy co		YEARS OF EXPERIENCE	
Drinkard, William F. III Senior Engineer	OF AML DESIGN EXPERIENCE: 7	YEARS OF AML RELATED DESIGN EXPERIENCE: 30	YEARS OF DOMESTIC WATERLINE DESIGN EXPERIENCE: 10
Brief Explanation of Responsibilities			
Mr. Drinkard will serve as a project engineer and he areas, mine facility construction utilities, access Mr. Drinkard will prepare NPDES permit applications drainage calculations.	serve as a project engineer and has extensive coal ty construction utilities, access roads, drainage c prepare NPDES permit applications for construction ons.	: and has extensive coal industry design experience in access roads, drainage controls, and portal closings. :ations for construction activities and other required	e in refuse disposal ngs. In addition, ired storm and mine
EDUCATION (Degree, Year, Specialization)			
MS, 2003, Environmental Engineering MBA, 1981, Business Administration BS, 1980, Mining Engineering	n		
MEMBERSHIP IN PROFESSIONAL ORGANIZATIONS	Ø	REGISTRATION (Type, Year, St PE, 1981, WV PS, 1992, WV	State)

	CONSTRUCTION PERCENT COMPLETE	<sup>ው</sup> 0 0		ფ თ თ			% 0 0
RECORD	ESTIMATED CONSTI COST	\$500,000	\$1,200,000	\$250,000	\$226,000	\$1,300,000	\$475,000
DESIGNATE JNGINEER OF RECORD	NATURE OF YOUR FIRM'S RESPONSIBILITY	Preparation of reclamation plan, drawings, specifications, bid form, engineer's construction cost estimate, and relinations brief.	Preparation of reclamation plan, drawings, specifications, bid form, engineer's construction cost estimate, and calculations brief.	Preparation of reclamation plan, drawings, specifications, bid form, engineer's construction cost estimate, and calculations brief.	Preparation of reclamation plan, drawings, specifications, bid form, engineer's construction cost estimate, and calculations brief.	Preparation of reclamation plan, drawings, specifications, bid form, engineer's construction cost estimate, and calculations brief.	Preparation of reclamation plan, drawings, specifications, bid form, engineer's construction cost
ON WHICH YOUR FIRM IS THE	NAME AND ADDRESS OF OWNER	WVDEP 601 57 <sup>th</sup> Street, SE Charleston, WV 25304	WVDEP 601 57 <sup>th</sup> Street, SE Charleston, WV 25304	WVDEP 601 57 <sup>th</sup> Street, SE Charleston, WV 25304	WVDEP 601 57 <sup>th</sup> Street, SE Charleston, WV 25304	WVDEP 601 57 <sup>th</sup> Street, SE Charleston, WV 25304	WVDEP 601 57 <sup>th</sup> Street, SE Charleston, WV 25304
15. CUL AT ACTIVITIES ON WHICH YOUR	PROJECT NAME, TYPE AND	Peach Ridge Complex, AML Reclamation of Refuse Pile and Mine Portals, McDowell County, WV	Measle Fork Refuse Pile, AML Reclamation of Refuse Pile and Drainage Problems, Wyoming County, WV	Georges Creek Portals, AML Reclamation of Acid Mine Drainage Problems, Mingo County, WV	Putney Impoundment, AML Reclamation of Mine Portals, Mingo County, WV	Kopperston (John's Branch) Refuse Emergency, AML Reclamation of Refuse Pile Drainage, Wyoming County, WV	Marmet (Wells Drive) Landslide Emergency Project, AML Reclamation of Landslide, Kanawha County, WV

PROJECT NAME, TYPE AND LOCATION	NAME AND ADDRESS OF OWNER	NATURE OF YOUR FIRM'S RESPONSIBILITY	ESTIMATED CONSTRUCTION COST	PERCENT COMPLETE
	MY/DFD	Preparation of	\$100,000	50%
Mariner (Clark)	KOJ RJ <sup>th</sup> Street SR	reclamation plan,		
Declemetion of	On. WV	drawinds,		
rectamacton Ot Drainare Kanawha		specifications, bid		
County WV		form, engineer's		
		construction cost		
		estimate, and		
		calculations briet.	\$675.000	0%
		Freparacion of		, ,
Reclamation of Refuse	•	reclamation plan,		
Pile, Portals, and	Charleston, WV 25304	arawiigs,		
Structures, Preston		specificacions, bid		
County, WV		LOLIN, EUGLICEL S		
		coustinate, and		
		calculations brief.		
Sundial Refuse Piles,		Preparation of	\$4,000,000	Project is Under
AML Reclamation of		reclamation plan,		CONSCINCTION
Coal Refuse Piles,	Charleston, WV 25304	drawings,		
Raleigh County, WV		specificacions, bid form envineer's		
		construction cost		
		conscratcher and		
May Portal, AML	Virginia Dept. of	Rehabilitate former	\$130,000	95%
1.12	E C	AML mine portal		
Portal/Fill Slippage		hat		
0	PO Drawer 900	10		
County, VA	Big Stone Gap, VA	failure. Preparation		
	24219	of reclamation plan		
		arawings, checifications bid		
		form engineer's		
		calculations brief.		
	Boone County PSD	Design and permitting	\$1,200,000	99%
EXtension - Phase I,				
Boone County, WV	Danville, WV 25053			
		Incluaing preparation		
		or arawings, snecifications and		
		2		

		in the second se		ama TOMON MINAD dad
PROJECT NAME, TYPE AND LOCATION	NAME AND ADDRESS OF OWNER	NATURE OF YOUR FIRM'S RESPONSIBILITY	ESTIMATED CONSTRUCTION	FERCENNO TNEDJE
Town of Ceredo Water	Town of Ceredo	Design and permitting	\$831,000	99%
Distribution System		associated with		
Upgrade - Contract	Ceredo, WV 25507	extension of waterline		
No. 1, Ceredo, WV		including preparation		
		specifications, and		
		contract documents and		
		administration.		
Town of Ceredo Water	Town of Ceredo	Design and permitting	\$885,000	%555
Distribution System	PO Box 691	associated with		
Upgrade - Contract	Ceredo, WV 25507	extension of waterline		
No. 2. Ceredo, WV		including preparation		
		of drawings,		
		specifications, and		
		contract documents and		
		administration.		
Hatfield-McCov/Water	Boone County PSD	Design and permitting	\$900,000	808
Marre Waterline		associated with		
Trtension Boone	Danville. WV 25053	extension of waterline		
		including preparation		
AM 'ATTENO		of drawings,		
		specifications, and		
		contract documents and		
		administration.		200
Landfill Closure	Solutia, Inc.	·	\$4,000,000	×0.1
Design, Various	0	designs, construction		
Environmental	Nitro, WV 25143	drawings and		
Remediation Projects		specifications,		
Nitro. WV		environmental		
		sampling, and		
				000
The Villages at	Berkeley Springs	Engineering design and	\$50,000,000	80%
	Develop, LLC	permitting for 1300		(nesign)
	99 N. Washington Ave.	home community	Construction Costs	
	Berkelev Springs, WV	including water		
		treatment plant and		
		distribution system,		
		wastewater treatment		
		plant and collection		
		system, roads,		
		stormwater management		
		system, and property		
		surveys.		

15. CUP 'TT ACTIVITIES O	'IT ACTIVITIES ON WHICH YOUR FIRM IS THE DESIGNATF'	E DESIGNATF NGINEER OF RECORD	, RECORD	$\bigcirc$
PROJECT NAME, TYPE AND LOCATION	NAME AND ADDRESS OF OWNER	NATURE OF YOUR FIRM'S RESPONSIBILITY	ESTIMATED CONSTRUCTION COST	PERCENT COMPLETE
Fort Martin Power Station Coal Combustion By-Product Landfill Expansion, Monongalia County, WV	Allegheny Energy Supply 800 Cabin Hill Drive Greensburg, PA 15601	Wetland delineation, engineering design, and permitting for a 100-acre landfill including synthetic liner system, leachate pumpback system, stormwater management system, access roadways, and QA/QC monitoring.	\$24,000,000	80% (Design)
TOTAL NUMBER OF PROJECTS:			TOTAL ESTIMATED CONSTRUCTION COSTS:	
17 (POTESTÀ has co	17 (POTESTA has completed well over 1000	projects.)		\$90,672,000

	TRUCTION COST	YOUR FIRMS RESPONSIBILITY	\$750,000	\$20,000	\$20,000 (fee)		
RS	ESTIMATED CONSTRUCTION COST	ENTIRE PROJECT	\$60,000,000	\$750,000	Unknown		
-CONSULTANT TO OTHERS	ESTIMATED COMPLETION DATE		2009	2008	2011		
FIRM IS SERVING AS A	NAME AND ADDRESS OF OWNER		ZMM, Inc. 222 Lee Street, W. Charleston, WV 25302	Andropogon Associates, Ltd. 10 Shurs Lane Philadelphia, PA 19127	Armstrong Industries 2500 Columbia Ave. Lancaster, PA 17604		
IT ACTIVITIES ON WHICH YOUR FIR	NATURE OF FIRMS RESPONSIBILITY		Design Water Supply and Sanitary Sewer Systems	Site Utilities, Stormwater Management and Agency Coordination	Stormwater Design and Permitting		
16. CUR. JT ACTIVITI	PROJECT NAME, TYPE AND LOCATION		Bradshaw Schools Site Utilities	Charleston Greenspace Project	Armstrong Mineral Wool Plant, Jackson County, WV		

	YEAR CONSTRUCTED (YES OR NO)	2009 Yes	2009 Yes	2009 Yes	2009 Yes	6000 00	600 600 010		
		000	2009	5009	5009	2009 2009	2009	2009 2009 2009 2008 2008	2009 2010 2010 2008 2010 2008
DESIGNATED ENGINEER OF RECORD	ESTIMATED CONSTRUCTION COST	\$1,357,000	\$352,000	\$241,000	\$94,000	\$94,000 \$100,000	\$94,000 \$100,000 \$300,000	\$94,000 \$100,000 \$300,000 \$550,000	\$94,000 \$100,000 \$300,000 \$550,000 \$3,000,000 (Est.)
AS THE DESIGN.	ESTIMATEI								
YEARS ON WHICH YOUR FIR.	NAME AND ADDRESS OF OWNER	Street, SE on, WV 25304	treet, SE n, WV 25304	Street, SE on, WV 25304	Street, SE on, WV 25304				
LAST 5 YEARS OI		WVDEP 601 57 <sup>th</sup> Street Charleston, WV	WVDEP 601 57 <sup>th</sup> Street, Charleston, WV	WVDEP 601 57 <sup>th</sup> Charlest	WVDEP 601 57 <sup>th</sup> Charlest	WVDEP 601 57 <sup>th</sup> 601 57 <sup>th</sup> Charlest , WVDEP 601 57 <sup>th</sup> Charlest	WVDEP 601 57 <sup>th</sup> 601 57 <sup>th</sup> Charlest wVDEP e 601 57 <sup>th</sup> Charlest 601 57 <sup>th</sup> 601 57 <sup>th</sup> charlest	- 0	
LETED WORK WITHIN LA		nuall #10 ttion of Preston County,	Lando (Edwards) Drainage, AML Reclamation of Refuse Pile and Drainage Problems, Mingo County, WV	Taylorville (Cantrell) Drainage, AML Reclamation of Acid Mine Drainage Problems, Mingo County, WV	Borderland (Matey) Portals, AML Reclamation of Mine Portals, Mingo County, WV	Borderland (Matey) Portals, AML Reclamation of Mine Portals, Mingo County, WV Fairmont East Mine Drainage, AML Reclamation of Acid Mine Drainage, Fairmont, WV	Borderland (Matey) Portals, AML Reclamation of Mine Portals, Mingo County, WV Fairmont East Mine Drainage AML Reclamation of Acid Min Drainage, Fairmont, WV Brainage, Fairmont, WV Rachel Refuse, AML Reclamation of Mining Complex, Farmington, WV	Borderland (Matey) Portals, AML Reclamation of Mine Portals, Mingo County, WV Fairmont East Mine Drainage, AML Reclamation of Acid Mine Drainage, Fairmont, WV Rachel Refuse, AML Reclamation of Mining Complex, Farmington, WV Wash Branch Waterline Extension, Boone County, WV	Sorderland (Matey) Portals, AML Reclamation of Mine Portals, Mingo County, WV Fairmont East Mine Drainage, AML Reclamation of Acid Mine Drainage, Fairmont, WV Rachel Refuse, AML Reclamation of Mining Complex, Farmington, WV Wash Branch Waterline Extension, Boone County, WV Spruce Laurel Stream Monitoring, Boone County, WV
17 C LET	PR.	Jessop Highwall AML Reclamation Highwalls, Prest	Lando (Edward AML Reclamatic Pile and Drai Mingo County,	Taylorville (Can Drainage, AML Re Acid Mine Draina Mingo County, WV	Borderland AML Reclama Portals, Mi	Borderland (Matey) AML Reclamation of Portals, Mingo Coun Fairmont East Mine AML Reclamation of Drainage, Fairmont,	Borderland (Matey) Portals, Mingo County Portals, Mingo County Fairmont East Mine Di AML Reclamation of A Drainage, Fairmont, U Prachel Refuse, AML Reclamation of Minin Reclamation of Minin Complex, Farmington,	Borderland AML Reclama Portals, Mi Fairmont Ea AML Reclama Drainage, F Reclamation Reclamation Complex, F Wash Brand	Borderland (Ma AML Reclamatio Portals, Mingo Fairmont East AML Reclamatic Drainage, Fair Rachel Refuse, Reclamation of Complex, Farmi Wash Branch Wa Extension, Boo Extension, Boo Spruce Laurel Monitoring, Bd

17. C' 'LETED WORK WITHIN LAST 5	T 5 YEARS ON WHICH YOUR FIR' AS	S THE DESIGNATED ENGINEER OF RECORD		
- JJECT NAME, TYPE AND LOCATION	NAME AND ADDRESS OF OWNER	ESTIMATED CONSTRUCTION COST	YEAR	CC. TRUCTED (YES OR NO)
Pocahontas County Landfill Expansion, Closure, and Operations Consulting, Dunmore, WV	Pocahontas County Solid Waste Authority 910-C Tenth Avenue Marlinton, WV 24454	\$400,000	2008	Yes
Site Assessment and Closure/Capping Plan for Jackson County Landfill, Ripley, WV	WVDEP 601 57 <sup>th</sup> Street, SE Charleston, WV 25304	\$3,000,000	2008	Yes
Georges Creek Rockslide Retaining Wall, Kanawha County, WV	WVDEP, AML 601 57 <sup>th</sup> Street, SE Charleston, WV 25304	\$430,000	2005	Yes
William Nursing Home Landslide Retaining Wall, Mingo County, WV	WVDEP, AML 601 57 <sup>th</sup> Street, SE Charleston, WV 25304	\$2,500,000	2005	Yes
Stephens Auto/Betsy Lane Waterline Extension, Boone County, WV	Boone County PSD PO Box 287 Danville, WV 25053	\$250,000	2005	Yes
Trace Branch at Robinson Waterline Extension, Boone County, WV	Boone County PSD PO Box 287 Danville, WV 25053	\$250,000	2006	Yes
Six Mile to Corridor G Waterline Extension, Boone County, WV	Boone County PSD PO Box 287 Danville, WV 25053	\$600,000	2006	ОИ
	Boone County PSD PO Box 287 Danville, WV 25053	\$750,000	2006	Yes
Mifflin-Sharples Waterline Extension, Logan County, WV	u u	\$600,000	2006	Yes
Mountain Laurel Potable Water Supply Extension, Logan County, WV	Mingo-Logan Coal Company PO Box E Sharples, WV 25183	\$450,000	2006	Yes

(INDICAL HASE	FIRM ASSOCIATED WITH	BBL Carlton	Pray Construction Company		
TO OTHER FIRMS	CONSTRUCTED (YES OR NO)	Yes	Yes		
ISULTANT	YEAR	2005	2006		
ICH YOUR FIN. AS BEEN A SUB-CONSULTANT TO OTHER FIRMS (INDICAL	ESTIMATED CONSTRUCTION COST OF YOUR FIRM'S PORTION	\$100°000	\$6,000,000 Our Fee \$55,000		
ZLETED WORK WITHIN LAST 5 YEARS ON WHICH YOUR FIL OF WORK FOR WHICH YOUR FIRM WAS RESPONSIBLE)	NAME AND ADDRESS OF OWNER	University of Charleston 2013 MacCorkle Ave. SE Charleston, WV 25304	University of Charleston 2013 MacCorkle Ave. SE Charleston, WV 25304		
18. C PLETED WORK W	PROJECT NAME, TYPE AND LOCATION	Blackwell Field Redevelopment, Charleston, WV	UC Pharmacy School, Charleston, WV		

<ul> <li>19. Uf :his qu ific qu ific qu ific construct portesta' office c</li> <li>1. Has have</li> <li>2. Has stru emphand</li> </ul>	<pre>Ur :his space to provide any additional information description of resources supporting your firm's qu _ifications to perform work for the West Virginia _indoned Mine Lands Program.</pre> Potesta & Associates, Inc.'s (POTESTA) "Expression of Interest for Professional Engineering Design Services and Construction Monitoring Services for the Lilbern Pritt Highwall Project supports this questionnaire in providing POTESTA's qualifications and resources for serving the West Virginia Department of Environmental Protection, Office of Abandoned Mine Lands and Reclamation on this project. In summary, POTESTA: 1. Has assembled a team of in-house personnel and subcontractors who have historically worked on AML projects. 1. Has assembled a team of includes 15 Professional Engineers including 11 in the primary office, three of whom POTESTA's in-house staff includes 15 Professional Engineers including 11 in the primary office, three of whom have worked on over 75 AML projects. 2. Has a large local staff with a unique multidiscipline technical emphasis (including civil engineering, structural engineering, geological engineering, hydrological engineering, mine land reclamation, with a strong emphasis on water quality and aquatic life and toxicity). Two members of POTESTA's staff have their Ph.D.'s, and 12 have their Masters Degree.
ш.н. Т м	es with experience on WVDEP AML projects. POTESTA employees have worl g type of WVDEP AML projects: .Y Feasibility Studies and Design - Passive Acid Mine Drai
	<ul> <li>Assessment of Contamination (e.g., PCB'S, asbestos)</li> <li>Demolition of Structures</li> <li>Demolition of Structures</li> <li>Stream Relocations</li> <li>Stream Relocations</li> <li>Identifying Acid Mine Drainage</li> <li>Subsidence Assessment and Remediation</li> <li>Inventory of Residential Water Supplies</li> <li>USCOE Permitting</li> <li>Mine Fires</li> <li>Mine Fires</li> </ul>
4	Can handle a substantial AML workload (more than our competitors) since POTESTA has two Professional Engineer (P.E.) Project Managers each with experience on 75+ AML projects.
ں ج ۲	Offices located in Charleston, West Virginia in close proximity to WVDEP's Charleston office, with offices in Morgantown, West Virginia close to WVDEP Philippi office and Winchester, Virginia.
0 0	Staff has had a positive relationship with WVDEP, AML in the past, which we would like to continue.
20. The foreg Signature: Printed Name:	foregoing is a statement of facts. e: the X. Xeeneer Title: Vice President Date: March 22, 2012 Name: Dana L. Burns

# **Civil Engineering and Design**

Potesta & Associates, Inc. (POTESTA) helps clients evaluate and plan projects by completing the following types of preliminary investigations and analyses.

- Phase I Environmental Site Assessments
- Floodplain Determination
- Geotechnical Explorations Including Soil, Bedrock, and Groundwater Characterization
- Foundation Recommendations
- Monitoring Well Systems and Site Characterization Plans
- Boundary, Topographical and Photogrammetric Surveys
- Utility Planning
- Earthwork Evaluations Including Volume Analysis
- Opinion of Probable Costs/Engineer's Construction Cost Estimates

Once the project has been determined feasible, POTESTA's design professionals complete preliminary and final designs. Frequent communication is made with the client and any other design professionals to review completed activities and obtain input for the design process. Our goal is to provide our services to achieve or exceed our clients' expectations.

Our design services include:

- Erosion and Sediment Control Plans
- Earth Retaining Structures Design
- Geometric Site Layout
- Grading and Drainage Plans, Including Excavation and Fill Optimization
- Access Road Design
- Hydraulic Structure Design
- Water and Sewer Design
- Slope Stability Analysis

**POTESTA** 

- Subsurface Drainage System Design
- Construction Drawings, Specifications and Contract Document Preparation

POTESTA offers experienced environmental engineers and scientists to prepare applications for various environmental permits that may be required. These services include:

- Stormwater Management Permit/Erosion and Sediment Control Plans
- Office of Air Quality Permit to Construct
- Wetland Delineation and Permits
- National Pollutant Discharge Elimination System (NPDES) Permits
- Floodplain Management Permits
- Groundwater Protection Plans
- Spill Prevention, Control and Countermeasure Plans
- Environmental Site Assessments
- Environmental Impact Statements

POTESTA routinely provides professional services throughout construction of our projects. These services include survey layout, construction management, construction monitoring, record drawing preparation, and bid evaluation assistance.



#### POTESTA & ASSOCIATES, INC.


# POTESTA & ASSOCIATES, INC. \_\_\_\_\_ *Computer Aided Drafting and Design*

The Potesta & Associates, Inc. (POTESTA) computer-aided drafting and design (CADD) department provides state-of-the-art design and drafting services for in-house engineering and environmental consulting projects. We also provide personnel to clients who have a temporary need for additional drafting manpower. These services may be performed at your location or our office as required.

department utilizes The CADD the latest drafting/design software and computer hardware to maintain productivity at the high levels that clients We utilize AutoCAD, demand and expect. Development Desktop AutoCAD Land 3 civil/survey design software, and Microstation to prepare, revise, and manipulate drawings and engineering data efficiently. Drawings and figures are produced using a Hewlett Packard 1050c Plus color ink jet plotter. POTESTA's experienced and trained professionals allow clients' projects and assignments to be completed rapidly and at reasonable cost.

Our CADD services include:

- Survey data manipulation including development of topographic mapping, cross sections, profiles, isopach drawings, etc.
- Site design including grading plans, drainage plans, utilities plans, right-of-way plans, etc.
- Roadway design.
- Water and sewer design.
- Permit drawings, maps, and exhibits.
- Earthwork and planimetric quantity development.
- Two and three dimensional graphics.



## POTESTA & ASSOCIATES, INC.


# **Construction Monitoring**

Potesta & Associates, Inc. (POTESTA) provides construction monitoring and construction management services to assist clients in achieving regulatory and contractual compliance, to document that contractor activities are in compliance with design requirements, and to serve as an extension of clients' staff. POTESTA can provide full-time or part-time field services utilizing one or more engineers or technicians.

Regulatory compliance is often best documented by providing full-time construction monitoring services for a construction project. POTESTA can assist clients in observation of construction activities and documenting compliance. Our typical involvement in such projects includes:

- Conducting a pre-construction review of design and contract documents to identify potential problem areas, and consultation with the owner or client to develop strategies or procedures to avoid anticipated problems.
- Assistance in contractor selection. POTESTA can recommend construction contractors who specialize in the type of work associated with the project and can assist in bid evaluation by reviewing proposed quantities, unit costs, lump sum costs, and any proposed exceptions or qualifiers for the project. POTESTA can conduct pre-bid conferences to help contractors understand project requirements. We can also conduct pre-construction conferences prior to the start of the project to help establish lines of communication, review detailed plans, discuss testing requirements and establish proper reporting procedures.

 POTESTA can provide surveying for construction layout, measurement for payment quantities, and documentation of as-built conditions. Survey results are downloaded to form computer-aided drafting (CAD) drawings allowing the efficient preparation of record drawings and any subsequent evaluations required.



- Construction monitoring can include field testing to document compliance such as field density tests, concrete testing, sampling of materials for laboratory analysis, and documentation of site conditions and work performed on a daily basis or as required.
- Preparation of summary of construction reports including photographs, videotape documentation, test results, daily construction logs, industrial hygiene monitoring, and other documentation as may be required by the client.
- Preparation of certifications as may be required.

# **POTESTA**

#### POTESTA & ASSOCIATES, INC.

# POTESTA & ASSOCIATES, INC. \_\_\_\_\_ Endangered Species Consultation

The Endangered Species Act (ESA) requirements can delay if not halt important projects. Being able to respond promptly and thoroughly to the Fish & Wildlife Service's (Service) requests for an evaluation of probable project impacts on either endangered species, threatened species, or species of concern can facilitate needed regulatory approvals.


Potesta & Associates, Inc. (POTESTA) has extensive experience in biological assessments (BA) related to the ESA. We utilize a combination of in-house professionals and recognized experts to complete projects for our clients. This arrangement allows us to provide a work product which is acceptable to the Service.



For the last several years, our office has worked with natural gas transmission companies preparing environmental reports which include assessments and remediation of impacts to rare, threatened, and endangered species. POTESTA's biologists have worked on natural gas projects within the core summer roosting and maternity range of the Indiana bat. This work provided the firm's biologists with considerable experience in identifying suitable Indiana bat habitat in Ohio, Kentucky, Virginia, and West Virginia. Other biologists within our office also have experience in bat surveys, echo location, bat identification and mussel surveys. We have established professional relationships with local and regional experts on projects in our region. These relationships allow us to have access to recognized experts on the appropriate species on an as-needed basis. The advantage to the client is that this approach allows us to select the best individual for the task at hand.

These experts have specialized in the study of their species of interest for many years and are familiar with the life cycle, habitat requirements and sampling techniques for the species. POTESTA supplements these individuals with our experienced field staff, who are intimately familiar with the project, to constitute an effective team to respond quickly to threatened and endangered species issues. POTESTA provides final reports with additional information obtained from the noted expert, as well as relevant mapping and other supporting information.

This team approach allows for a complete evaluation of the potential impact a project may have on a species of concern. The most basic level of services in this area is a partial evaluation based only on literature reviews. An intermediate level of effort would be the literature review and a thorough field review of the project site to evaluate habitat. A complete evaluation would include the literature review, habitat evaluation, and extensive field collection program during the appropriate season of the year. Our subcontractors have the appropriate permits to collect the species in question.





## POTESTA & ASSOCIATES, INC.

# — Geotechnical Engineering

Potesta & Associates, Inc.'s (POTESTA) engineers and geologists have extensive experience related to the geotechnical engineering and geological disciplines. These areas include subsurface investigations, monitoring well and piezometer installations, foundation design recommendations, slope stability analysis, and remedial designs as they relate to construction, mining, waste disposal, environmental remediation, and other projects.

### SUBSURFACE INVESTIGATIONS

POTESTA's diverse staff of engineers and geologists is experienced in the many different facets of subsurface investigations. Our usual procedure is to attend an initial meeting with the client to establish requirements and expectations, conduct a preliminary site reconnaissance, and develop a recommended exploration program for your review and approval. Supplemental information from the local area is then obtained from readily available sources to assist the engineer or geologist in making final recommendations.



POTESTA can provide field engineers and geologists who are knowledgeable using the latest technologies to assist in collecting and analyzing samples. Our knowledge of the proper procedures and familiarity with local conditions allows office and field personnel to adjust the investigative plan if unanticipated field conditions are found.

Our staff is familiar with the following items which can be associated with subsurface exploration:

- Drilling and Rock Coring Techniques (augers, rotary bits, Geoprobe<sup>TM</sup>, etc.)
- Sample Collection Methods (split spoons, shelby tubes, Geoprobe<sup>TM</sup> sleeves, etc.)
- Classification and Logging of Soil and Rock Samples
- Monitoring Well and Piezometer Installation

## SLOPE STABILITY ANALYSIS AND REMEDIAL DESIGN

Slope stability is often a major concern during the design and construction phases of many projects, especially those located in the Appalachian terrain. POTESTA's engineers are familiar with the various methods utilized to predict slope stability and are capable of performing the related analyses. Slope stability is critical for many projects such as analysis of existing or proposed soil embankments, rock fills, dam analysis and design, landfill design and operation, estimating the causation of slope failure, and designing remedial measures. Analyses can involve circular or sliding block methods, interface friction angles, and estimation of the strength parameters of the soil or rock. Slope stability analyses are performed on one of the most technologically advanced computer programs available and can be modified using site specific data.

POTESTA's engineers can also develop preventive measures during initial project design or recommendations to repair slope failures. Based upon the project circumstances, our engineers will consider various remedial measures such as regrading the site to obtain more suitable conditions, management of groundwater, and design of retaining



structures. Our staff is familiar with a wide variety of retaining structures, including gabion baskets, soldier beam and lagging walls, sheet piles, reinforced concrete and reinforced earth slopes.



## FOUNDATION DESIGN RECOMMENDATIONS

**POTESTA** 

POTESTA's staff has experience with various types of foundations and will recommend the appropriate type of foundation given the anticipated application and site conditions. The different types of foundations with which our staff is familiar are spread and strip footings, steel piles, auger-cast concrete piles, drilled piers, and reinforced mats. Preliminary foundation design recommendations and cost analyses are commonly performed during the initial phases of a project to assist in determining project feasibility. As project planning progresses, the preliminary alternatives will be revised into a final recommendation which can then be incorporated into the project's construction documents or developed as an independent package for presentation to the contractor.

The final recommendation can include construction drawings, technical specifications, recommendations for allowable bearing capacity, engineer's construction cost estimate, and contractor's bid sheet.

## POTESTA & ASSOCIATES, INC.

# Hydrology and Hydraulics Design

Our engineers have extensive experience in the application of hydrology and hydraulic principles to the design of real world systems. These applications include:

- Drainage Structure Sizing
  - Stream Relocations
  - Culverts
  - Channels
  - Pond and Dam Design
    - Sediment Ponds and Basins
    - Spillways
    - Design/Rehabilitation
    - Slurry Impoundments
    - Lagoons
    - Dams
- Detention and Detention Systems
  - Ponds
  - Pipes
  - Underground Bladders
- Floodplain Management Permits/Approval
- Floodway Studies
  - FEMA (Federal Emergency Management Agency)
  - NFIP (National Flood Insurance Program)
  - Flood Elevation Surveys/Certifications
  - Flood Routing
- Dam Break Analysis
- Hydrology Surveys
- Stream Gauging
- Rainfall and Flow Data Collection
- Stormwater Drainage System Design
- Pressure Pipe Systems
- Stream Restoration Plans
- Natural Stream Channel Design/Restoration
- Expert Witness Testimony



engineers, scientists, and surveyors work jointly to develop an effective and economical solution to your situation. Their analyses use widely accepted computer models.

To complete these types of applications, our



Potesta & Associates, Inc. typically uses the following computer modeling programs:

- HEC-RAS
- HEC-HMS
- TR-20/TR-55
- StormCAD
- Culvert Master
- Flow Master
- Pond-Pac
- CORMIX

We have provided these services to a wide variety of public and private sector clients. Our staff not only understands the technical details, but is very experienced in working with the various state, federal, and local regulatory agencies. We know the level of detail they require and can obtain the necessary approvals in a timely manner.

# Permitting Services

Potesta & Associates, Inc. (POTESTA) offers its clients exceptional expertise and experience when it comes to the permitting process, including all phases of application preparation, negotiations, modifications, compliance and renewal at all levels of government. Our permit services cover air, mining, water and waste disposal permits.

## AIR

Our firm offers complete air permitting and consulting services to assist industry in complying with today's complex air quality regulations. Our staff has experience in identifying, characterizing and permitting air pollution sources for a variety of industries, including:

- Coating Operations
- Petroleum and Petrochemical Operations
- Chemical Manufacturing
- Manufacturing Facilities
- Mining
- Quarries
- Natural Gas Compressor Stations
- Electric Utilities

Our air quality experts have comprehensive knowledge of federal, state and local regulations, as well as experience in complex Title V applications. Our services include identification of potential air pollution sources, development of control strategies, preparation of permit applications, emissions inventories, compliance audits and regulatory liaison.

At both the state and federal levels, we help clients interpret and comply with air regulations, including the New Source Performance Standards (NSPS) and National Emissions Standards for Hazardous Air Pollutants (NESHAPS). We can suggest emissions control strategies to meet both current and anticipated regulations, including BACT, MACT and LAER.

#### MINING

In recent years, mining permits have become increasingly complex, requiring diverse expertise in mining techniques, engineering, environmental regulations, benthic studies, hydrogeology and hydrology. Our staff has broad experience in providing innovative solutions to various mining problems.



Although the objective of a permit application is to receive agency approval in a timely manner, the client does not benefit if the application does not allow for effective operations. We work with our clients to ensure that your operational needs are met while allowing for essential flexibility. Several members of our staff have mining industry experience, and they understand the requirements vital to an effective operation.

From the beginning of the permit process, POTESTA involves the reviewing agency to allow its concerns to be addressed prior to submittal of the application. Often, this reduces the need for review comments and revisions which could slow the approval process. Our thorough knowledge of the various phases and requirements of the permitting process, coupled with our technical expertise, may



#### POTESTA & ASSOCIATES, INC.

facilitate the approval of permits that are operation based and thus more acceptable to you.

Our staff members have the knowledge and expertise to develop modification submittals that are timely and cost effective. We can also expedite permit renewal applications with minimal input from our busy clients.

#### WATER

The Clean Water Act regulates the discharge of pollutants into surface water through the National Pollutant Discharge Elimination System (NPDES). POTESTA has extensive experience in water permitting projects, including industrial and municipal wastewater and storm water discharges.

Perhaps the most important aspect of the permitting process is determining the approach most beneficial to the client. Our personnel are familiar with both state and federal permitting strategies and can provide capable guidance for appropriate and applicable permits for a project.

Our staff specializes in reviewing facility wastewater flows and recommending methods of minimizing or eliminating these discharges. Our knowledge of alternatives for wastewater management can save clients money and potential liability.

We can help the client decide which type of permit coverage is required for a given project. Also, with our thorough understanding of state and federal wastewater permitting, we have been able to renegotiate numerous draft permits to achieve more acceptable requirements.

**POTESTA** 

POTESTA can prepare a draft NPDES permit for submission to the appropriate agency. This gives the client more input regarding the permit requirements. Our personnel are experienced in permit writing and will work closely with agency staff to ensure that the permit meets both regulatory requirements and the needs of our clients.

### WASTE


POTESTA is highly knowledgeable of the challenges faced in receiving a permit to allow proper disposal and/or use of your waste products. Our staff has experience with municipal and industrial solid waste and construction demolition waste and hazardous waste. They have designed landfills, transfer stations, recycling facilities, closure plans and corrective action plans.

We have experience in:

- Bioremediation
- Resource Recovery
- Sludge Handling/Stabilization
- Utilization of Coal Combustion By-products
- Construction Monitoring/Management

Our staff of civil, geotechnical, environmental and mining engineers; geologists; hydrogeologists; biologists and surveyors strives to obtain the maximum flexibility for your facility, whether it is a new operation, the modification of an existing facility, or a permit renewal. Regulatory liaison assistance is a key component in our efforts.

#### POTESTA & ASSOCIATES, INC.



Potesta & Associates, Inc. has a significant body of work in site design for residential, commercial and industrial clients. Projects range from power plant siting to subdivision design. We have assisted numerous developers and development agencies with the creation of business industrial parks throughout West Virginia, and have been part of design teams for elementary, secondary and collegiate projects primarily associated with new building construction.

Our staff of civil, environmental, and geotechnical engineers; surveyors and environmental scientists can provide the following site planning and design services.

- Surveying Topo and Boundary
- Base Mapping from Aerial Photography
- Geotechnical Engineering
- Land Planning
- Environmental Issues Evaluation and Mitigation
- Site Grading
- Vehicular and Pedestrian Circulation
- Utility Design


**POTESTA** 

- Site Features
- Stormwater Management Plans

Some clients who have used our site design services include:

Site Design

- West Virginia Development Office
- Development Authorities: Tucker, Wood and Roane Counties
- Bright Enterprises
- BIDCO (Capital Area Development Corporation)
- University of Charleston
- Timberwolf Development Corporation
- West Virginia Department of Environmental Protection
- West Virginia Division of Natural Resources
- Marshall University
- Architects: Associated Architects; Bastian & Harris, Architects; SEM Partners



## POTESTA & ASSOCIATES, INC.

Our surveyors are experienced in many aspects of surveying such as topographic mapping, boundary surveys (rural/farms, city lots, and subdivisions), ALTA surveys, control surveys, flood certificate surveys, well location surveys, construction surveys for layout of work, record drawings, and quantity measurements. Related areas include courthouse preparation of right-of-way research, plans, and verification of property owners. Potesta & licensed Associates, Inc. (POTESTA) has professional surveyors registered in West Virginia, North Carolina, South Carolina, Ohio, Virginia, and Pennsylvania. Their total combined surveying experience comes to well over 50 years.

POTESTA's surveyors use state-of-the-art equipment such as Topcon total stations, Trimble R-8 GNSS, and SMI Version 8 data collectors with SMI software. Reduction and design software used includes AutoCAD, Softdesk Civil/Survey design, Autodesk Land Design, Microstation, and InRoads design software.

POTESTA is equipped with modern surveying instruments, allowing efficient data processing and accurate gathering of field information. Total station instruments equipped with data collectors are utilized for complete field-to-office automation allowing for high levels of productivity in the field. The latest versions of software are then used to process survey data and create drawings or required end products. These products can be supplied to our clients in AutoCAD and/or Microstation format.

Small topographic mapping projects can be completed in-house using the aforementioned process. Larger projects are better suited for mapping using aerial photography.

# Surveying and Mapping

POTESTA can provide the necessary surveying required for establishing ground control for aerial mapping. As a quality control measure, aerial mapping is field checked for accuracy by surveying cross sections or random points.



Surveys completed by POTESTA are performed by or under the direction of a professional licensed surveyor. Surveys and mapping are completed to the standards outlined by the National Map Standards, as well as other applicable quality standards.

Our staff is experienced in global positioning surveys (GPS). GPS equipment, Trimble R-8 GNSS, and existing base stations are among POTESTA's surveying tools. Based upon the site location and ultimate use of the survey information, a recommendation is made to the client as to whether or not traditional survey or GPS is most applicable to their project.

# **POTESTA**

#### POTESTA & ASSOCIATES, INC.

# Water and Wastewater Engineering

Our professional staff is dedicated to providing quality engineering services for various types of water treatment and distribution systems, as well as wastewater management, collection and treatment systems. The following is a list of some of the services Potesta & Associates, Inc. is capable of providing:



## WATER AND WASTEWATER DESIGN

- Feasibility Studies
- Conceptual Design
- Final Design
- Bidding and Construction
- Construction Monitoring
- Wastewater Audits
- Wastewater Minimization Studies
- Engineer's Cost Estimates
- Small Flows Design (Traditional and Innovative Treatment Systems for Low Volume Flows)
- Sewage Collection and Treatment
- Water Treatment and Distribution
- Industrial Wastewater Treatment

**POTESTA** 

- Remediation Systems
- Landfill Leachate Treatment
- Storage Tank Design
- Flow Measurement
- Surveying/GPS and Mapping
- Permitting and Regulatory Liaison
- Combined Sewer Overflow (CSO)
- Management, Sampling and Modeling

## STORMWATER MANAGEMENT

- Hydraulic Conveyance Structure Design (Culverts, Channels, Drop Inlets, Etc.)
- Stormwater Retention/Detention Pond Design
- Stormwater Pond Modeling
- Floodplain Identification and Management Strategies
- Hydrologic and Hydraulic Analysis and Evaluations and Modeling
- Construction Monitoring
- Surveying
- Permitting and Regulatory Liaison



## POTESTA & ASSOCIATES, INC.

-Wetlands

Wetlands play a significant role in business and industry. These unique aquatic habitats can present problems with regard to development of properties because they are protected by the Clean Water Act.

Potesta & Associates, Inc. (POTESTA) has a qualified staff of scientists and engineers who are trained and experienced in the identification and permitting of wetlands, the mitigation of displaced wetlands and the design of constructed wetlands.

## INVESTIGATION AND DELINEATION

Wetland investigations and delineations are conducted by POTESTA's scientists as part of pre development site investigation and environmental impact assessments. During a wetland investigation, the site is examined for the presence of wetland indicators, including specific hydrology, soils and vegetation. Any wetlands discovered are delineated in accordance with the U.S. Army Corps of Engineers Wetlands Delineation Manual (1987).

#### PERMITTING

Once wetlands have been identified and delineated, POTESTA can prepare application packages for permits to fill and/or dredge these areas for further development. The U.S. Army Corps of Engineers (COE) is the agency responsible for granting wetland permits under Section 404 of the Clean Water Act. In addition to the COE permit, individual states must approve each permit granted, certifying that it meets the state's water quality standards.

Our employees have established working relationships with both the federal and state agencies in this region. We are very familiar with the data required and can work with the agencies to obtain timely review and issuance of permits.



## **MITIGATION AND DESIGN**

Wetland mitigation and design come into play when wetlands being displaced or filled are large enough to require mitigation under state and federal standards. In some cases, wetland mitigation can be achieved solely through the payment of a fee to a mitigation bank or fund, established for the creation, protection or enhancement of other wetland areas. In this case, POTESTA can prepare an appropriate mitigation offer and negotiate with state and federal authorities for its approval.

Depending upon the availability of suitable sites, wetland mitigation can also consist of the actual design and construction of new wetlands, or the enhancement of existing wetlands. Our staff includes qualified engineers experienced in the design of created wetlands. Working as a team with staff biologists, we can produce a cost-effective functional design for presentation to state and federal authorities. Once approved, we can provide construction monitoring of the new wetlands.



## POTESTA & ASSOCIATES, INC.

# ACID MINE DRAINAGE TREATMENT PROJECTS-SOVERN RUN AND UPPER MUDDY CREEK Friends of the Cheat

# Preston County, West Virginia

Potesta & Associates, Inc. (POTESTA) was retained by the Friends of the Cheat (FOTC) to provide design assistance for two acid mine drainage treatment projects located in Preston County, West Virginia. POTESTA's services included review and modifications of conceptual designs, topographic surveying, courthouse research for property boundaries, preparation of construction drawings and technical specifications, development of bidding documents, and construction observation.

The Upper Muddy Creek project involved acid mine drainage from four (4) areas that discharged into Muddy Creek upstream of where it crosses beneath State Route 3 (Brandonville Pike). Muddy Creek has been significantly impacted by acid mine drainage, but the upper portion is a trout sream. The proposed design includes the construction of four (4) limestone leach beds and nearly 1,500 feet of open limestone channel. The project is scheduled for completion in 2004.

The Sovern Run (Tichenell) project involved highly acidic discharge from one source and mildly acidic discharge from two sources. The design included a limestone leach area and an open limestone channel to provide treatment for the main acid mine drainage source. The mildly acidic sources included a limestone leach bed for treatment and two (2) steel slag leach dams to add excessive alkalinity to the water in an effort to provide a net neutralization effect upon its confluence with the high acidity drainage further downstream. The project is scheduled for completion in 2004.





# ALLEGHENY ENERGY SUPPLY COMPANY, LLC – FORT MARTIN CCB LANDFILL PERMIT APPLICATION/CONSTRUCTION INSPECTION Allegheny Energy Supply Company

## Monongalia County, West Virginia

Potesta & Associates, Inc. (POTESTA) was retained by Allegheny Energy Supply Company, LLC to develop a permit renewal application associated with a coal combustion by-product (CCB) landfill expansion. The project is located in Fort Martin, West Virginia. POTESTA developed a West Virginia/NPDES permit renewal application related to the existing portion of the Class F Industrial Landfill as well as encompassing the expansion area of just under 100 acres.

POTESTA prepared a solid waste/NPDES water pollution control permit including: supplemental evaluation of candidate sites for the expansion area; field exploration involving collection of soil, geological, and hydrological data; wetland and stream impact delineation; "permit level" design of the landfill expansion. In conjunction, the project included two additional sedimentation ponds and a proposed alternative landfill liner system. The capacity of the full expansion area is approximately 8.7 million cubic yards of CCB.



Aerial view of power plant and landfill site

POTESTA also performed construction

observation/construction administration for the landfill project. Services provided by POTESTA included soil density testing, concrete testing, nondestructive and destructive testing for liner system. Over a period of more than 12 months, POTESTA provided one (1) to four (4) construction technicians to cover the

# **BEVINS LANDSLIDE EMERGENCY** Commonwealth of Virginia, Department of Mines, Minerals and Energy

## Buchanan County, Virginia

Potesta & Associates, Inc. (POTESTA) has been retained to provide professional engineering design services to the Commonwealth of Virginia, Department of Mines, Minerals and Energy, Abandoned

Mine Land Program (DMME-AML) under the Small Purchase Procurement Program for Professional Services (09AML06). These services will consist of developing an engineering report, construction plans and specifications, and a material schedule for the Bevins Landslide Emergency Project in Buchanan County, Virginia.



The project will consist of:

- Stabilization/removal of a slide that has occurred behind the Bevins residence.
- Removal and disposal of slide material that has already been deposited on the old mine bench.
- Installation of temporary and permanent drainage control measures.
- Upgrade of the existing entrance roadway onto the mine bench where the Bevins residence is located.
- Installation of required erosion and sedimentation control measures including revegetation of disturbed areas of the site.



POTESTA will perform the surveying, subsurface exploration, and geotechnical design necessary to complete this project.

## POTESTA & ASSOCIATES, INC. Charleston, WV • Morgantown, WV • Winchester, VA

(304) 342-1400/www.potesta.com

# **BORDERLAND (MATNEY) PORTAL** West Virginia Department of Environmental Protection, Office of Abandoned Mine Lands

# Borderland, West Virginia

Potesta & Associates, Inc. (POTESTA) was retained by the West Virginia Department of Environmental Protection's Office of Abandoned Mine Lands to prepare plans and specifications for installation of mine portal seals and a drainage system around a residence. The project consisted of correction of uncontrolled seepage from collapsed mine portals. The drainage presented problems for the property owners and was having an adverse impact on the environment. The discharge of impounded water from the underground mine works is a serious threat to life and property due to the potential it poses for a blow-out.





The project required six mine portal seals, three being double block wet seals and three conventional single block wet seals. Bat gates were installed in two seals. The portals were adjacent to a residence and required plans for drainage channels to divert discharge from the portals through the residence property to a nearby stream. Regrading and revegetation of all areas disturbed during construction were also required.

POTESTA prepared drawings, technical specifications, contractor's bid forms, engineer's construction cost estimate, and calculations brief for the project. POTESTA also attended

the pre-bid and pre-construction conferences to assist WVDEP with the project.

# BURNWELL (STANDARD/PAINT CREEK/COLLINSDALE) WATERLINE EXTENSION West Virginia Department of Environmental Protection, Office of Abandoned Mine Lands

## Eastern Kanawha County, West Virginia

Potesta & Associates, Inc. (POTESTA) was retained by the West Virginia Department of Environmental Protection's Office of Abandoned Mine Lands (WVDEP) to prepare a study evaluating possible water line extensions to the Collinsdale/Burnwell area from neighboring public water systems. The WVDEP will review the study and select the preferred option. An initial study requested by the WVDEP determined that the area was 100 percent impacted by pre-1977 mining activities. The study recommended construction of a water treatment plant near Burnwell. Upon further review, WVDEP determined that Collinsdale/Burnwell did not have the personnel or financial ability to operate and maintain a water treatment plant.



POTESTA performed a file review of the public water systems in the area to verify their production and financial capabilities. Meetings were held with the WVDEP and public water systems to address concerns regarding the additional customers and service line. Based upon the aforementioned and site visits, POTESTA will prepare a preliminary engineering report, including preliminary water design, and a West Virginia Infrastructure and Jobs Development Council Preliminary Application. The water line extension is expected to require approximately 48,000 LF of water line, one booster station, a tank, fire hydrants, meter assemblies, and miscellaneous valves and fittings.

POTESTA will design the water line extension selected by the WVDEP from the preliminary engineering report. The extension will be mapped, including locating utilities, public water systems connection points, identifying easements via tax maps, and surveying tank and booster station sites. POTESTA will prepare and submit the necessary "clearance" letter and permits for construction.

Geotechnical exploration and assessment will be performed for tank and booster sites. Boundary surveys and plats will be prepared for the property transfer of the tank and booster station sites, and POTESTA will perform a hydraulic evaluation to estimate the impact of the additional demand on the selected public water system.

POTESTA prepared drawings, technical specifications, contractor's bid forms, engineer's construction cost estimate, and calculations brief for the project. POTESTA also attended the pre-bid and pre-construction conferences to assist WVDEP with the project.

# **CLENDENIN COMPRESSOR STATION LANDSLIDE EVALUATION/REPAIR** Columbia Natural Gas

## Clendenin, West Virginia

POTESTA was retained by Columbia Natural Gas (Columbia) to evaluate and design remedial measures for a landslide at Columbia's Clendenin Compressor Station. The landslide was located adjacent to the office and maintenance building at the facility and threatened to damage the structure.

A landslide had occurred within the steep slope adjacent to the building in August 2002, threatening damage to the adjacent office and maintenance building.

POTESTA provided surveying services to map the project area and performed a subsurface exploration to assist in evaluating the landslide condition. The remedial measures to correct the landslide area included the design of an approximately 200-foot steel soldier beam and concrete lagging retaining wall. The retaining wall included a rock anchor tie-back system

As part of the project, POTESTA assisted Columbia with contract administration and performed construction observation services during the construction phase of the project.



During construction



Finished wall with anchors

# EVALUATION OF MINE DRAINAGE FROM AML SITES, AS PART OF ENVIRONMENTAL SITE ASSESSMENT Jackson & Kelly, PLLC

## McDowell County, West Virginia

Potesta & Associates, Inc. (POTESTA) was retained by Jackson & Kelly to perform an environmental site assessment (ESA) of approximately 1,000 acres of mining property in McDowell County, West Virginia. The mining property consisted of Surface Mining Control and Reclamation Act (SMCRA) mining sites and pre-SMCRA mining sites (i.e., AML). Included in the ESA was an evaluation of mine drainage from the AML sites, as well as the SMCRA sites. AML sites included unreclaimed refuse piles, open and draining portals, and remnants of other mining structures. The intent of the mine drainage evaluation portion of the ESA was to identify acid mine drainage (AMD) sources on the property, and their potential liability for a property purchaser.

The evaluation of mine drainage included:

- 1. Records Review
- 2. Interviews with Regulators
- 3. Field Reconnaissance, Including Water Sampling

Records reviewed included the water quality sections of SMCRA permits (including attempting to identify documentation confirming whether AMD was from SMCRA or AML sites) and the 303(d) TMDL list of streams impaired by acid mine drainage. Regulatory officials were also asked about known AMD sites.

Field reconnaissance and water quality sampling was conducted to:

- 1. Identify and characterize mine drainage from pre-SMCRA (i.e., AML) and SMCRA mining operations.
- 2. Assess the quality of surface waters draining the property.

SMCRA sites were located based on the records review. Pre-SMCRA (i.e., AML) sites were located based on the records review, review of United States Geological Survey mapping, interviews with regulatory officials and other people familiar with the property, by chance encounter during the field reconnaissance, and by "chasing" low pH and/or high specific conductivity field readings and/or stream discoloration up a stream until a mine drainage source was identified.

## **Evaluation of Mine Drainage** Page 2

Streams and mine drainage sources were assessed via intensive field sampling including field sampling of most "unnamed tributaries" with follow-up water quality sampling/analyses of certain streams and mine drainage sources via a laboratory.

Field sampling primarily consisted of field readings of pH, specific conductivity, temperature, and visual estimates of flow. Laboratory analysis primarily consisted of pH, acidity, alkalinity, total iron, total aluminum, total manganese, total dissolved solid, total suspended solids, and sulfates.

A total of 24 field readings were taken with a follow-up 12 samples being collected for laboratory analyses. The water quality sampling confirmed a limited amount of AML AMD (actually alkaline, but with high total iron). However, the water quality sampling did not indicate that the AMD was causing violations of receiving stream water quality standards.

The results of the mine drainage evaluation were summarized in a report, along with other findings of the ESA.

# EVALUATION OF MINE DRAINAGE FROM AML SITES, AS PART OF ENVIRONMENTAL SITE ASSESSMENT Jackson & Kelly PLLC

## Mingo County, West Virginia

Potesta & Associates, Inc. (POTESTA) was retained by Jackson & Kelly to perform an environmental site assessment (ESA) of approximately 5,000 acres of mining property in Mingo County, West Virginia. The mining property consisted of Surface Mining Control and Reclamation Act (SMCRA) mining sites and pre-SMCRA mining sites (i.e., AML). Included in the ESA was an evaluation of mine drainage from the AML sites, as well as the SMCRA sites. AML sites included unreclaimed refuse piles, open and draining portals, and remnants of other mining structures. The intent of the mine drainage evaluation portion of the ESA was to identify acid mine drainage (AMD) sources on the property, and their potential liability for a property purchaser.

The evaluation of mine drainage included:

- 1. Records Review
- 2. Interviews with Regulators
- 3. Field Reconnaissance, Including Water Sampling

Records reviewed included the water quality sections of SMCRA permits (including attempting to identify documentation confirming whether AMD was from SMCRA or AML sites) and the 303(d) TMDL list of streams impaired by acid mine drainage. Regulatory officials were also asked about known AMD sites.

Field reconnaissance and water quality sampling was conducted to:

- 1. Identify and characterize mine drainage from pre-SMCRA (i.e., AML) and SMCRA mining operations.
- 2. Assess the quality of surface waters draining the property.

SMCRA sites were located based on the records review. Pre-SMCRA (i.e., AML) sites were located based on the records review, review of United States Geological Survey mapping, interviews with regulatory officials and other people familiar with the property, by chance

# EVALUATION OF MINE DRAINAGE Page 2

encounter during the field reconnaissance, and by "chasing" low pH and/or high specific conductivity field readings and/or stream discoloration up a stream until a mine drainage source was identified.

Streams and mine drainage sources were assessed via intensive field sampling including field sampling of most "unnamed tributaries" with follow-up water quality sampling/analyses of certain streams and mine drainage sources via a laboratory.

Field sampling primarily consisted of field readings of pH, specific conductivity, temperature, and visual estimates of flow. Laboratory analysis primarily consisted of pH, acidity, alkalinity, total iron, total aluminum, total manganese, total dissolved solid, total suspended solids, and sulfates.

A total of 29 field readings were taken with a follow-up 24 samples being collected for laboratory analyses. The water quality sampling confirmed AML AMD from several deep mine sites. However, the water quality sampling did not indicate that the AMD was causing violations of receiving stream water quality standards.

The results of the mine drainage evaluation were summarized in a report, along with other findings of the ESA.

# **FAIRMONT EAST MINE DRAINAGE** West Virginia Department of Environmental Protection, Office of Abandoned Mine Lands

## Fairmont, West Virginia

Potesta & Associates, Inc. (POTESTA) was retained by the West Virginia Department of Environmental Protection's Office of Abandoned Mine Lands (WVDEP) to provide engineering services regarding the conveyance of mine seepage around residential areas and into the City of Fairmont's storm sewer system. The project area is located along Palatine Avenue and Mason Street. Abandoned underground mine works caused flooding problems along these streets.

POTESTA performed the following tasks to complete this project:

- Mine map review
- · Survey to develop mapping
- Subsurface exploration
- Design of mine drainage collection system and storm sewer system to convey runoff to the City of Fairmont's storm sewer system
- Design of collection system consisting of 15-inch corrugated plastic pipe to City of Fairmont's standards, including pavement overlay to impacted streets.





# FEASIBILITY STUDY AND PREPARATION OF FUNDING APPLICATION FOR WATER SYSTEM EXPANSION City of Philippi

## Philippi, West Virginia

Potesta & Associates, Inc. (POTESTA) was retained by the City of Philippi to perform a feasibility study and subsequent funding application for a project involving upgrades to their existing potable water distribution system.

The project included the following:

- 402,000 gallon storage tank
- 16,000 gallon storage tank
- 600 gpm booster statio
- 300 gpm booster station
- 1,800 feet of 8" pipe
- 2,000 feet of 6" pipe
- Pressure reducing station

POTESTA prepared a preliminary engineering report and compiled the information necessary for a funding application with the United States Department of Agriculture - Rural Utilities Service (USDA-RUS). Additional services will included final design of the project components, preparation of construction drawings and technical specifications, permit applications, and nearly full-time construction monitoring.




# **GENERAL CONSULTING SERVICES** Kanawha Eagle, LLC

## Winifrede, West Virginia

Kanawha Eagle, LLC operates a deep mine complex in eastern Kanawha County. Potesta & Associates, Inc. (POTESTA) has provided a wide variety of engineering services to assist in their day-to-day and long-term operations. Among the many services that have been provided are:

- ▶ Surveying.
- Design of new decant system including WVDEP and MSHA approvals.



- ▶ Redesign of Stages 6 and 7 of the slurry impoundment.
- Assistance with slurry injection permit.
- Compaction tests on the coarse coal refuse placement in both the slurry impoundment and the side hill embankment.
- Foundation recommendations for a new conveyor belt line and coal storage silos.
- Weekly inspections of the impoundment and preparation of quarterly reports.
- Performance of an environmental/reclamation liability assessment, including evaluation of abandoned mine lands (pre-1977 mining) on the property.
- Construction monitoring during rehabilitation of emergency spillway.
- Assistance with a permit modification including drainage calculations.
- Preparation and annual update of Emergency Response Plan.
- Modification of underdrain system.
- Ownership and control change for a river loadout.


#### POTESTA & ASSOCIATES, INC.

Charleston, WV • Morgantown, WV • Winchester, VA (304) 342-1400/<u>www.potesta.com</u>

# **GEORGE'S CREEK (LUCAS) LANDSLIDE MAINTENANCE** West Virginia Department of Environmental Protection-Office of Abandoned Mine Lands

# Kanawha County, West Virginia

POTESTA was retained by the West Virginia Department of Environmental Protection - Office of Abandoned Mine Lands (WVDEP) to evaluate and perform geotechnical engineering services for a landslide related to historic mining activity which was threatening a nearby residential structure.



A portion of the existing hillside immediately adjacent to the rear of the residential structure was excavated prior to construction of the structure to a near vertical slope exposing weathered shale and a coal seam near the slope's base. The exposed coal seam was determined to be the No. 2 Gas seam which was reportedly mined in the 1950s. Some drainage was noted flowing from the coal seam and the resulting water was conveyed through a nearby culvert to Georges Creek. Attempts were made by WVDEP to excavate loose rock and soil from the hillside in an effort to improve stability of the slope. Following this initial work the slope continued to slough with periodic small slides and slope

movement believed to be caused by continued subsidence of the underground mine works.


POTESTA performed a subsurface exploration to assist in evaluating the landslide condition, including the type and condition of the rock located in the slope as well as the attitude, thickness and condition of the underlying coal seam. POTESTA survey crews also completed a topographic survey of the affected area including the surrounding residential structure, drains and wooded hillside. The remedial measures to correct the landslide area included the design of a 25-foot high steel soldier beam and concrete lagging retaining wall with sloped, compacted backfill constructed from on-site materials. The retaining wall design required the application of a rock anchor tie-back system due to mine voids existing at the base of the hillside slope that were encountered during the subsurface exploration

As part of the project, POTESTA assisted the WVDEP with contract administration and performed construction observation services during the construction phase.

# **GEORGES CREEK PORTALS** West Virginia Department of Environmental Protection, Office of Abandoned Mine Lands

# Georges Creek, Kanawha County, West Virginia

Potesta & Associates, Inc. (POTESTA) was retained by the West Virginia Department of Environmental Protection's Office of Abandoned Mine Lands to design mine seals for abandoned mine openings along Georges Creek and U. S. Route 60.



Design included a total of 28 mine seals. The following types of seals were utilized:

- Urethane foam with applied mortar
- Typical West Virginia wet seals
- Wet seals with bat gates
- Dry seals

In addition to mine seals, the design included piping to convey mine drainage to receiving streams. The conveyance piping layout required two West Virginia Division of Highways road crossing permits. An underdrain was utilized to convey subsurface drainage.

# JESSOP HIGHWALL #10 West Virginia Department of Environmental Protection, Office of Abandoned Mine Lands

## Tunnelton, West Virginia

Potesta & Associates, Inc. (POTESTA) was retained by the West Virginia Department of Environmental Protection (WVDEP) to prepare design plans and specifications to reclaim three abandoned mine land (AML) sites located near Tunnelton, West Virginia. Work to reclaim the three sites included sealing of abandoned mine portals, regrading of highwalls and collection of drainage from some of the abandoned mine portals and seeps. POTESTA utilized aerial mapping and ground survey to create topographic mapping of the sites.



### Site 1

- Regraded approximately 1,150 feet of highwall averaging approximately 25 feet in height.
- Monitored test borings at the proposed mine portal sites to determine the location and the depth of mine voids, and the amount of water in the voids.
- Designed the closure of seven abandoned mine portals using a wet seal or bat gate mine seal.
- Designed drainage channels to collect water from the mine portals to discharge into a nearby stream.
- Designed a mine portal collection system that included 18 HDPE manholes.
- Incorporated a previously designed acid mine drainage collection and treatment system into our design.

#### Site 2

- Regraded approximately 7,500 feet of highwall averaging approximately 20 feet in height.
- Monitored test borings at the proposed mine portal sites to determine the location and depth of mine voids, and the amount of water in the voids.
- Designed the closure of three abandoned mine portals using a wet seal or modified mine seal.
- Designed drainage channels to collect water from the mine portals to discharge into a nearby stream.



#### Site 3

 Designed an underdrain system behind a residence and garage to prevent damage to the structures from a seep discharging acid mine drainage.

POTESTA prepared drawings, technical specifications, contractor's bid forms, engineer's construction cost estimate, and calculations brief for the project. POTESTA also attended the pre-bid and pre-construction conferences to assist WVDEP with the project.

# LANDO (EDWARDS) DRAINAGE West Virginia Department of Environmental Protection, Office of Abandoned Mine Lands

## Lando, West Virginia

Potesta & Associates, Inc. (POTESTA) was retained by the West Virginia Department of Environmental Protection's Office of Abandoned Mine Lands (WVDEP) for a project that included the regrading of mine spoil that had been formerly disposed of in this area, as well as installation of mine portal seals and drainage improvements. The project consisted of three sites:

- A refuse pile graded to flattened slopes and topped with a soil cover;
- Channeling and diverting into nearby streams some drainage affecting nearby residences; and,
- Rehabilitating two existing mine seals and installing one new mine seal.





POTESTA's work on the project included surveying and development of mapping, as well as development of the repair, drainage and reclamation plans.

POTESTA prepared drawings, technical specifications, contractor's bid form, engineer's construction cost estimate, and calculations brief for the project. POTESTA also attended the pre-bid and pre-construction conferences to assist WVDEP with the project.

#### POTESTA & ASSOCIATES, INC.

Charleston, WV • Morgantown, WV • Winchester, VA (304) 342-1400/www.potesta.com

# LANDSLIDE STABILIZATION PROJECT Columbia Gas Transmission

## Blue Creek, West Virginia

Columbia Gas Transmission (Columbia) operates and maintaines a natural gas storage field north of Charleston, West Virginia at Blue Creek. Potesta & Associates, Inc. (POTESTA) was contacted during the fall of 2004 to provide professional geotechnical services related to the preparation of a stabilization plan for a localized soil slope failure approximately one acre in size. The affected area was associated with a valve set and feeder line servicing a storage field well which was unhooked taking the well out of service.

POTESTA worked with Columbia over the winter of 2004-05 to design a regrading plan for the slide mass which included perimeter ditches and drainage control as well as the construction of an underdrain and toe-key for the slide. A high pressure gas main located immediately above the top of the slide had to remain in service. During the work the slide mass continued to move up the hill threatening the integrity of the active high pressure gas main. POTESTA worked with Columbia and the contractor during the regrading to provide an emergency plan to stabilize the gas main which included the excavation of sandstone riprap from an area immediately





adjacent to the site which was utilized as buttressing material stabilizing the gas main and the slide area.

The project, which was finalized during the late winter months, resulted in many field changes which were coordinated with both the owner and the contractor to insure the integrity of the gas main resulting in the continued service of natural gas produced from the field during peak demand months.

### LYNN BROOK (BOYD) DRAINAGE AML RECLAMATION PROJECT J&B Excavating, Inc.

### Kanawha County, West Virginia

Potesta & Associates, Inc. (POTESTA) was retained by J&B Excavating, Inc. to provide construction layout for the Lynn Brook (Boyd) Drainage AML Project in Kanawha County, West Virginia. J&B Excavating, Inc. was contracted by the West Virginia Division of Environmental Protection (WVDEP) Office of Abandoned Mine Lands and Reclamation (AML) to perform reclamation on an AML landslide.

Proposed reclamation included mobilization and demobilization, construction layout, clearing and grubbing, unclassified excavation, permanent erosion control matting, channels, mine seals, subsurface drain, manhole, culvert headwall, sediment control, and revegetation. Total proposed excavation was approximately 5,540 cubic yards. Construction documents for the project were prepared by another consultant.

POTESTA's tasks for the project include:

- 1. Construction layout of lines/grades for earthwork, including survey of "pre-construction" and "post-construction" cross sections.
- 2. Computation of (or assistance with) certain as-built quantities, including earthwork, channels, and revegetation.
- 3. Submittal of "post-construction" cross section drawings depicting existing and final grades.

### MAHAN TIPPLE AND REFUSE AML MAINTENANCE PROJECT Thaxton Construction Company

### Fayette County, West Virginia

Potesta & Associates, Inc. (POTESTA) was retained by Thaxton Construction Company to provide construction layout for the Mahan Tipple and Refuse Maintenance AML Project in Fayette County, West Virginia. Thaxton Construction Company had been contracted by the West Virginia Division of Environmental Protection (WVDEP) Office of Abandoned Mine Lands and Reclamation (AML) to perform maintenance on an AML refuse pile, originally reclaimed in the late 1980's, that had a significant failure near the toe of the refuse pile.

Proposed maintenance included excavation of material near the toe, installation of a rock buttress at the toe (approximately 1,000 cubic yards), installation of two grouted riprap channels totaling approximately 300 feet, and regrading and revegetation. Total proposed excavation was approximately 10,000 cubic yards. Construction documents for the project were prepared by another consultant.

POTESTA's tasks for the project included:

- 1. Construction layout of lines/grades for earthwork, including survey of "pre-construction" and "post-construction" cross sections.
- 2. Construction layout of proposed channels.
- 3. Computation of (or assistance with) certain as-built quantities, including earthwork, channels, and revegetation.
- 4. Submittal of "post-construction" cross section drawings depicting existing and final grades.

#### POTESTA & ASSOCIATES, INC.

Charleston, WV • Morgantown, WV • Winchester, VA (304) 342-1400/<u>www.potesta.com</u>

# MAY PORTAL HOME LANDSLIDE MAINTENANCE Virginia Department of Mines, Minerals and Energy Abandoned Mine Land Unit

### Buchanan County, Virginia

POTESTA was retained by the Virginia Department of Mines, Minerals and Energy – Abandoned Mine Lands (VAAML) to reestablish and stabilize a previously reclaimed deep mine portal site in Buchanan County, Virginia. The previous project included stabilization of a localized slide area, backfill and reclamation of the existing highwall; and construction of wet seals in the existing portals.

A slide area had developed above and within the limits of the highwall backfill material previously placed at the portal site. There were also reports that the riprap material used as the toe buttress provided habitat for snakes which were often seen at or near the existing residence. During heavy rainfall events, an existing ditch located near the toe of a previously reclaimed slope reached capacity and overflowed across the lawn areas of the adjacent residence. Riprap was also displaced in the primary riprap-lined drainage conveyance channel. There was also no defined ditch to convey mine discharge water from the wet mine seal area.





POTESTA prepared a regrading plan and design to re-stabilize the failed section of slide, including installing a new grouted riprap buttress; designing drainage at the toe of the buttress and around the existing residence; and restoring other problem drainage structures and areas that were installed as part of the original reclamation project. This work required the construction of a fence to protect the existing well house and adjacent occupied residence located on the site.

As part of the project, POTESTA assisted the VAAML with the contract bidding and evaluation of bids.

# MINE DRAINAGE TREATMENT SYSTEM Elk Run Coal Company

### Boone County, West Virginia

Potesta & Associates, Inc. (POTESTA) was retained by a large coal company to design a collection and treatment system for mine seeps from a previously reclaimed surface mine site. The mine seepage had levels of iron and manganese above allowable discharge levels, and the downstream area below the valley fill was limited in space available for treatment. POTESTA assisted the company in locating the problem seepage and designing a proposed treatment system. POTESTA's scope of work included:

- Field walkovers.
- Record and data reviews.
- Topographic surveying of the area proposed for the treatment system and location of the seeps.
- Measurement of seep flow rates.
- Detailed hydrologic and hydraulic modeling of the contributing watershed and anticipated base flow of mine seepage. Based on the initial calculations and space available on interconnected system of seven ponds was proposed. Interconnected pond hydraulic modeling was performed to determine the appropriate spillway sizes and estimated 100-year, 24-hour storm elevation.
- Excavation/grading plans for the seven pond systems including pond storage volumes and excavation quantities.
- Calculation of required liming rates to reduce iron and manganese to acceptable concentrations.
- Design of the pumping and piping network to collect the problem seepage and direct it to the proposed pond treatment system.

# MINE WATER TREATABILITY STUDY Eastern Associated Coal Corp.

### Guyses Run of Tygart Valley River, Marion County, West Virginia

A major coal company was having difficulty meeting permit limits from an AMD treatment facility which discharged into a tributary of the Tygart Valley River. Several vendors had visited the site and attempted to meet the permit limits with an assortment of chemical treatment options. Potesta & Associates, Inc. (POTESTA) determined that the wastewater was supersaturated with carbon dioxide and that when the pH of the wastewater was adjusted the carbonate radical became insoluble and formed a precipitate on the bed of the stream. POTESTA did stream sampling (water chemistry and benthic macroinvertebrates), upstream and downstream of the discharge, to determine the extent of the impact on the discharge on the receiving stream. Substrate sampling plates were also placed in the stream to determine the rate of deposition on the streambed.

The field work and reporting were completed in 1998. POTESTA billed approximately \$10,000 to the client for this work. The overall project costs are unknown but the company spent approximately \$3,500,000 to construct the treatment facility.

# **MOUNTAIN RUN REFUSE AND PORTALS** West Virginia Department of Environmental Protection, Office of Abandoned Mine Lands

### Masontown, West Virginia

Potesta & Associates, Inc. (POTESTA) was retained by the West Virginia Department of Environmental Protection's Office of Abandoned Mine Lands (WVDEP) to evaluate the Mountain Run Refuse and Portals project. This project consisted of 15 collapsed mine portals, five refuse piles covering three acres, and the demolition/removal of miscellaneous areas of mining debris, garbage, abandoned mine structures, and rail timbers. Our services included:

- Drilling of the refuse piles, mine portals and potential soil borrow areas
- Field survey to develop site mapping
- Regrading of the refuse piles to stabilize the slopes
- Design of drainage control channels including a limestone channel to reduce acid mine drainage
- Design of five wet mine seals and 11 dry mine seals, with the wet seals including a modified outlet pipe to maintain the current discharge from the portal which is used as a portion of a local resident's water supply.



POTESTA prepared drawings, technical specifications, contractor's bid forms, engineer's construction cost estimate, and calculations brief for the project. POTESTA also attended the pre-bid and pre-construction conferences to assist WVDEP with the project.



# NEW WEST HOLLOW IMPOUNDMENT Kanawha Eagle Limited Liability Company

### Winifrede, West Virginia

Potesta & Associates, Inc. (POTESTA) has provided a number of different services to Kanawha Eagle Limited Liability Company over the past three years. Kanawha Eagle operates a slurry impoundment and a coarse refuse side hill embankment with slurry cells. The following is a list of services provided:

- Development of new and/or revised staging plans for refuse disposal.
- Preparation of permit modifications that are required as a result of changes in the refuse disposal plans.
- Seven-day inspections at both refuse disposal facilities; required by MSHA.
- Annual certifications required by MSHA (for both facilities).
- Quarterly inspections and reports required by WVDEP (also for both facilities).
- Nuclear density testing of the coarse refuse used to construct the embankments.
- Decant pipeline design.
- Underdrain design.
- Construction monitoring.
- Surveying.
- Development and annual updating of the Monitoring and Emergency Warning Plan and Procedures.

POTESTA has also provided Kanawha Eagle with geotechnical services including exploratory drilling and foundation recommendations for a new refuse belt and two concrete silos.

POTESTA is currently preparing an Underground Injection Control permit (required by WVDEP, Office of Water Resources) for Kanawha Eagle so that they can dispose of slurry in an underground mine.



# **PUCKETT/ELY CREEK ACID MINE DRAINAGE REMEDIATION PROJECT I** Commonwealth of Virginia, Department of Mines, Minerals and Energy

Puckett Creek and Ely Creek Watersheds near St. Charles, Virginia

Potesta & Associates, Inc. (POTESTA) was selected by the Commonwealth of Virginia's Department of Mines, Minerals and Energy to develop an engineering report, construction plans and specifications, and a material schedule for Puckett/Ely Creek Acid Mine Drainage Remediation Project I. The project responsibilities are more specifically described as follows:

- Development of engineering reports and construction plans and specifications to remediate acid mine drainage (AMD) at three sites using AMD passive treatment systems.
- Final designs to meet Natural Resource Conservation Service (NRCS) practice standards and requirements from other agencies involved with this project, including Virginia Department of Transportation, U. S. Army Corps of Engineers, Virginia Department of Environmental Quality, Virginia Marine Resources Commission, Virginia Department of Game and Inland Fisheries, the U. S. Fish and Wildlife Service and the Daniel Boone Soil and Water Conservation District.
- Placement of spoil and sediments on previously disturbed areas identified by the Agency.
- Inclusion of stream habitat structures in plans and specifications where feasible.
- Provision of plans and specifications that include, but are not limited to, plan views, cross sections, maps, photographs, and drawings.



# **RACHEL REFUSE AND STRUCTURES** West Virginia Department of Environmental Protection, Office of Abandoned Mine Lands

### Williamson, West Virginia

Potesta and Associates, Inc. (POTESTA) was retained by the West Virginia Department of Environmental Protection's Office of Abandoned Mine Lands (WVDEP) to evaluate three sites to upgrade access roads, regrade/cover all refuse material with at least twelve inches of topsoil, and to dismantle and remove all buildings, equipment and debris from the site. The project also included construction of drainage control structures to carry water safely off-site and revegetation of all areas disturbed by the construction.



Site 1 was regraded and all refuse was covered with one foot of soil. An access road for a gas well was regraded across this site.

Site 2 was a refuse pile located behind a residence. This area was regraded to lower the pile



by ten feet and flatten the slopes on the sides. A drainage ditch was placed between the refuse pile and the house.

Site 3 was an existing impoundment. The site was regraded to remove the dam and place a grouted riprap drainage system at an existing drainage structure. All buildings and debris were removed from this site.

POTESTA prepared drawings, technical specifications, contractor's bid forms, engineer's construction cost estimate, and calculations brief for the project. POTESTA also attended the pre-bid and pre-construction conferences to assist WVDEP with the project.

# **RED JACKET REFUSE PILE CONSTRUCTION LAYOUT-AML RECLAMATION PROJECT** Thaxton Construction Company

Mingo County, West Virginia

Potesta & Associates, Inc. (POTESTA) was retained by Thaxton Construction Company to provide construction layout for the Red Jacket Refuse Pile AML Project in Mingo County, West Virginia. Thaxton Construction Company was contracted by the West Virginia Division of Environmental Protection (WVDEP) Office of Abandoned Mine Lands and Reclamation (AML) to perform reclamation on an AML refuse pile.

Proposed reclamation included regrading a 500-foot long coal refuse pile and revegetation. Construction documents were prepared by others.

POTESTA's tasks for the project include:

- 1. Survey of "pre-construction" and "post-construction" cross sections.
- 2. Computation of (or assistance with) certain as-built quantities, including earthwork and revegetation.
- 3. Submittal of "post-construction" cross section drawings depicting existing and final grades.

# SUNDIAL (HATFIELD) REFUSE PILES West Virginia Department of Environmental Protection-Office of Abandoned Mine Lands

### Raleigh County, West Virginia

Potesta & Associates, Inc. (POTESTA) was retained by the West Virginia Department of Environmental Protection's Office of Abandoned Mine Lands (WVDEP) to prepare a reclamation design for the Sundial Refuse Piles in Raleigh County, West Virginia. The site was a former mining complex and included four distinct refuse piles that lacked vegetation and were eroding, open mine portals, and abandoned structures such as hoist houses.

As part of this project, the following were completed:

- Ground survey
- Geotechnical exploration
- Preparation of construction drawings, technical specifications, bid form, and engineer's estimate of probable construction costs.

The reclamation design anticipated approximately 372,000 cubic yards of earthwork, 15,000 feet of drainage channel, 3,000 feet of underdrains, 26 mine seals, and demolition and removal of numerous structures, including historic mine cars.

The project was bid at a construction price of approximately \$3,700,000.

As part of the project, POTESTA assisted the WVDEP with contract administration and performed construction observation services during the construction phase of the project.





# **TAYLORVILLE (CANTRELL) DRAINAGE** West Virginia Department of Environmental Protection, Office of Abandoned Mine Lands

### Mingo County, West Virginia



Potesta & Associates, Inc. (POTESTA) was retained by the West Virginia Department of Environmental Protection's Office of Abandoned Mine Lands (WVDEP) to evaluate and develop a reclamation design for mine drainage impacting a community in Taylorville, Mingo County, West Virginia. POTESTA completed field reconnaissance and surveying to develop topographic mapping, and prepared construction bid documents for the reclamation design.



The Taylorville project included three different sites. The first site included mine drainage along the hillside behind a mobile home. The second site included mine drainage impacting a driveway and parking area. The third site included mine drainage above a house.

POTESTA designed underdrains to collect and convey drainage from the first two sites to the West Virginia Division of Highways (DOH) right of way. Approximately 1,100 feet of new corrugated plastic pipe with DOH Type G drop inlets were designed to convey mine drainage to Pigeon Creek, while also

handling storm water from the DOH roadway. A standard wet mine seal was designed with riprap channels to handle the mine drainage at the third site.

POTESTA prepared drawings, technical specifications, contractor's bid forms, engineer's construction cost estimate, and calculations brief for the project. POTESTA also attended the pre-bid and pre-construction conferences to assist WVDEP with the project.

# **TAYLORVILLE (RAY) LANDSLIDE EMERGENCY** West Virginia Department of Environmental Protection, Office of Abandoned Mine Lands

### Mingo County, West Virginia

Potesta & Associates, Inc. (POTESTA) was retained by the West Virginia Department of Environmental Protection, Office of Abandoned Mine Lands (WVDEP) to develop a stabilization plan for a landslide project at Taylorville, Mingo County, West Virginia. Following a period of heavy precipitation, a landslide occurred on a steep hillside behind a mobile home. The landslide pushed the mobile home off its foundation and destroyed a oneroom extension along the rear of the mobile home.



POTESTA surveyed the landslide area to develop

topographic mapping, prepared a stabilization plan to remove the landslide soils and backfill the area with a rock buttress. The stabilization plan also included an underdrain at the base of the rock buttress to convey drainage to the Taylorville (Cantrell) project drainage system. The plan called for 2,000 cubic yards of unclassified excavation, 1,750 cubic yards of shot rock backfill (buttress construction), 200 cubic yards of soil cover, and 400 feet of underdrain.

POTESTA prepared drawings, technical specifications, contractor's bid form, engineer's construction cost estimate, and calculations brief for the project. POTESTA also attended the pre-bid and pre-construction conferences to assist WVDEP with the project.

### **TUPPERS CREEK-(LAYNE) LANDSLIDE AML RECLAMATION PROJECT** Thaxton Construction Company

Kanawha County, West Virginia

Potesta & Associates, Inc. (POTESTA) was retained by Thaxton Construction Company to provide construction layout for the Tuppers Creek (Layne) Landslide AML Project in Kanawha County, West Virginia. Thaxton Construction Company was contracted by the West Virginia Division of Environmental Protection (WVDEP) Office of Abandoned Mine Lands and Reclamation (AML) to perform reclamation on an AML landslide.

Proposed reclamation included mobilization and demobilization, construction layout, quality control, site preparation, access road resurfacing, unclassified excavation, erosion control matting, gravity line, manholes, wet mine seals, underdrain, energy dissipater, erosion and sediment control, and revegetation. Total proposed excavation was approximately 2,600 cubic yards. Construction documents for the project were prepared by another consultant.


POTESTA's proposed tasks for the project include:

- 1. Construction layout of lines/grades for earthwork, including survey of "pre-construction" and "post-construction" cross sections.
- 2. Computation of (or assistance with) certain as-built quantities, including earthwork and revegetation.
- 3. Submittal of "post-construction" cross section drawings depicting existing and final grades.

## WILLIAMSON (HATFIELD) NURSING HOME LANDSLIDE MAINTENANCE West Virginia Department of Environmental Protection-Office of Abandoned Mine Lands

### Williamson, West Virginia

POTESTA was retained by the West Virginia Department of Environmental Protection - Office of Abandoned Mine Lands (WVDEP) to evaluate and perform geotechnical engineering services for a landslide below the parking lot of the Mingo Manor Nursing Home and above the Hatfield residence. The project area was the site of a former WVDEP reclamation project 15 years earlier. The previous project included regrading of the mine spoil that had been formerly disposed of in this area as well



as drainage improvements.

A landslide occurred in the hillside in December 2003, threatening damage to the residence at the base of the hillside, as well as causing damage to the nursing home parking lot at the top of the hillside and potentially threatening damage to structures at the nursing home facility.

POTESTA performed a subsurface exploration to assist in evaluating the landslide condition. The remedial measures to correct the landslide area included the design of a 456foot steel soldier beam and concrete lagging retaining wall. The retaining wall included a rock anchor tie-back system to minimize the potential for additional settlement of the nursing home parking lot area and potential future damage to the structures within the nursing home facility.

As part of the project, POTESTA assisted the WVDEP with contract administration and performed construction observation services during the construction phase of the project.